# *Cumulative Effects Analysis of Wildlife Habitat and Threatened and Endangered Wildlife Species*

Keetac Expansion Project

Prepared for U. S. Steel

February 2009



# Cumulative Effects Analysis of Wildlife Habitat and Threatened and Endangered Wildlife Species

# **Keetac Expansion Project**

# February 2009

### **Table of Contents**

| 1.0 Exec  | cutive Summary                                   | 1 |  |  |  |
|-----------|--|---|--|--|--|
| 2.0 Intro | duction and Background                           | 3 |  |  |  |
| 2.1       | Definition and Purpose                           |   |  |  |  |
| 2.2       | Ecological Conditions in the Iron Range          |   |  |  |  |
| 2.3       | Ecological Conditions at the Keetac Project Site |   |  |  |  |
| 2.4       | Previous Cumulative Effects Studies              |   |  |  |  |
| 2.5       | Study Areas                                      |   |  |  |  |
| 2.6       | Study Scope                                      |   |  |  |  |
|           | 2.6.1 Target Wildlife                            |   |  |  |  |
|           | 2.6.1.1 Species of Greatest Conservation Need    |   |  |  |  |
|           | 2.6.1.2 Umbrella Species                         | 9 |  |  |  |
|           | 2.6.2 Threatened and Endangered Species          |   |  |  |  |
|           | 2.6.2.1 Federally-Listed Species                 |   |  |  |  |
|           | 2.6.2.2 State-Listed Species                     |   |  |  |  |
| 3.0 Meth  | nods   |   |  |  |  |
| 3.1       | Study Areas and General Approach                 |   |  |  |  |
| 3.2       | Baseline Ecological Impacts                      |   |  |  |  |
| 3.3       | Current Ecological Impacts                       |   |  |  |  |
| 3.4       | Foreseeable Future Ecological Impacts            |   |  |  |  |
| 3.5       | Wildlife Corridor and Habitat Analyses           |   |  |  |  |
| 3.6       | Target Wildlife                                  |   |  |  |  |
|           | 3.6.1 Species of Greatest Conservation Need      |   |  |  |  |
|           | 3.6.2 Habitat Specialist Species                 |   |  |  |  |
|           | 3.6.3 Umbrella Species                           |   |  |  |  |
| 3.7       | 7 Threatened and Endangered Species              |   |  |  |  |
| 4.0 Resu  | Its and Discussion                               |   |  |  |  |
| 4.1       | Wildlife Habitat                                 |   |  |  |  |
|           | 4.1.1 Study Area                                 |   |  |  |  |

|           |                                   | 4.1.1.1              | Predevelopment Conditions versus Current Conditions |    |
|-----------|-----------------------------------|----------------------|---|----|
|           |                                   | 4.1.1.2              | Current Mining Impacts on Habitat                   |    |
|           | 4.1.2                             | Keetac l             | Expansion Project                                   |    |
| 4.2       | Potenti                           | ntial Future Impacts |   |    |
| 4.3       | Wildlif                           | Vildlife Corridors   |   |    |
| 4.4       | Target Wildlife                   |                      |   |    |
|           | 4.4.1                             | Umbrell              | a Species   |    |
|           |                                   | 4.4.1.1              | Black bear (Ursus americanus)                       |    |
|           |                                   | 4.4.1.2              | Moose (Alces alces)                                 |    |
|           |                                   | 4.4.1.3              | White-tailed deer (Odocoileus virginianus)          |    |
|           | 4.4.2                             | Habitat              | Specialist Species                                  |    |
| 4.5       | Threatened and Endangered Species |                      |   |    |
|           | 4.5.1                             | Federall             | y Listed Species                                    |    |
|           |                                   | 4.5.1.1              | Gray Wolf   |    |
|           |                                   | 4.5.1.2              | Canada Lynx   |    |
|           |                                   | 4.5.1.3              | Bald Eagle  |    |
|           | 4.5.2                             | State Li             | sted Species  |    |
|           |                                   | 4.5.2.1              | Eastern Spotted Skunk (Spilogale putorius)          |    |
|           |                                   | 4.5.2.2              | Laurentian Tiger Beetle (Cicindela denikei)         |    |
|           |                                   | 4.5.2.3              | Peregrine Falcon (Falco peregrinus)                 |    |
|           |                                   | 4.5.2.4              | Trumpeter Swan (Cygnus buccinator)                  |    |
|           |                                   | 4.5.2.5              | Wilson's Phalarope (Phalaropus tricolor)            |    |
|           |                                   | 4.5.2.6              | Wood Turtle (Glyptemys insculpta)                   |    |
|           |                                   |                      | Blanding's Turtle (Emydoidea blandingii)            |    |
| 5.0 Summ  | nary                              |                      |   |    |
| 6.0 Refer | ences                             |                      |   | 53 |

# List of Tables

| Table 1. | Summary Crosswalk: Presettlement to Current Vegetation Cover Crosswalk with<br>CWCS Level 2 Types for Wildlife Utilization     |
|----------|--|
| Table 2. | List of Target Wildlife Species in Study Area  |
| Table 3. | Target Wildlife By Presettlement Land Cover Type   |
| Table 4. | Type and Number of CWCS Habitats Utilized by SGCN Species  |
| Table 5. | Summary Presettlement and Current Vegetation Cover Crosswalk and Acreage Change  |
| Table 6. | Summary Presettlement - Current Vegetation Cover Crosswalk and Acreage Change with CWCS Level 2 Types for Wildlife Utilization |

| Table 7.  | Summary Presettlement - Current Conditions Change in CWCS Level 2 Types                      |
|-----------|--|
| Table 8.  | Presettlement and Current Vegetation Cover on the Keetac Expansion Project                   |
| Table 9.  | Development Impacts on Presettlement Cover Types for Study Area and Keetac Expansion Project |
| Table 10. | Impacts of Future Projects on Current Cover Types  |

 Table 11
 Change in Preferred Habitat Types for SGCN Species

# List of Figures

| Figure 1  | Study Area                                       |
|-----------|--|
| Figure 2  | Keetac Project Site                              |
| Figure 3  | Current Mining Features                          |
| Figure 4  | Pre-Settlement Vegetation                        |
| Figure 5  | Impacts to Pre-Settlement Vegetation             |
| Figure 6  | Current Conditions                               |
| Figure 7  | Revegetation within Mining Features              |
| Figure 8  | Reasonably-Foreseeable Future Impacts            |
| Figure 9  | Land Use Impact Classification                   |
| Figure 10 | Existing Wildlife Corridors                      |
| Figure 11 | Ecological Subsections                           |
| Figure 12 | Gray Wolf Survey Data                            |
| Figure 13 | Canadian Lynx Survey Data                        |
| Figure 14 | Bald Eagle Survey Data                           |
| Figure 15 | Wildlife Corridors 1-3                           |
| Figure 16 | Wildlife Corridors 4-8                           |
| Figure 17 | Wildlife Corridors 9-10                          |
| Figure 18 | Wildlife Corridors 11-18                         |
| Figure 19 | Reasonably Foreseeable Future Wildlife Corridors |
|           |  |

State and federal environmental guidelines require that a Cumulative Effects Analysis (CEA) be conducted for major projects that, along with similar past, present or reasonably foreseeable future projects, may cumulatively result in impacts to sensitive natural resources. This CEA analyzes the contribution of the Keetac Expansion Project to cumulative impacts on wildlife habitat and movement, and on endangered and threatened wildlife species along the Iron Range in northern Minnesota. The specific Study Area extends approximately from Grand Rapids to Babbitt, within a 5-mile buffer extending from the approximate centerline of the Iron Range between those points.

Existing vegetative cover type databases from presettlement and recent conditions were analyzed and compared to generate distribution maps of wildlife habitat types in past and current conditions, and to estimate the approximate change in wildlife habitat between current and presettlement conditions. The data sets were cross-walked to match up analogous cover types. These were then cross-walked to the MnDNR *Comprehensive Wildlife Conservation Strategy* (CWCS) habitat types, which most closely reflect the varying habitats of Minnesota wildlife. Relative changes in CWCS habitat between past and current conditions were then checked against a list of target wildlife species to identify those species or categories of species that are most and least susceptible to alterations in habitat availability. Projected future impacts to wildlife habitat were estimated from a list of known mining and other large projects that have either been permitted, but not executed, or that are currently undergoing the permitting process. Finally, the current remaining corridors for wildlife movement across the Iron Range were identified, and the impact of future projects on the ability of wildlife to continue utilizing these corridors was evaluated.

Comparisons of past and present vegetative cover indicate notable losses since presettlement of upland forest, especially pine forests, as well as loss of lowland conifer and deciduous forest. This reflects the early logging history of the Iron Range. Some reduction in wetlands was also noted; however, there are several sources of potential errors in comparing the various databases, and much of the reduction in wetland area identified in the analysis is attributable to those sources of error. The Iron Range lies within a part of the State that retains 80+% of its presettlement wetlands, and the CEA for wetland impacts indicated only a 4% loss of presettlement wetlands.

Approximately 16% of the Study Area is now in some type of developed cover. Analysis of the cumulative impacts of future projects indicates that over three-quarters of those impacts will occur in

areas that are developed or in aspen/birch and upland shrub cover. Future habitat losses attributable to mining projects will largely avoid upland and lowland forested habitats. Future operations within the Keetac facility boundary do not contribute significantly to further loss of forested cover types. If current demographic trends and development patterns continue, cumulative impacts due to nonmining development will be greater than those attributable to mining.

The Keetac Expansion Project does not involve mining actions that would impact existing wildlife corridors, and therefore does not contribute to cumulative negative effects on wildlife corridors. Analysis of 18 identified existing wildlife corridors indicates that four will likely become impassable within the next 30 years as a result of other planned mining activities. An additional five corridors will retain some function but will be significantly degraded by future mining plans. Wide-ranging mammals such as wolves and lynx are not likely to be affected by these cumulative impacts, and the inherently greater mobility of birds will reduce the impact of corridor degradation on most bird species. Smaller mammal, amphibian, reptile and insect species live in, rather than pass through, corridors, or take much longer time to traverse a corridor. These species will be most affected by cumulative corridor impacts. Use of increasingly marginal-quality corridors will increase exposure of wildlife to mining human activities and development, and will likely result in higher incidence of wildlife mortality within those corridors.

With regard to listed species and species of greatest conservation need (SGCN species), the cumulative effects of mining and other industrial projects are not expected to negatively impact the regional wolf, lynx or bald eagle populations. Cumulative impacts on habitat and corridors will not negatively affect wolf food resources and dispersal behavior. The Keetac Expansion Project lies outside of the current boundaries of designated lynx critical habitat. It is not believed that either the Keetac Project, or other proposed industrial projects, will have negative cumulative effects on Canada lynx. No cumulative effects to the survival and persistence of State-listed or SGCN species are anticipated to result from the Keetac Expansion Project or other mining and industrial projects.

# 2.1 Definition and Purpose

Minnesota Rules on Environmental Review require that the Regional Governmental Unit (RGU) consider the "cumulative potential effects of related or anticipated future projects" when determining the need for an environmental impact statement (MN Rules 4410.1700, subpart 7(B)). For the Keetac Expansion Project, the MN Department of Natural Resources (MnDNR) is the RGU. The applicant, U. S. Steel, is to identify any past, present or reasonably foreseeable future projects that may interact with the project in such a way as to cause cumulative impacts, and to describe the nature of the cumulative impacts and summarize any other available information relevant to determining whether there is potential for significant environmental effects due to cumulative impacts.

As summarized in the federal Council on Environmental Quality (CEQ) guidelines on cumulative effects, general cumulative effects are analyzed by evaluating whether the affected resource, ecosystem, or human community has the capacity to accommodate additional effects. These include both direct and indirect effects on a given resource, ecosystem and human community and include actions by private and governmental bodies (40 CFR §1508.7). Cumulative effects may occur when similar impacts accumulate or when diverse impacts have a synergistic effect. Cumulative effects should be analyzed over the entire life of the potential project impact and not just the life of the project. Finally, cumulative effects analysis should focus on truly meaningful effects.

Ecosystems in Minnesota have been affected by both human and natural disturbances since before the State's establishment in 1858. Conversion of native prairie to agriculture is a well-known example of human disturbance, while fires and flooding are examples of natural disturbances. Many of the forested areas in the northern part of the state remain forested with native species and appear to have been less impacted by disturbance. However, both human activities (e.g., mining, urbanization and logging) and natural disturbances (e.g., fire, windstorms, and insect infestation) have altered the character of the original ecosystems in the Arrowhead Region of northeastern Minnesota.

# 2.2 Ecological Conditions in the Iron Range

Mining activity on the Mesabi Iron Range has contributed to general habitat loss and at the same time created a unique impact on the landscape in the Arrowhead Region. The locations and orientation of

mineralized deposits, and thus the mining activities, are in a relatively narrow (0.5-3.0 miles wide), linear (100 miles long) band of iron formation stretching approximately from Grand Rapids to Babbitt. Iron ore mining includes activities such as sheer-walled mine pits, stockpiles, haul roads and railroads, tailings basins, and associated structural development. The length and extent of 125 years of mining activity and associated infrastructure in its entirety not only results in losses of wildlife habitat over time, but could potentially culminate in a 100-mile long landscape barrier that severs wildlife travel corridors, which may have impacts on dispersal, migration, and/or seasonal movements.

Cumulative impacts affecting wildlife may include the loss or fragmentation of habitat over time and loss of wildlife travel corridors in the Iron Range. Wildlife populations move less frequently between tracts of suitable habitat when passage is blocked by mining operations, roads, towns and other types of development.

Each additional lost travel corridor through the Iron Range contributes to the cumulative advancement toward a threshold of diminished ecological function for wildlife movement. Once beyond that threshold, species' normal/historic movement and dispersal patterns could be irreversibly altered. Negative consequences for some species would be both short- and long-term, including effects on reproduction, food procurement, summer/winter range accessibility, annual migration, and natal dispersal, which in turn can lead to declines in overall population stability and persistence. Long-term consequences could include population isolation, increased genetic isolation, decreased metapopulation dynamics, inbreeding depression, speciation, and other yet unknown or unforeseen outcomes (McEuen 1993).

Cumulative effects were assessed in this study by evaluating and comparing reasonably foreseeable future impacts with the combined effects of this action with other past and present mining actions within a reasonable area of potential biological effect. These specific analyses evaluate potential cumulative effects using guidance from the CEQ handbook for considering cumulative effects under the National Environmental Policy Act (NEPA) (CEQ 1997). The affected resources that are related to cumulative effect issues are used to determine the appropriate geographic and temporal scope for each analysis. The geographic and temporal scope in turn is used to identify the specific past, present, and reasonably foreseeable future actions to be considered.

4

Lane et al. (2003) concluded that past management practices produced a landscape pattern that contains less habitat for species needing large habitat patches, and poorer quality habitat for species requiring older and more diverse forest vegetation. The MFRC (1999) summarized 1977-1998 MnDNR data and concluded that some wildlife (e.g., otter, fisher, marten) increased, and some were stable or within normal cyclical patterns (e.g., bobcat, ruffed grouse). More recent data show that white-tailed deer, which were in decline historically, have recently increased dramatically (MnDNR 2008), and that moose may have declined, although long term trends are not clear (MnDNR 2008).

### 2.3 Ecological Conditions at the Keetac Project Site

The Keetac Project site lies within the Nashwauk Uplands subsection of the North Superior Uplands section in the Laurentian Mixed Forest province, according to the *Field Guide to the Native Plant Communities of Minnesota* (MnDNR 2003). The Nashwauk Uplands subsection historically consisted of red and white pine, balsam fir, white spruce, and aspen-birch forest communities. Wetlands consisted of swamps and bogs (MnDNR 2006). Original elevations ranged between 1425 and 1635 feet, but mine pits and stockpiles have expanded that range to between 1300 and 1700 feet.

Construction and development of previous iron mines in the vicinity of the Keetac Project Site has converted much of the area to pits and stockpiles with limited value to wildlife. The pits have barren rock shores, sometimes steep or vertical rock walls, and little or no shallow areas or vegetated shorelines. They are not managed for fisheries. Mining features also include tailings basin, which is a mixture of open water and exposed tailing sediments. Waste rock stockpiles have begun to revegetate and provide some browse and cover for wildlife, but their value is greatly reduced compared to habitat that existed in the area prior to mining. Logging has virtually eliminated mature and older forests. Mining, in combination with roads, transmission lines, and railroads has fragmented wildlife habitat throughout the region. Although this project will involve the loss of some wildlife habitat, the fragmentation impact is lessened because site development will occur in previously disturbed sites, or will involve expansion of previous mine areas rather than creation of entirely new mine areas.

The Project Site contains a variety of vegetation communities, ranging from upland mixed hardwoodconifer forest, mesic hardwood forest, marshes and bare ground with little to no soil development. However, there are extensive areas that are still in active mining operations, are being reclaimed and/or are regenerating from prior disturbance. A total of seventeen vegetation community types were identified on the Project Site. The most prevalent types include:

**Upland Conifer-Deciduous Mixed** – These are primarily areas of young forest dominated by balsam poplar (*Populus balsamifera*), quaking aspen (*Populus tremuloides*) and paper birch (*Betula papyrifera*). Ground layer species are dominated by wild sarsaparilla (*Aralia nudicaulis*), bigleaf aster (*Aster macrophyluus*) and bluebead lily (*Clintonia borealis*). Principal shrubs are beaked hazel (*Corylus cornuta*), bush honeysuckle (*Diervilla lonicera*), and Mountain maple (*Acer spicatum*). In somewhat older forested areas, generally on higher spots, the dominant canopy species is jack pine (*Pinus banksiana*). Balsam fir (*Abies balsamifera*) seedlings are generally present, and in some areas black spruce (*Picea mariana*) also occurs.

**Marsh** – Most marshy areas at the Project Site are dominated by reed canary grass (*Phalaris arundinacea*), and/or a variety of sedges and grasses. Duckweeds (*Lemna* sp.) are frequently present near edges of open water. The south end of the tailings basin is primarily a palustrine emergent wetland, with areas of shrubby wetland. This area was not thoroughly mapped, since there are no anticipated Project impacts that would occur there. In addition, many of the marsh areas around the periphery of the tailings basin are mitigation wetlands of varying ages and levels of establishment. Further details and analyses about wetlands and other surface waters are provided in the Wetland Cumulative Effects Analysis report.

**Aspen/White Birch**– This refers to areas on the Project Site that have been previously disturbed and are in varying stages of regeneration, primarily with aspen and balsam poplar. Most of these areas are likely on a trajectory to mature into the fire dependent Upland Conifer-Deciduous Mixed. Currently they tend to be dense mosaics of aspen and balsam poplar saplings, at 25%-50% canopy cover, with sparse ground cover and thin patches of leaf litter and mosses.

**Grasslands** – These areas describe a vegetation community type found on the slopes of the tailings basin containment dike, as well as within other areas around the tailings basin. It is essentially a mixture of grass species such as brome (*Bromus* sp.), timothy (*Phleum pratense*), orchard grass (*Dactylis glomerata*) and bluegrass (*Poa* sp.) and leguminous herbs, especially sweet clover (*Melilotus officinale*), red and white clovers (*Trifolium pratense* and *T. repens*) and bird's foot trefoil (*Lotus corniculatus*). Reclamation mixes are intended to secure exposed soils and fix nitrogen into the soils. In the areas around the tailings basin, vegetation communities that have established range

from near-monocultures of yellow sweet clover to more-diverse communities dominated by smooth brome (*Bromus inermis*), timothy, and bluegrass.

The combination of upland and wetland habitats within the Keetac Project Site provide likely habitat for mammals such as white-tailed deer (*Odocoileus virginianus*), black bear (*Ursus americanus*), coyote (*Canis latrans*), gray wolf (*Canis lupus*), bobcat (*Lynx rufus*), beaver (*Castor canadensis*), pine marten (*Martes americana*), fisher (*Martes pennanti*), mink (*Mustela vison*), red squirrel (*Tamiasciurus hudsonicus*), red fox (*Vulpes vulpes*), bats, snowshoe hare (*Lepus americanus*), other small mammals, and possibly moose (*Alces alces*), and Canada lynx (*Lynx canadensis*). Birds include or may include bald eagles, cormorants, swans, osprey, and hawks. Wetlands may provide habitat for amphibians, great blue heron (*Ardea herodias*), common snipe (*Gallinago gallinago*), belted kingfisher (*Megaceryle alcyon*), and swamp sparrow (*Melospiza georgiana*). Forests and/or open areas may provide habitat for raptors, owls, woodpeckers, and numerous passerine bird species. Ruffed grouse (*Bonasa umbellus*) may also be present. On the west side of the reclaimed Keetac tailings basin, sharp-tailed grouse (*Tympanuchus phasianellus*) have established a stable population. On the east side of the tailings basin, a pair of bald eagles has constructed a nest.

# 2.4 Previous Cumulative Effects Studies

Emmons and Olivier Resources (EOR) completed an analysis of future impacts to remaining wildlife corridors in the Mesabi Iron Range in their 2006 "*Cumulative Effects Analysis on Wildlife Habitat and Travel Corridors in the Mesabi Iron Range and Arrowhead Regions of Minnesota.*" This analysis was conservative because it treated all historic mining features as lost habitat and absolute impediments to travel, and did not take into account the ameliorating effects of human revegetation efforts, natural succession, and the size and topography of mining impacts. Historic mining impacts may range from relatively small, gently-sloped spoil piles and natural ore mine pits less than 50 feet deep, to large, steep-sided taconite pits that may be up to several hundred feet deep. The EOR analysis therefore conservatively estimated the number and size of wildlife travel corridors. However, until now, it remained the only available report on travel corridors in the Iron Range. The EOR study estimated the loss of all vegetative cover types used as wildlife habitat in the Arrowhead Region to be 8,727 acres. In the EOR study, forestry accounted for 83.8% of habitat loss, mining contributed 10.5%, and non-mining development resulted in an additional 5.7% loss of habitat.

# 2.5 Study Areas

Defining the affected resource of interest for a cumulative effects analysis is important in determining the geographic and temporal boundaries of the analysis. This in turn helps identify the past, present and reasonably foreseeable future actions that will also be included in the analysis. For example, cumulative effects related to water quality would be limited to the watershed of interest and would not consider the effect of a nearby action in a different watershed.

The approach utilized for this evaluation of habitat loss and landscape barriers has been to choose an appropriate analysis area ("Study Area") and a baseline time and condition. Then, the cumulative disturbance (habitat loss) of past, present, and reasonably foreseeable future mining and associated infrastructure development on that baseline condition was assessed. In addition, the presence of landscape barriers to wildlife corridors caused by past, present, and proposed future actions on dispersal, migration, and/or seasonal movement on species of interest was assessed. These then may be compared with the impacts proposed by the current action ("Project Site"), and the contribution of the Keetac Project Site to the cumulative effect in the Study Area can be quantified and discussed.

# 2.6 Study Scope

In accordance with the Scoping Environmental Action Worksheet (SEAW), cumulative impacts to wildlife in general, and threatened and endangered species in particular were to be evaluated. The following sections provide an introduction and background to many of the species examined in this study.

### 2.6.1 Target Wildlife

Target wildlife includes species selected for further evaluation that may be effected by the current action and the cumulative effect of all actions within the Study Area. "Species of Greatest Conservation Need" and "Umbrella Species" were two main groups used to comprise the list of Target Wildlife.

### 2.6.1.1 Species of Greatest Conservation Need

To have a meaningful analysis of wildlife cumulative effects, this study largely focused on species with some form of conservation need. Assessment of existing wildlife resources was based on the Minnesota Comprehensive Wildlife Conservation Strategy (CWCS), an ecoregional-based wildlife management approach developed by MnDNR as part of *Tomorrow's Habitat for the Wild and Rare: An Action Plan for Minnesota's Wildlife* (MnDNR 2006). The CWCS identifies Species of Greatest

Conservation Need (SGCN) by ecoregional subsections (MnDNR 2003) based on a statewide approach. In this study, the list of target wildlife is limited to species that have the potential to occur within the Study Area.

#### 2.6.1.2 Umbrella Species

In addition to the list of species generated from CWCS, black bear, moose, and white-tailed deer were added to the list of target wildlife. These latter three species are considered "umbrella" species. Umbrella species have habitat needs that incorporate the needs of other wildlife species, and are at least as comprehensive as the rest of the community being assessed. If the minimum habitat needs of an umbrella species are met, then the needs of other wildlife species should also be met.

#### 2.6.1.2.1 Black bear (Ursus americanus)

Black bears are intelligent large mammals that are shy and secretive, yet also somewhat adaptable to the presence of humans. Black bears are found primarily in the forested regions of 39 states and 11 Canadian provinces, and also in the American southwest and Mexico. In Minnesota, their habitat consists of mixed forests comprised of hardwoods such as maple (*Acer* spp.) and birch (*Betula papyrifera*), and conifers such as balsam fir (*Abies balsamifera*) and spruce (*Picea* spp.). Black bears in Minnesota also utilize white cedar (*Thuja occidentalis*) swamps (Feldhamer et al. 2003). Principal food sources in the north woods of Minnesota include: fruits, especially raspberries and blueberries; grasses and forbs; insects and their larvae, especially bees; and the buds, leaves and fruits or nuts of trees. Less than 10% of black bears' diets is animal matter, and this is mainly carrion (MnDNR 1998a). Black bears hibernate through the winter months. Following emergence from their dens in the spring, bears movements are initially limited. However, in late summer and early fall, as bears are preparing for hibernation, they will travel great distances in order to find and consume food to increase fat stores (Feldhamer et al. 2003),

#### 2.6.1.2.2 Moose (Alces alces)

Moose are large herbivores associated with spruce, fir and pine (*Pinus* spp.) boreal forests in North America, and they forage in uplands as well as in lakes, ponds and wetlands. The moose found in northern Minnesota are at the southern edge of the species' range in North America. Moose accumulate large stores of fat during the short growing season in northern Minnesota, consuming aquatic plants, shrubs such as willow, and woody browse. Young moose stay with their mothers for 12-18 months, then typically spend a brief period of wandering before establishing a permanent home

range at 2-3 years. The typical home range of a moose in northern Minnesota has been estimated at 1.5 to 36 square miles (Feldhamer et al. 2003).

Moose utilization of wildlife corridors would occur during two types of movement – migration and dispersal. Migration occurs seasonally, with individual moose moving between summer and winter ranges. In northern Minnesota, migration distances of 8-21 miles have been observed in moose (Phillips et al 1973). While migration is a repeated pattern of movements between seasonal ranges, dispersal involves individual moose leaving a previously used area to settle another. Dispersal distances vary greatly, and some moose may not disperse at all (Feldhamer et al. 2003). The available wildlife corridors crossing the Iron Range may limit migratory or dispersal routes for moose. However, this limitation is not likely to decrease individual moose reproductive potential, increase mortality or constrain regional dispersal. This is because of the abundance of suitable habitat for moose on either side of the Iron Range, particularly to the northwest.

#### 2.6.1.2.3 White-tailed deer (Odocoileus virginianus)

The white-tailed deer is a large herbivore that is widely distributed in North America, occurring in 45 of the lower 48 states, as well as southern Canada and Mexico. Home ranges vary with sex and age, and also seasonally and across habitat types. In northern Minnesota, the home range is approximately 1 square mile for a female white-tailed deer, and about twice that for a male.,. Movement is greatest in mature males during the breeding season, and lowest among females around the time of giving birth to young. Deer are least active in the winter, and most active in the spring and fall (Feldhamer et al. 2003).

White-tailed deer undergo seasonal migrations in response to cold and snow, traveling up to 15 miles to congregate in sheltered areas of closed canopy coniferous forest. Mature white cedar forests are preferred, but spruce and balsam fir forests are also utilized. Once winter ends, deer spread out into their summer ranges.

#### 2.6.2 Threatened and Endangered Species

Minnesota's Endangered Species Rules (MN Rules 6212.1800 to 6212.2300) impose a variety of restrictions, a permit program, and several exemptions pertaining to species designated as Endangered or Threatened. The federal Endangered Species Act of 1973, as amended (16 U.S.C §1531-1544) required the U.S. Department of the Interior to identify species as Endangered or

Threatened according to a separate set of definitions, and imposes a separate set of restrictions pertaining to those species.

Potential cumulative effects to state and federal Threatened and Endangered species as well as Species of Special Concern are discussed in this report. Effects related to past, present, and reasonably foreseeable future actions, based on knowledge of the species within the state, are being evaluated through a semi-quantitative summary of species that may be affected. This evaluation includes determining whether the various species are particularly vulnerable to decline due to the proposed action at the Project Site as well as the cumulative effects of future actions within the Study Area as a whole. Available information regarding losses from other proposed projects with the potential to affect the species of interest have been included in the analysis.

Evaluation in this portion on the cumulative effects analysis has been limited to species that are state and/or federally-listed as Threatened or Endangered and that may occur or are known to occur in the Study Area. Though these species also appear in the SGCN wildlife list, they are being evaluated in closer detail as focal species in terms of cumulative effects to local and regional populations. These include the federally-Threatened gray wolf, the federally-Threatened Canada lynx, the recently delisted bald eagle, along with the state-Threatened species: eastern spotted skunk, peregrine falcon, trumpeter swan, Wilson's pharalope, wood turtle, Blanding's turtle, and the Laurentian tiger beetle. No state or federally-Endangered species were found to potentially occur in the Study Area. Statelisted Species of Special Concern will not be evaluated on an individual basis, but potential impacts to these species will be discussed in the Target Wildlife portions of this report. Sensitive state and federally-listed plant species are being evaluated in a separate report, as part of the Keetac Expansion Project Environmental Impact Statement.

#### 2.6.2.1 Federally-Listed Species

#### 2.6.2.1.1 Gray Wolf (Canis lupus)

Gray wolf currently remains a federally-listed Threatened species in the state of Minnesota. The grey wolf was originally delisted by the Department of Interior on March 28, 2008. This delisting was challenged and the courts remanded the delisting on September 29, 2008 due to legal procedural issues with the delisting process. The Department of Interior on January 17, 2009 once again noticed the delisting of the grey wolf in the Federal Register. The official delisting was scheduled to take place 30 days later (USFWS 2009a). However, on January 20, 2009, President Obama ordered the withdrawal of all notices in the Federal Register, including the proposed new regulations related to

gray wolf delisting, until they can be reviewed by new administration (USFWS 2009b). The outcome of this review is unknown at this time or whether additional legal challenges will be made to this delisting process. Therefore, at this point in time, the gray wolf remains a federally-listed species, and was evaluated in this report. The Keetac site is within the overall range of the gray wolf. According to the U.S. Fish and Wildlife Service (USFWS) website (2009), the gray wolf is recovering nationwide, especially in Minnesota. Populations of gray wolves have become reestablished in several western states from their low point in the mid-1970s when only northeast Minnesota, among the lower 48 states, had a reproducing population. Gray wolf populations in the western Great Lakes Region (i.e., Minnesota, Wisconsin, and Michigan) have exceeded recovery goals for several years (Erb and Benson 2004). State-wide wolf numbers and geographic range increased from the late 1970s through 1998, and have stabilized since then (Erb 2008).

In northern Minnesota, the principal prey of the gray wolf includes white-tailed deer (*Odocoileus virginianus*), moose (*Alces alces*), beaver (*Castor canadensis*), hare (*Lepus americanus*), and muskrat (*Ondatra zibethicus*), with occasional small mammals, birds, and large invertebrates. Most wolves live in 2-12 member family packs and defend territories of 20-214 square miles. In Minnesota, the average pack size is 4.9-5.5 individuals (Erb and Benson 2004; Erb 2008).

The *Recovery Plan for the Eastern Timber Wolf* (USFWS 1992) identifies five main factors critical to the long-term survival of this species. These critical factors are: 1) large tracts of wild land with low human densities and minimal accessibility by humans; 2) ecologically sound management; 3) availability of adequate wild prey; 4) adequate understanding of wolf ecology and management; and 5) maintenance of populations that are either free of, or resistant to, parasites and diseases new to wolves, or are large enough to successfully contend with their adverse effects.

In addition, wolves are sensitive to human disturbance, generally avoiding populated areas, noise, and other anthropogenic disturbance. Vehicle collisions are a major cause of wolf mortality (Fuller 1989; Kohn et al. 2000; Mech 1977).

#### 2.6.2.1.2 Canada Lynx (Lynx canadensis)

Canada lynx populations in the United States are currently protected under the Endangered Species Act as a federally-listed Threatened species. Lynx populations in the U. S. are dynamic and linked to the Canadian metapopulation, although breeding has been documented within the U. S. populations. Lynx population cycles are related to snowshoe hare populations, and mortality due to starvation has been documented during periods of hare scarcity (Pool 1994, Slough and Mowat 1996). Hungerrelated stress, which induces dispersal, may increase exposure of lynx to other forms of mortality such as trapping and vehicle collisions (Brand and Keith 1979; Carbyn and Patriquin 1983; Ward and Krebs 1985; Bailey et al. 1986). Since 2000, the USFWS documented five road-killed lynx in Minnesota on a variety of roads, one of which was killed by an automobile on a gravel road with a design speed of 30 mph (USFWS 2007). Lynx may also be subject to competition (Buskirk et al. 2000), habitat loss and predation.

Staples (1995) described lynx as generally tolerant of humans including moderate levels of snowmobile traffic (Mowat et al. 2000) and ski resort activities (Roe et al. 1999). In a study area with sparse roads in north-central Washington state, logging roads did not appear to affect habitat use by lynx (McKelvey et al. 2000c). By contrast, lynx in the more heavily-roaded southern Canadian Rocky Mountains crossed highways within their home ranges less than would be expected (Apps 2000).

#### 2.6.2.1.3 Bald Eagle (Haliaeetus leucocephalus)

The bald eagle is a state Species of Special Concern. The bald eagle was removed from the federal Threatened species list in June 2007. After a period of decline due to hunting and widespread use of DDT, bald eagle populations in the lower 48 states rose dramatically beginning in 1972. As a result, the species was removed from federal Endangered Species Act protection. It continues to be listed by the State of Minnesota as a Species of Special Concern. In addition, the bald eagle is federally protected by the Bald and Golden Eagle Protection Act and the Migratory Bird Treaty Act.

In Minnesota, bald eagles typically nest in large trees within 500 feet of large lakes or rivers. Activities that occur within one-quarter to two miles of nests may have adverse effects on breeding eagles. The US Fish and Wildlife Service eagle management guidelines suggest that human activity within this tertiary zone can be seen by eagles and, depending on the level of screening and habituation of individual eagles, may cause them to abandon a nest. Bald Eagle nesting territories in Minnesota generally have a 10-mile radius that varies with habitat quality (Guinn 2004). But as eagles become more numerous in an area, eagles seeking to establish new territories would select lower quality habitat and move into closer proximity to human activity.

#### 2.6.2.2 State-Listed Species

Seven state-threatened species were identified as potentially occurring in the 5-mile or 15-mile buffers that define the study area.

#### 2.6.2.2.1 Eastern Spotted Skunk (Spilogale putorius)

Eastern spotted skunks are non-territorial, social mammals that are uncommon in the study area. They are typically found further south in Minnesota where they occupy open habitats that provide patches of shelter such as fence rows, thickets, and riparian woodlands that can provide den sites and cover. In agricultural areas, they may be found around farm buildings, hay stacks, or rock piles. They are omnivorous, and primarily insectivorous, but will utilize a variety of food resources such as fruit, grain, small animals such as birds, reptiles, amphibians, and mammals. Dens are usually in covered sites aboveground. Eastern spotted skunks are not true hibernators and may forage on mild winter days. The NHIS database reports only one occurrence of this species, reported by a trapper, in the Laurentian Mixed Forest Province. The skunk is not known from the immediate vicinity of the Keetac site, nor within the 5-mile buffer study area.

#### 2.6.2.2.2 Laurentian Tiger Beetle (Cicindela denikei)

The Laurentian tiger beetle is known from sites in northern counties, north of the Laurentian Divide. Where present, the beetle occupies open rocky or sandy habitats such as edges of and gravel pits, roadside edges, rock outcrops, and openings in coniferous forests. The species preys on small arthropods. Adults ambush or chase prey. Larvae ambush prey from hiding places in subsurface burrows, so the presence of a loose substrate is critical for reproduction and foraging. The species has not been reported from the study area, but dozens of sites have been documented in the Laurentian Mixed Forest Province. Despite the lack of documentation in the study area, it is plausible that anthropogenic disturbance in the Iron Range creates appropriate habitat that is relatively open with sandy, gravelly, or rocky substrates.

#### 2.6.2.2.3 Peregrine Falcon (Falco peregrinus)

Peregrine falcons are aerial predators that nest on cliff edges near rivers or lakes. In recent decades, recovering populations frequently nest in urban areas on high ledges on buildings, smokestacks or bridges. Many individuals migrate to Central and South America, but some overwinter in the United States. Peregrine falcons are extremely fast fliers, and much of their prey consists of smaller birds they capture in mid-flight. They will also eat fish, lizards and small mammals. Historically, peregrine falcons nested along Lake Superior and along cliffs near the Mississippi River in southeastern

Minnesota. In recent years, peregrine falcons have been reported nesting on cliff sites along mine pits in the Iron Range. The NHIS database reports nest sites in the study area approximately 3 miles, 24 miles, and 26 miles away from the Keetac site.

#### 2.6.2.2.4 Trumpeter Swan (Cygnus buccinator)

Viable populations of trumpeter have been reintroduced and reestablished in Minnesota. They may overwinter in the state or in states south of Minnesota. They nest and forage in wetlands with unpolluted open water and abundant emergent vegetation. Preferred nest sites are hummocks, floating islands, or the tops of beaver or muskrat lodges. They feed on aquatic plants as well as fish and crustaceans. One trumpeter swan nest has been reported in the study area near a forested wetland, approximately 20 miles from the Keetac project site.

#### 2.6.2.2.5 Wilson's Phalarope (Phalaropus tricolor)

Wilson's phalarope is a wetland bird that occupies habitats of wet meadows, wet prairies or similar wetlands with pools of open water. Nest sites are in wet meadows or adjacent upland prairies. Human-altered landscapes are sometimes utilized as long as the requirements of short vegetation and nearby open pools of water are met. This species migrates to South America during the winter. Food resources include crustaceans and aquatic and terrestrial invertebrates. Fourteen reports of the species have been reported in the Laurentian Mixed Forest Province, including documentation of nesting and foraging during the breeding season.

#### 2.6.2.2.6 Wood Turtle (Glyptomys insculpta)

Wood turtles are found in and around small and medium fast-moving streams and rivers, typically with sand or gravel substrates and with adjacent forest. Turtles may venture short distances away from streams and rivers to forage in shrub swamps and uplands. Open, sandy sites are preferred for nesting. Coarse woody debris in streams provides an important habitat resource. Woody debris is used for basking and aggregations of debris may provide overwintering shelter. Wood turtles have been documented in the study area near the Partridge and St. Louis Rivers.

#### 2.6.2.2.7 Blanding's Turtle (Emydoidea blandingii)

Blandings turtles are found in and around shallow lakes, calm water near rivers and streams, and wetland complexes. Upland sites are preferred for nesting, and nest sites may not be immediately adjacent to wetland or aquatic habitats. Overwintering occurs in muddy bottoms of calm waters such as in marshes, ponds and backwaters. Blanding's turtles reach reproductive age relatively late, and have low rates of reproduction and juvenile survival. Mortality from vehicles can be high when turtles cross roads seeking nesting sites or dispersing among wetlands.

### 3.1 Study Areas and General Approach

The analysis of cumulative effects on wildlife corridors and habitat due to mining and other largescale human uses of land focused on an area (Study Area) which includes all land within five miles of current mining features (2007 MnDNR data) within the Iron Range (Figure 1). Beyond the five mile buffer, extensive anthropogenic disturbances in the Arrowhead Region are minimal and nearly all wildlife corridors have rejoined into natural habitat; therefore, analysis beyond this project impact zone was deemed unnecessary because the cumulative effect of habitat loss or fragmentation of wildlife corridors is generally no longer significantly detectable.

To analyze Keetac's contribution to past, present, and reasonably foreseeable future wildlife cumulative impacts, the study area is the "Project Site", as defined by the project boundaries, including proposed mining expansion (Figure 2).

Because mining figures significantly in the assessment of cumulative effects, Figure 3 illustrates current (2007) mining features in the Iron Range according to MnDNR data. These are areas of open pits, stockpiles, tailings basins and other mining features, and are thus very closely correlated with the iron formation deposit in the Iron Range.

The general approach to determining cumulative effects on wildlife habitat and sensitive wildlife species follows four basic steps:

- 1. Determine the pre-development vegetative cover/habitat types and their acreages;
- 2. Determine current vegetative cover/habitat types and their acreages and compare them with pre-development acreages. The datasets that were used to produce the pre-development and current condition cover types were cross-walked to match up similar types.
- 3. Determine reasonably foreseeable future mining impacts and compare losses with the current condition. From this, cumulative effects to wildlife corridors are analyzed.
- 4. Compare losses and gains in specific habitat types with the wildlife species that utilize those types. This provides an estimate of the wildlife species that are most or least likely to be affected by the cumulative impacts of mining activities on wildlife habitat.

In order to complete these steps, the baseline, or pre-development conditions, were evaluated. Next, the current conditions were mapped and cross-walked to the pre-development types. After comparing the past and present conditions, the impacts on wildlife species were evaluated. Specific methods to complete these steps are detailed below.

### 3.2 Baseline Ecological Impacts

Marschner's map of the original vegetation of Minnesota, which was recreated by Miron Heinselman in 1975, was used to define the baseline vegetative condition in both the Keetac Project Site and throughout the Study Area. This map was compiled from the original land surveys of Minnesota during the period 1850 to 1905 at a 1:500,000 scale. Due to limitations in mapping scale and effort, as well as errors in interpretation, there are limits to its usefulness in accurately describing presettlement habitats; however, this map remains the best available representation of the original ecosystems of Minnesota before European settlement.

To improve mapping accuracy, the USFWS' National Wetland Inventory (NWI) data layer was overlain and combined with Marschner's map. Though mapped in the early to mid 1990s, the NWI map of wetlands within the area of interest was found to be a sufficiently accurate representation of pre-settlement wetlands. This is in part because northern Minnesota, including the Iron Range, retains a majority of its pre-settlement wetlands. In test comparisons of NWI wetlands to areas identified as wetlands by the Original Land Survey (Barr 2008) within other mine projects in the Iron Range, there was found to be only a 1% margin of difference. The NWI was also mapped at a much finer scale, and is therefore presumed to be more accurate than the underlying Marschner layer, even when NWI wetlands overlay pre-settlement lands classified as uplands. There was one exception where the NWI data required manipulation. Open mine pits that existed at the time of NWI mapping were labeled as "Inland Open Fresh Water" most likely because the pits contained standing water. Since these areas do not likely represent pre-settlement conditions, they were deleted from the dataset. Any Marschner wetlands occurring outside of NWI wetland boundaries were preserved in the final map of pre-settlement vegetation. Upland communities unaffected by NWI overlay retained their Marschner classifications. The final map of pre-development vegetation is included as Figure 4.

Due to lack of available information on Marschner's mapping, the following assumptions were made:

• "Conifer Bogs and Swamps" was interpreted as including open and forested bogs as well as deciduous, coniferous, and coniferous-deciduous mixed swamp forests.

- "Wet Prairie" was presumed to describe non-forested wetlands, such as meadows and marshes.
- Any classes outside of "Conifer Bogs and Swamps", "River Bottom Forest", "Wet Prairie", and "Open Water (Lakes)" was presumed to represent upland communities.

The acreages of various presettlement cover types derived from the combination of the Marschner and NWI data are tabulated and discussed in Section 4, Results and Discussion.

Impacts to predevelopment cover types were further analyzed to determine the affect of mining activity, infrastructure development, and other human land uses. These impacts are grouped according to level of disturbance and provide acreage and relative loss of each presettlement habitat in the Study Area and the Keetac Project Site, and the relative contribution of Keetac impacts to all impacts in the Study Area. This information is summarized in Table 9 of Section 4, Results and Discussion. The area disturbed was derived from the 2007 MnDNR Mine Features mapping layer (including natural ore pits, taconite pits, infrastructure, and other previous mining disturbances, excluding the "undisturbed/natural ground" mining feature), the railroad layer obtained from the MnDOT (a 20-foot buffer was added to this linear feature), and the development, cropland, and barren land use categories from the National Land Cover Dataset (NLCD 2001), created by the Multi-Resolution Land Characteristics Consortium (MRLC), a federal multi-agency land mapping partnership. These impacts to pre-settlement habitat are illustrated in Figure 5.

# 3.3 Current Ecological Impacts

Current land cover conditions were mapped in order to draw comparisons with the pre-development cover. Comparing the past and current land covers provides an estimate of how many acres of each habitat type have been disturbed or lost by post-settlement activities to date in the Study Area and Project Site.

To provide a more comprehensive understanding of current conditions, a map was created by overlaying several land cover data sources. It is intended to capture human-settlement changes such as mining and development as well as habitat changes that may have occurred through human land use (e.g. forestry and farming) and natural vegetative succession, thus providing a more accurate presentation of present-day vegetation. The United States Geological Survey (USGS) GAP land cover was used as a base. This map was created in the early-1990s at a minimum 1-acre resolution.

Though slightly out of date, it is the most recent high-quality large-scale land cover data available. The natural communities were used from this database, including wetlands (in lieu of NWI wetland data). GAP classifies land covers in four levels of increasing accuracy. For this study, a combination of Levels 2 and 3 were used, choosing whichever cover class provided a best match with Marschner, NWI, and CWCS data sets. Though GAP does include "Developed" classes (cities, roads, residential, etc.), it was found that the NLCD provided a far better representation of development existing conditions. The development classes (Open, Low, Medium, and High Intensity) from NLCD as well as the anthropogenic land covers, barren land and cropland, were overlain on the GAP land cover, and the underlay was erased. Some GAP development areas were not captured by NLCD, and were left in place in the final layer. The MnDOT railroad layer was then overlain on the GAP land cover layer and given higher priority. Because railroads are not included in either GAP or NLCD, the railroad layer "overwrites" areas of other land uses, such as development and natural habitats. This linear feature was given a 20-foot buffer. And finally, the 2007 MnDNR Mine Features layer was overlain and given top-priority, overwriting all other layers where they intersect. The mining feature, "undisturbed/natural ground" are areas that have not yet been mined, but are surrounded by mining activity and have been permitted for future mining. Since many of these areas are large and provide wildlife habitat or allow for wildlife movement, they were not considered as previous or current mining impacts in this analysis.

The resulting current conditions land cover layer is presented in Figure 6. The current conditions land cover acreages in the Study Area and Keetac Project Site, grouped according to anthropogenic and natural land covers, are discussed in Section 4, Results and Discussion.

Some areas of mining activity may have naturally revegetated, providing some wildlife habitat and corridor value. To address vegetative recovery on previous mining lands, the areas overlain by 2007 Current Mine Features layer were examined and tabulated. These include both human and natural environments as identified in GAP. Because the GAP data (and NLCD) interprets mining features literally, e.g. "barren land", "open water", these were considered to be active mining impacts, while natural habitats were considered to be areas that may have revegetated. While the GAP data is neither perfectly accurate or precise, this data was used to analyze and document possible vegetative succession in areas impacted by mining to provide a more complete picture on cumulative wildlife habitat and corridor losses. Figure 7 illustrates the natural habitat communities that may have regenerated in current mining features.

The pre-development cover types, derived from the combination of Marschner and NWI data, were cross-walked to the current conditions, which, as described above, are derived from the combination of NLCD 2001 and GAP data sets. Table 1 provides the cross-walked cover types between past and present. Also shown in Table 1, in the left column, is an additional cross-walk to habitat types used in the MnDNR Comprehensive Wildlife Conservation Strategy (MnDNR 2006). The development of this cross-walk and the use of the CWCS data is discussed further in Section 2.6, Target Wildlife.

# 3.4 Foreseeable Future Ecological Impacts

An assessment similar to those used for past and current conditions was carried out by identifying projected cumulative disturbance 30 years in the future (total time of construction, operation and closure of current mining proposals) as related to the compilation of proposed future actions. Also included in this layer were other large-scale future land uses, such as power plant creation and expansion, to provide context to reasonably foreseeable future corridor losses and habitat losses within the Study Area. No assessment on impacts to wildlife from mining activities that may occur more than 30 years into the future is provided in this study.

To assess the potential impact of future mining activities and other large-scale land uses on habitat types on the overall Mesabi Iron Range, the acreages of mining and other large projects that have either been permitted, but not executed, or that are currently undergoing the permitting process was calculated. The reasonably foreseeable future impacts include all permits currently approved or under review by the MnDNR Division of Minerals.

Currently identified future mining projects include the following:

- Essar Steel (formerly Minnesota Steel)
- U. S. Steel Keetac
- U. S. Steel Minntac
- Mittal Minorca East Reserve/Ispat Inland
- PolyMet Mining Inc. (Northmet Project)
- Northshore (Peter Mitchell Mine Pits Expansion)
- Proposed Cliffs Erie Pellet Railroad Loading Project
- Mesabi Nugget (Phase II Project)
- Hibbing Taconite

Other large projects in the Study Area:

- Excelsior Energy (Mesaba Project)
- Blandin Paper Mill Expansion
- Hoyt Lakes to Babbitt Connector Highway

When available, information on the type of mine expansion or creation (e.g. tailing basin expansion or mine pit expansion) was included. In other cases when detailed plans were not available, the 2007 Current Mine Features layer was subtracted from the compilation layer of future projects. Project boundaries that extend outside of current mine features were considered to be future impacts. Figure 8 shows the compilation layer of future impacts clipped to the current conditions layer described in the previous section. "High Impact" areas include all mining pits, in-pit activities, and facilities. "Moderate Impact" areas include all other mining features. Section 3.5 provides further clarification on impact ratings. With this data, the amount and relative loss of wildlife corridors and habitat attributable to mining and other future actions were tabulated (Section 4, Results and Discussion).

Data that is missing or unavailable for this analysis include planned residential developments, City or County infrastructure developments, additional MnDOT highway creation or road widening, etc. Therefore, due to the cumulative effect of these additional future land uses, actual wildlife habitat and corridor impacts may be greater than that determined in this study due to other land uses.

In terms of spatial scale, forestry impacts more acreage of wildlife habitat than mining. Although impermanent, forestry impacts wildlife habitat quality by reducing the acreage of mature forest. However, timber harvesting practices on federal, state, and county land are shifting to include a greater amount of longer-rotation harvests and harvests that promote the regeneration of conifers (MFRC 2005). In addition, if current climate trends and harvesting trends continue, the acreage of late-successional forest would increase, especially of spruce-fir and mixed conifer-deciduous stands (Mehta et al. 2003). No data could be found on recently logged forests or on future logging plans, which are subject to market fluctuation in for pulp, timber and biomass. Existing second-growth forest was identified by the GAP land cover dataset according to vegetative community type.

### 3.5 Wildlife Corridor and Habitat Analyses

To describe wildlife movement corridors through the Iron Range, land uses and landscape features were categorized as to their value for wildlife movement. The ability of wildlife to move through a mine feature is an important consideration (e.g. a species' physical ability to climb a stockpile), and another consideration is the availability of resources necessary to sustain a slow-moving species'

life-history requirements (i.e. food, space, shelter) while in the corridor. Justification and rationale is provided below for the valuation assigned to land use categories and landscape features.

Each type of human-based land use was qualitatively assigned as either "High Impact" or "Moderate Impact" based on type of disturbance (Figure 9). MnDNR 2007 Current Mining Features "High Impact" areas are those mining features that create a physically-impenetrable barrier to wildlife. These include all mining pits, in-pit activities, and hardscape such as operations plants and buildings. Mining pits are considered to be true and permanent physical barriers due to their steep or vertical cliff rock faces.

"Moderate Impact" areas have experienced a change in topography, community structure, diversity and function from the original habitat but do not create physically impenetrable barriers for many species. These areas include stockpiles, tailings basins, borrow areas, settling ponds, and haul roads. Wildlife may avoid using these areas because of perceived risk or the inherent difficulty in crossing them. Alternately, wildlife may be attracted to using haul roads, which may alter natural use of the landscape and affect territory ranges, and may significantly increase the risk of mortality by vehicle strike or other human conflict. Additionally, "Moderate Impact" areas may be accessible to but lack food and shelter for certain slow-moving species.

"Moderate Impact" areas are furthermore distinguished from "High Impact" areas because they may naturalize and revegetate over time. Though they may never regain the habitat diversity and ecosystem function present before mining, they may allow for wildlife movement to areas of suitable core habitat and may provide some amount of food or cover during passage. Habitat quality in corridors is less important for fast-moving species, such as wolves, than it is for slow-moving species such as amphibians, which may require a corridor to meet all of its life-history needs in order to successfully cross (Beier and Loe 1992). In many cases, after several decades, natural revegetation of inactive mining areas results in low-diversity, even-aged hardwood forests dominated by early successional species such as quaking aspen and birch. These areas are often ecologically impaired, with significantly diminished soil ecology (i.e. soil organic matter, mycorrhizal fungi, macroinvertebrates, and soil seed bank) (Klemow 2000). In other cases, some types of mining impacts have naturally reverted to wetlands or were deliberately repurposed as wetland mitigation. For example, starting in 2000, Keetac began developing 135 acres of wetland mitigation in the tailings basin. Subsequently, those areas have all developed into wetlands that meet permitted success criteria. Starting in 2005, Keetac began monitoring an additional 400 acres of on-site mitigation wetlands in the tailings basin, and they also appear to be developing into wetlands successfully. It is acknowledged that not all mining impacts are a total, permanent loss for wildlife. However, because of the uncertain ecological outcome of reclaimed land, it is not assumed in this study that revegetation of an old mine feature wholly replaces the original habitat.

Other land uses in the Study Area identified using the NLCD 2001, GAP, and MnDOT land cover layers, such as development, roads, railroads, lakes, and large rivers were also assigned "High Impact" and "Moderate Impact" values. All development uses - High, Medium, and Low Intensity were considered as "High Impact". These include city centers, residential areas, commercial development, and larger roads and right-of-ways. Low intensity development was included in this category because most areas under this classification are directly adjacent to High and Medium density development and are surrounded by a close network of roads. A fourth class, Open Space Development, was classified as "Moderate Impact". These areas include such land uses as urban parks (often with forested cover) and golf courses, but more importantly, include smaller roads and road right-of-ways. Most areas of GAP development that were not overlain by the NLCD development classes are identified as "Mixed Development". These occur as isolated low-intensity human land uses outside of city centers and were also given the "Moderate Impact" value. As described above, these are land features that some wildlife might cross, but with some measure of difficulty and/or peril. Railroads were similarly classified as "Moderate Impacts" for the same reason. "Croplands" are anthropogenic disturbances in the Iron Range, though they are not a significant land cover feature in the Iron Range. These were given "Moderate Impact" categories.

Lakes and large rivers, though entirely natural landscape features, do present physical or behavioral movement impediments for many terrestrial species of wildlife (Harris and Reed 2002), though in winter, many non-hibernating species will readily cross frozen water bodies. In this study, lakes and large rivers were considered as a "Moderate Impact" when assessing wildlife corridors, but were considered a natural land cover feature when assessing wildlife habitat loss. Small streams and rivers were not included in the assessment of movement barriers for wildlife.

Harrison (1992) recommends corridor widths to be wide enough to accommodate natal dispersal patterns and contain suitable habitat so that the species does not wander outside of the corridor and risk mortality. Corridors must also be wide enough to mitigate edge effects. And finally, corridor width should be dependent on corridor length. Corridors may be narrow if they are also short enough for wildlife to pass without stopping.

Potential existing wildlife corridors were identified according to the following parameters:

1) Largely undeveloped with few "moderate impact" barriers that dominate the corridor,

2) No significant barriers presented by "high impact" land uses,

3) At least 300 feet across at its narrowest point to buffer against edge effects from adjacent land uses, and

4) Relatively linear and non-complex, i.e. not significantly interrupted by several small "High Impact" features.

"Moderate Impact" land uses are included in corridors, but are of uncertain value for wildlife crossing. Some moderate impacts would not alter certain species' movement at all, but are completely impassable for others. Therefore the best corridors are ones with the most natural, unimpacted lands. Areas that contain natural, undeveloped habitats were considered "High Value" corridors. Areas that contain "Moderate Impact" land uses were considered "Moderate Value" as wildlife corridors. Areas that contain undeveloped natural land, but that bottle-necked and deadended into a mining project or a municipality were considered "Moderate Value". Figure 10 depicts wildlife corridors currently present in the Study Area. These will be discussed further in Section 4, Results and Discussion.

### 3.6 Target Wildlife

The following sections describe how the final list of target species was created and how data on these and Threatened and Endangered Species for assessing cumulative effects were utilized.

### 3.6.1 Species of Greatest Conservation Need

As mentioned in the Introduction, for this study, MnDNR's list of SGCN was utilized as a proxy for general wildlife in the Iron Range, including the Keetac project site. According to the MnDNR (2006), the definition of a SGCN is an "animal species whose populations are rare, declining, or vulnerable in Minnesota and meet one or more of the following criteria:

- Species whose populations are identified as being rare, declining, or vulnerable in Minnesota
- Species at risk because they depend upon rare, declining, or vulnerable habitats (such as native prairies and grasslands; lakeshores and riparian corridors; wetlands; brushlands; unimpounded river and stream channels; unfragmented interior forest).

- Species subject to other specific threats that make them vulnerable, such as:
  - o Over-exploitation
  - Invasive species
  - o Disease
  - o Contaminants
  - Lack of citizen understanding and stewardship (such as killing large snakes thought to be venomous).
- Species with certain characteristics that make them vulnerable, such as species that:
  - Require large home ranges/use multiple habitats
  - Depend upon large habitat patch sizes
  - Need special resources
  - Depend upon an ecological process (e.g. fire) that no longer operates within the natural range of variation
  - Are limited in their ability to recover on their own due to low dispersal ability or low reproductive rate
  - Have a highly localized or restricted distribution (endemics)
  - Concentrate their populations during some time of the year (such as bats clustering in hibernacula and migratory stop-overs).
- Species whose Minnesota populations are stable, but are declining in a substantial part of their range outside of Minnesota (such as common loon or black tern)."

To specify species occurrence according to habitat type within the Study Area, the Study Area was first mapped according to Marschner's Pre-settlement Vegetation. Marschner mapped 16 vegetative/ecosystem categories, ranging from marshes to pine groves, although not all types occur in the Study Area. It is reasonable to assume that prior to European settlement, human-induced habitat loss and barriers to wildlife movement were minimal. Since there is no direct data crosswalk between Pre-settlement Vegetation and SGCN wildlife habitat, this analysis follows the same approach used by MnDNR in the CWCS. MnDNR uses "Table 7.12 CWCS Level 2 - Marschner Crosswalk" (in which Level 2 was grouped into broader categories) and "Table 7.8 CWCS Level 2 Compared to CWCS Level 4" (which included all Level 2 classes) as a base to equate Pre-settlement Vegetation to CWCS Level 2 Habitats (MnDNR 2006). In some cases, the habitats made a one-for-one translation; in others, two CWCS Level 2 Habitats were described by one of Marschner's habitats, and viceversa. "Open water (lakes)" includes larger rivers in the database, and so was crossed-over directly to CWCS "River-Very Large." Human-created habitats were included in CWCS Level 2, but were not present in the pre-settlement condition. For example, grasslands were not a native vegetative community in this area of Minnesota prior to human disturbance. Natural grasslands in the presettlement condition would have been infrequent and temporary, resulting in natural events such as wind-throw or fire. However, these were still included as a representation of existing conditions.

After Marschner's data was translated to CWCS Level 2 data, the table "Species in Greatest Conservation Need by Habitat Type 04.04.06" (MnDNR 2006), which correlates CWCS Level 2 data with actual species of SGCN wildlife, was used to further narrow down potential species occurrence in the Study Area. CWCS Level 2 habitat types that do not occur in the Study Area, such as "prairies" were removed from analysis. "Shorelines-dune-cliff/talus" is a natural CWCS habitat that consists of sparsely vegetated cliffs and rock outcrops mainly occurring along certain large rivers and lakes (MnDNR 2006). Superficially, the vertical cliffs and exposed bedrock of open pit mining may visually resemble this habitat type. However, the CWCS did not include mine pits in the description of this habitat type. Therefore, it was excluded in attempt to follow the intent of CWCS habitat classifications.

To capture species occurrences in the current condition, the CWCS list of species was crosswalked to GAP habitats and NLCD development classes. The "Table 7.5 CWCS-GAP Level 4 Habitat Categories" and "Table 7.8 CWCS Level 2 Compared to CWCS Level 4" (MnDNR 2006) were used to crosswalk CWCS Level 2 to the GAP land cover categories. Again, the translation was typically direct and one-for-one with a few exceptions. The NLCD development classes translate directly to GAP Level 4 development classes. CWCS Level 2 did not have either an upland or wetland "Deciduous-Conifer Mixed" habitat; therefore, both "Conifer" and "Deciduous" classes for uplands and wetlands were conservatively combined to capture species potentially occurring in GAP "Deciduous-Conifer Mixed" habitat. As with Marschner's "Open water (lakes)", the GAP class "Aquatic" also includes larger rivers. The cross-walk of CWCS types to predevelopment (Marschner-NWI) and current conditions (GAP-NLCD 2001) is shown on Table 1.

In order to restrict the list of SGCN to only those species that may occur in the Study Area, the lists of potential species identified by CWCS habitat types above were cross-checked against species occurrence by Ecological Subsection (MnDNR 2003). The Study Area is mainly comprised of the Nashwauk Uplands, along with areas of St. Louis Moraines, Tamarack Lowlands, Laurentian Uplands, Border Lakes, Chippewa Plains, and Toimi Uplands (Figure 11). The Little Fork-Vermillion Uplands is in very close proximity to the Study Area, but has no unique species occurrences not already captured by the seven Subsections intersecting the Study Area. CWCS' "Appendix E, Occurrences of Species in Greatest Conservation Need by Ecological Subsection" (MnDNR 2006) was utilized as a filter to identify those species that occur within these seven Subsections. Note that most Subsections significantly extend outside of the 5-mile buffer Study Area.

Consequently a species listed as occurring within a Subsection does not necessarily occur within the Study Area.

To better verify actual wildlife species presence or absence in the Iron Range, NHIS data (August 2008 query) was used in a 15 mile buffer around current mining features to capture occurrences of widely-distributed species of wildlife that may occur within the Study Area, minimizing the error of exclusion. Cross-referencing CWCS occurrences with NHIS data confirmed that many of these species in the Target Wildlife list have in fact been observed by NHIS surveyors within 15 miles of current mining features in the Iron Range formation. Mapping NHIS wildlife and wildlife assemblages in a 15-mile buffer around MnDNR Mining Features also allowed for the capture of species that were filtered out due to limitations of the land cover data. For example, GAP data does not classify small-large rivers; however, CWCS Level 2 data does ("River – headwaters to large"). The wood turtle was listed as only occurring within this type of river, and was filtered out as a result. However, since NHIS data indicates numerous occurrences of wood turtles in the Study Area, the wood turtle was added back into the final list of target wildlife species.

The resulting list of target wildlife is included as Table 2. These species are known to occur or may occur in the Study Area, including the Keetac Project Site. Species listed as occurring in GAP habitats that did not have crosswalk equivalents in habitats based on Marschner's vegetation data were further evaluated to see if their presence could be attributed to changes in land use since presettlement times. Though Table 2 includes fishes, insects, and mollusks, to limit the scope of this study to terrestrial cumulative effects, further discussion will only include mammals, birds, amphibians, and reptiles. Many SGCN species are state-listed as Threatened, Endangered, or Species of Special Concern, and these were also identified in Table 2.

Table 3 depicts the list of SGCN associated with CWCS Level 2 habitat types. Impacts to these habitat types may have an effect on the species associated with that habitat. These findings were used to evaluate the cumulative effects habitat loss of target species. Table 4 shows the type and number of habitats used by each species. Species that are habitat "generalists" (those that utilize four or more habitat types) may be less likely at risk from habitat and corridor loss than habitat "specialists" (those that use only one to three habitat types).

Target SGCN wildlife (excluding fish and mollusks, i.e. obligate aquatic species) were grouped according to "corridor users" and "corridor dwellers", following Beier and Loe (1992). These

categories were included in the Table 2 list of SCGN target wildlife. "Corridor users" are those species able to pass directly or quickly through a corridor of a given size without requiring pause to rest or feed. In this study, "corridor users" would be the large (gray wolf) and medium (Canadian lynx, badger) mammals and birds. "Corridor dwellers" are those species with behavioral barriers (Harris and Reed 2002) or limited dispersal ability that might require several days to several generations to pass through a corridor of a given size. In this study, "corridor dwellers" include the small terrestrial mammals (e.g. rock vole, eastern spotted skunk), and the herpetofauna (e.g. four-toed salamander, wood turtle). It is noted that, in fact, many species of birds will have the ability to cross corridors more easily (e.g. raptors) than others (e.g. ground-dwellers); however, to research the behavior and habitat needs of each species goes beyond the scope of this assessment. Therefore, all birds were grouped as "corridor users" on the simple basis of being flighted.

With species now associated to their respective habitats, identified as corridor users or corridor dwellers, and whether they are habitat specialists or generalists, impacts to certain habitats from anthropogenic land uses to-date and from future mining and other large projects can now be associated with potential impacts to exact species. For example, if there was a corridor consisting of one habitat type that was to become open pit mine in the future condition, a species that is a corridor dweller as well as a habitat specialist for that one habitat type may be more at risk of adverse impacts from that activity than would be a corridor user that utilizes that particular habitat, along with three other habitat types.

#### 3.6.2 Habitat Specialist Species

In addition to analyses of general categories of wildlife habitat, impacts to a subset of the SGCN were evaluated on an individual species basis according to habitat specialization. The SGCN categorization of habitat utilization (MnDNR 2006) was consulted to determine which species occupy a limited set of habitat types. Species that are found in three or fewer habitats were considered to be habitat specialists. Impacts to these species were evaluated according to changes in the amount of potential habitat in the study area. Assessment of impacts was restricted to amphibian, bird and mammal species.

#### 3.6.3 Umbrella Species

Current conditions and impacts to umbrella species were assessed by determining habitat and corridor requirements for each species and evaluating cumulative changes in habitat. Impacts to

specific populations were not assessed. Instead, the potential for cumulative effects to affect each species were qualitatively described.

# 3.7 Threatened and Endangered Species

Impacts related to past, present, and reasonably foreseeable future actions to Threatened and Endangered species were described based on habitat and corridor loss in consideration with each species natural history and abundance and distribution in the state. This included a determination of whether each species is vulnerable to decline. Impacts to specific populations were not assessed. Instead, the potential for cumulative effects to affect each species was qualitatively described. This approach was intended to be complementary to the "Target Wildlife" aspect of the study, which also includes these federal and state-listed species. These species are treated as "focus species" and were evaluated in greater detail, using available survey data and the biological opinions of subject matter experts.

### 4.1 Wildlife Habitat

Mapping of vegetative cover types in both pre-development and current conditions provides an evaluation of the change in wildlife habitat in both the Study Area and on the Keetac Expansion Project. The results of the mapping and the implications for habitat changes are discussed below.

### 4.1.1 Study Area

#### 4.1.1.1 Predevelopment Conditions versus Current Conditions

A summary of the acreage of various vegetative cover types in both pre-development and current conditions is provided in Table 5. In general, the table shows the following trends:

- loss of upland pine forest and mixed conifer-hardwood forest;
- loss of lowland conifer forest, lowland mixed conifer-deciduous forest and lowland deciduous forest;
- loss of emergent wetlands (marshes);
- gains in aspen/birch forest;
- increase in grassland cover;
- developed cover types totaling over 162,000 acres, or approximately 16% of the study area.

The loss of upland forest, especially pine forest, is consistent with the history of northern Minnesota and of the Upper Midwest in general. Timber production in the 19<sup>th</sup> and early 20<sup>th</sup> centuries effected tremendous change on the landscape from New England to Minnesota. Continued logging most likely accounts for the increase in aspen/birch coverage. Some logging most likely also occurred in lowland conifer and mixed forests as well.

However, some of the changes in cover type shown in Table 5 may be misleading, and are likely the result of errors or misinterpretations in the original Marschner data and/or the other datasets. In addition, while some degree of cross-walking between data set classifications is possible, it is

nevertheless difficult to generate one-to-one comparisons between datasets as diverse as the four that were used to generate Table 5 (Marschner, NWI, NLCD 2001, and GAP).

The degree of loss of lowland conifer forest shown in Table 5 is probably higher than the actual conditions on the ground. While there has undoubtedly been some loss of bogs and other lowland forests, it is most likely not a 36% drop in acreage. According to the Minnesota Board of Soil and Water Resources, the Study Area lies within a part of the State that still has over 80% of its presettlement wetlands remaining. In addition, the *Cumulative Wetland Effect Analysis: Mine Expansion Project* report (Barr 2008) conducted for the Keetac Expansion found only a 4% decrease in wetland area between presettlement and current conditions. The decrease shown in Table 5 is clearly an overestimate. The source of this error may be the Marschner maps, which seem to overestimate coverage of forested wet areas. This in turn may be a result of the Public Land Survey methods, which did not include detailed delineation of wet areas. As a result, wet areas on the Marschner maps do not always correspond well with topographic maps. The relatively large drop in lowland forested cover seen in Table 5 is probably in part due to overestimation of wet lowland forested areas in the Marschner mapping.

Similarly, the loss of marsh area is likely overestimated. In this case, one possible source of the error is misinterpretation of Type 2 inland fresh meadow or other emergent wetland types as grass land in the aerial interpretations upon which the NWI maps are based.

Regardless of potential errors or their sources in the calculation of changes in cover type, the comparison of past and present conditions shows a loss of upland forested area, some loss of wetland and a relatively large increase in developed cover.

In order to relate the changes in cover types to wildlife habitat, the current condition cover types were cross-walked to habitat types in the MnDNR Comprehensive Wildlife Conservation Strategy (CWCS) (MnDNR 2006a). Table 6 adds the CWCS habitat types to Table 5. This yields the relative change in habitat types based on the change in acreages in the pre-development cover types and the current condition types. The change in CWCS habitat types is summarized in Table 7.

#### 4.1.1.2 Current Mining Impacts on Habitat

Based on Minnesota Geological Survey mapping of the iron formation of the Mesabi Iron Range, the entire iron ore deposit itself covers approximately 108,162 acres. Over one-third of that area, 36,962

acres, has already been open-pit mined. In addition, MnDNR has generated GIS mapping of mine features along the Iron Range, which include pits, tailings basins, stockpiles and infrastructure such as plants, shops and other facilities. According to the MnDNR data, mining features cover 118,315 acres along the Iron Range, including 36,962 acres of open mine pits, 78,620 acres of stockpiles and tailings basins, and 212 acres of facilities and infrastructure. A total of 2,494 acres are permitted, yet unmined, areas in a more or less natural state. In addition, several towns, such as Nashwauk, Keewatin, and Chisholm are located partly within the Iron Formation.

The 37,174 acres of mine pits, facilities and infrastructure are high impact areas, i.e., permanent impacts to habitat. The stockpile and tailings basins are areas of moderate impact, meaning that they are potentially recoverable.

Certain habitats are new and non-indigenous to the Iron Range, most notably grasslands. While this is a conversion from a native forest cover to a non-native one, some species do benefit and have perhaps expanded their range as a result. These include sharp-tailed grouse, eastern meadowlark, buff-breasted sandpiper, and others. Cropland and even developed areas also provide habitat to species benefiting from such disturbances, including common nighthawk, bobolink, and upland sandpiper.

Within the 2007 MnDNR mining features considered as "moderate impact" are areas that are classified by NLCD 2001 to be vegetated. According to calculations, over 40,000 acres have revegetated either naturally or through human efforts. Deciduous forest, evergreen forest, and scrubshrub are the most common revegetated habitats.

#### 4.1.2 Keetac Expansion Project

A summary of the acreages of predevelopment and current condition vegetative cover types was also prepared, following the same methods as those for the larger Study Area. The summary is found in Table 8. The changes in predevelopment cover types within the Survey Area and on the Keetac Expansion Project site are further broken down in Table 9, which summarizes the degree to which each predevelopment cover type has been altered by mining activity, infrastructure development, and other human land uses. The contribution of these activities to loss of predevelopment cover types is shown under the "Study" column, alongside the contribution of the Keetac Expansion Project. The percentage contribution of the Keetac project to the overall loss of a particular cover type is also given. As with the larger study area, the Keetac Expansion Project area has seen large reductions in both upland and lowland forest cover, and a significant increase in high and moderate impact developed areas. Unlike the larger Study Area, the Project area has also seen significant reduction in aspen/birch forest. Within the Study Area, aspen/birch forest has increased as an early-to-mid successional forest cover in former upland conifer and upland mixed forest. At the Keetac Expansion Project, however, upland forest removal has historically been primarily for expansion of mine features, precluding replacement with aspen/birch forest in most places.

Data in Table 9 indicate that the Keetac Project contribution to development impacts on most presettlement cover types is relatively small, less than 10% of the total impacts within the Study Area.

# 4.2 Potential Future Impacts

Potential future development impacts on current vegetation cover types were calculated for each of the current or reasonably foreseeable future projects listed in Section 3.4. The results are provided in Table 10, Impacts of Future Projects on Current Cover Types. The analysis indicates the following:

- Most potential future impacts will occur in aspen/birch forest communities. Aspen/birch forest accounts for approximately 35% of the projected potential impact to current cover types. Upland shrub communities account for another 16% of potential future losses.
- One-quarter of the projected future impacts would occur in areas that are already developed in some way, either as high impact development to cultivated crop lands.
- Over half of the projected potential future impacts are attributable to future U. S. Steel Minntac operations; however, this may be due in part to incomplete data on the extent of future operations, which in turn results in potential overestimation of future operations.
- Potential future operations within the Keetac facility boundary do not contribute significantly to further loss of upland or lowland conifer forest, lowland deciduous forest or upland conifer-deciduous forest.

Overall, over three-quarters of the projected future impacts will occur in areas that are in some state of development or in young, non-climax communities such as aspen/birch and upland shrub cover. Potential future habitat losses attributable to mining projects will largely avoid upland and lowland forested habitats. Projected future habitat losses in all conifer or deciduous forested types are well under 5% of the current acreage for each of those types.

If all proposed mining projects were permitted and constructed, a total of 29,347 acres of vegetated cover types would be affected, along with 10,022 acres of areas already in some state of development. It is assumed that all permitted and future permitted mining projects will require reclamation and vegetation of disturbed land. In the future, habitat losses due to mining would decrease as vegetation establishes on disturbed lands. In addition, if current demographic trends and development patterns continue, cumulative impacts due to non-mining development will be greater than those attributable to mining.

# 4.3 Wildlife Corridors

Potentially suitable wildlife corridors were identified based on methods described in Section 3.5 and are mapped on Figure 16. The efforts in the previous section resulted in a map of existing potentially suitable wildlife corridors (Figure 10). These 18 corridors consist of natural habitats and areas of moderate impact, uninterrupted by high-impact land-use features.

**Corridor 1** – Corridor 1 (Figure 15) contains a high proportion of High Quality corridor and is also the widest corridor in the Iron Range, at almost 6,000 and 3,700 feet in two sections, which helps to compensate for its long length. However, it is in very close proximity to the City of Grand Rapids and three major roads and a railroad cross the corridor. Both of these factors limit its value as a successful wildlife corridor. The easternmost half of this corridor consists of a high percentage of Moderate Impact mining features such as stockpiles and tailings basins that some species will not be able to navigate. Due to the size of this corridor, it is likely habitat for many species of "Corridor dwellers" that can safely cross the roads and railroads. There are no proposed future mining impacts within this corridor; however, it is likely that Grand Rapids will expand eastward within the 30 year timeframe.

**Corridor 2** – Corridor 2 (Figure 15) is also one of the wider corridors, at about 8,600 feet across. This corridor is intersected by a railroad and a major roadway (US 169), though both of these are located in close proximity of each other. The short length of this corridor is an asset to wildlife. No mining impacts are proposed to occur within this corridor. It is possible that it will remain similar to the current condition within a 30 year timeframe.

**Corridor 3** – Corridor 3 (Figure 15) occurs in two sections 2,800 and 1,400 feet wide, separated by a small, 600-foot wide open mining pit. The westernmost half is comprised mainly of Moderate Impact mining features, whereas the easternmost half contains a predominance of undeveloped natural habitat. The same highway and railroad cross this corridor as well. Here, these transportation corridors are separate from one another, creating two unique crossing hazards for wildlife. In the reasonably foreseeable future, this corridor will be lost as a result of Essar Steel's permit to mine. It is anticipated that within the next 30 years, Essar Steel will execute their permit to conduct open pit mining across the width of this corridor. With the loss of this corridor, wildlife will have to travel to Corridor 2 or Corridor 3, located 12 miles apart, to cross. This may not affect wide-ranging species such as wolves, but may adversely affect slow-moving and smaller species.

**Corridor 4** – Corridor 4 (Figure 16) is located just west of the Keetac Project Site. It is a narrower corridor at about 800 feet in width. It contains no High Quality corridor habitat, as nearly the entire width of the corridor is blocked by a stockpile – which will not pose a problem for some wildlife, but will be unpassable for others. Because this corridor is comprised mostly of Moderate Impact mining features, it is not exceptionally suitable for "Corridor dwellers". However, the corridor also contains a river that provides valuable habitat to some semi-aquatic species. It is not likely that direct impacts to this river would be permitted; therefore, the regulatory set-backs protecting this river may provide habitat and safe passage for species not requiring wide corridors. Keetac plans to expand their open pit mine to the south of the existing mine. This will cut into the southernmost extent of the corridor only slightly – about 600 feet at the point where the corridor rejoins natural habitat. This area of future mining does not appear to be critical to maintaining current corridor function.

**Corridor 5** – Corridor 5 (Figure 16) is a very narrow (350 feet) corridor of low ecological value. It exists by virtue of a small road and grassy right-of-way and is surrounded on both sides by the Hibbtac pit. In addition, an actively-used haul road intersects this corridor. However, it was included as a corridor because species that are "corridor users" and tolerant or adapted to open habitats may use this crossing. This corridor is expected to be lost as a result of the expansion of the Hibbtac pit. It is reasonably foreseeable that expansion of the Hibbtac pit will necessitate a change in the design or alignment of the road that would reduce or eliminate wildlife utilization of the corridor. If this corridor is impacted, the preservation of Corridor 4 will be more critical.

**Corridor 6** – Corridor 6 (Figure 16) is a 2,400 foot wide Moderate Quality corridor nestled in between the City of Chisholm and the eastern extent of Hibbtac's open pit mine. It is intersected by US 169

and other, smaller roads. The northern end of the corridor is divided by partially revegetated stockpiles. The corridor is large enough to be suitable for species that are corridor dwellers, provided they can navigate the large stockpiles to the north. In the future condition, this corridor will be lost to the eastward expansion of Hibbtac's open pit mine. With the loss of this corridor, the marginal corridors to the east and west will increase in importance to wildlife.

**Corridor 7** – Corridor 7 (Figure 16) is a 600 foot wide strip (at its narrowest point) nearly entirely consisting of moderately impacted habitat such as settling basins, stockpiles, and numerous medium-sized roads. This corridor likely has low wildlife due to its narrow, non-linear shape and its close proximity to urban development as well as to the level of disturbance within the corridor. No projects are proposed that will further impact this corridor, though it is reasonable to expect the City of Buhl to expand slightly eastward.

**Corridor 8** – Corridor 8 (Figure 16) is a 560 foot wide strip (at its narrowest point) nestled in between two medium-sized open pit mines. Though narrow, this corridor contains High Quality corridor habitat because it consists mainly of natural habitat not interfered by mining or other development, except for US 169, several other smaller roads and a railroad (as is such with nearly all corridors in this study). The corridor is bottlenecked in between the two pits for a relatively short distance before High Quality corridor widens to one mile across, with Moderate Quality extending significantly beyond that. No new impacts are proposed that would affect this corridor. With the loss of Corridors 5 and 6, these small corridors will be separated from Corridor 4 by an average of 18 miles, which would be a significant impediment for individuals of numerous species that have small home ranges and/or limited dispersal ability, which may lead to a regional effect on populations of some species.

**Corridor 9** – Corridor 9 (Figure 16) consists of one area that is interrupted by numerous small open pits, creating several mini-corridors ranging from 450 to 1,800 feet in width. These corridors are of Moderate Quality due to the predominance of Moderate Impact mining features and land uses within the corridors, plus their complex shapes caused by the pits, which may confuse wildlife, increasing the risk of mortality. In the future condition, the easternmost end of corridor will be lost due to the expansion of Minntac's open pit mining eastward of their existing pit. The westernmost corridor will not be affected by the action, and the next corridor eastward will be diminished in width. The other mini-corridors will become dead-ends into open pit mines

37

**Corridor 10** – Corridor 10 (Figure 17) is a long 17-mile corridor containing High Quality corridor habitat. It is 2,700 feet wide at its narrowest point, and 3.3 miles at its widest (including Moderate Quality corridor habitat) where the corridor joins with contiguous habitat. This corridor is located within a large, natural S-shaped curve in the Iron Formation. It is surrounded to the east and west by several small towns and intersected by associated roads. The length of this corridor may be dangerous for some species of wildlife, because of the increased exposure to human presence on both sides of the corridor. No new impacts are proposed in this corridor, though the surrounding townships will likely expand and diminish the size of this corridor.

**Corridor 11** – Corridor 11 (Figure 17) is a Moderate Quality corridor that is located in between the towns of Gilbert and Biwabik, and surrounds the very small town of McKinley and several small open mine pits, creating several mini-corridors. Corridor widths range from 850 to 2,500 feet. The corridor is nearly completely intersected by Moderate Impact mining and several roads. Some species may use this corridor, but at some level of risk. This Low Value corridor is scheduled to be partially lost through the future mining plans it Mittal Ispat Inland. Two new open pits are proposed that would eliminate the eastern-most mini-corridor. Except for the construction or widening of a haul road, no other projected mining plans are anticipated to affect this corridor.

**Corridor 12** – Corridor 12 (Figure 17) is 1,800 feet wide at its narrowest point, where it is separated by a small open pit, and is located adjacent to the town of Biwabik. It contains High Quality corridor habitat because of the limited High Impact mining activity in the area. It is intersected by several roads associated with the town. The corridor is bounded on the east by a series of lakes and other water bodies, impassable by many non-swimming species. As a result, this corridor is longer in the summer months, forcing wildlife to travel a length of approximately 10 miles before encountering unencumbered habitat. No future mining impacts are known for this corridor, though it is likely that within 30 years, Biwabik will expand eastward, impacting the corridor.

**Corridor 13** – Corridor 13 (Figure 17) is a 4,500 foot wide corridor, at its narrowest, running parallel to Corridor 12. It lies in close proximity to the City of Aurora and the Mesabi Nugget mine site, and is intersected by a few roads. It has a core area of High Quality corridor habitat, which is surrounded by Moderate Quality habitat with Moderate Impact mining features. It is bounded on the west by the same chain of long lakes as Corridor 12, and which similarly limit wildlife movement options. No future mining impacts are proposed for this corridor. There is a possibility of Aurora expanding westward into this corridor.

**Corridor 14** – Corridor 14 (Figure 18) is a Moderate Quality, non-linear corridor located east of the Mesabi Nugget mine site. It is 3,800 feet across in its narrowest point. North of the corridor is impeded by a series of stockpiles. In the future condition, Mesabi Nugget proposes to create additional haul roads and other mine features through this corridor which would further limit, but not destroy, its value for wildlife.

**Corridor 15** – Corridor 15 (Figure 18) is in close proximity to Corridor 14, separated by a large open mine pit. The same series of stockpiles impede this corridor. Haul roads and a smaller paved road runs through the length of the corridor. This corridor is 1,300 feet wide at its narrowest, at the point between two open pit mines. Future plans call for the minor expansion of the westerly open mine pit by Mesabi Nugget. While not directly impacting the entire corridor, its width will be reduced to about 900 feet.

**Corridor 16** – Corridor 16 (Figure 18) is a wide (4,500 feet) and short (1.5 miles) corridor of Moderate Quality due to significant Moderate Impact mining features and the north and south points of the corridor. The northern mining feature is a very large tailings basin owned by Polymet. In the future, this area will continue to be used by Polymet for disposal of tailings. Aside from continued use of the permitted tailings basin, no impacts will be introduced to this corridor.

**Corridor 17** – Corridor 17 (Figure 18) is a 1,200 feet wide strip in between two open pits owned by Northshore mining. It contains High Quality corridor habitat where it is not significantly impeded by mining features. A couple roads and haul roads cross this corridor. Its short length increases its value for wildlife. In the reasonably foreseeable future, this corridor will be lost to the expansion of Northshore's mine pits to join into one large pit.

**Corridor 18** – Corridor 18 (Figure 18) is a 2,800 feet wide corridor occurring near the eastern edge of the Iron Formation. Several smaller roads repeatedly cross this corridor. The corridor follows the path of a river. The presence of several large natural water bodies, along with open mine pits likely direct wildlife movement through this corridor. Plans for this corridor include the expansion of the westerly pit, owned by North Shore Mining. This will reduce the corridor width to approximately 1,100 feet. However, future plans also include the creation of a new highway known as the "Hoyt Lakes to Babbitt Connection Highway" The creation of this highway and right-of-way would significantly lower the value of the remaining corridor.

In summary, of the 18 currently existing corridors, four will likely become completely impassable within the next 30 years as a result of planned mining activities. An additional five corridors will retain some functionality, but will be significantly degraded by future mining plans. Of these, Keetac will not be contributing to the cumulative effects of corridor impacts and losses. Corridor cumulative effects may be greater than estimated here due to other future land uses not covered in this report.

Figure 19 shows the reasonably foreseeable future of remaining wildlife corridors. A total of 14 corridors will be left in the reasonably foreseeable future. As more corridors are lost, wildlife are forced to use increasingly marginal-quality corridors, which may also be partially impacted by future projects. As wildlife are increasingly exposed to mining activity, roads, and urban centers due to the degradation of available corridors, the incidence of wildlife mortality within the corridors is likely to increase. Impacts to corridors in the middle of the Iron Range particularly limit wildlife options, since many species will not be able to migrate around the Iron Range at either end. Wide-ranging mammals such as wolves and lynx are not likely to be affected by these cumulative effects. Birds in many cases will fly over open pits (though many species are naturally averse to flying across large, open areas). The smaller species will be the most heavily impacted by the cumulative effects of corridor impacts and losses. Corridor dwellers and habitat specialists will be sensitive to habitat degradation in corridors scheduled for impacts. Individuals may be unable to migrate to the nearest remaining corridor. Genetic exchange may still occur, albeit more slowly, in species with a contiguous distribution on both sides and around the Iron Range; otherwise, populations north of the Iron Range may become genetically isolated from populations south of the Iron Range. In addition, these cumulative effects to corridors leave fewer options for escape during a catastrophic event, and hinder wildlife geographical shifts that may be necessitated by climate change. Again, however, Keetac is not proposing future mining actions that would impact any existing corridors. Therefore, they will not be contributing to the cumulative effects of corridor impacts and losses.

## 4.4 Target Wildlife

The analyses of past and current cover types and the changes in those types were used to evaluate the cumulative impact of present and future mining activities on both sensitive wildlife species and other more common species. Tables 2, 3 and 4 in Section 3.6 list target species, their land cover preferences and their relative adaptability to a variety of habitat types. Table 11, Change in Preferred Habitat Types for SGCN Species, lists the SGCN target species and summarizes the change in preferred habitat types between predevelopment and current conditions. The implications of shifts in

habitat availability between presettlement and current times vary between habitat specialists, habitat generalists, rare species and common species. These implications are discussed in detail below.

#### 4.4.1 Umbrella Species

#### 4.4.1.1 Black bear (Ursus americanus)

Habitat for black bears is abundant in the study area. Bears can tolerate some anthropogenic disturbance and are regularly sited on or near mine sites. Wildlife corridors are most important to black bears in late summer and early fall. Nevertheless, due to the abundance of suitable foraging and denning habitat on either side of the Iron Range, traversing the Iron Range through one or more of the available wildlife corridors is likely not critical for the acquisition of resources. Dispersal may be necessary for genetic exchange and long-term survival of black bears in the area. Cumulative impacts from ongoing and proposed industrial projects in the study area are not anticipated to appreciably change the type or abundance of bear habitats and resources, and therefore, are not anticipated to appreciably affect bear populations.

#### 4.4.1.2 Moose (Alces alces)

Habitat for moose is common in the study area. Moose can tolerate some anthropogenic disturbance and are regularly sited on or near mine sites. Moose utilization of wildlife corridors would occur during two types of movement – migration and dispersal. Migration occurs seasonally, with individual moose moving between summer and winter ranges. In northern Minnesota, migration distances of 8-21 miles have been observed in moose (Phillips et al 1973). While migration is a repeated pattern of movements between seasonal ranges, dispersal involves individual moose leaving a previously used area to settle another. Dispersal distances vary greatly, and some moose may not disperse at all (Feldhamer et al. 2003). The available wildlife corridors crossing the Iron Range may limit migratory or dispersal routes for moose. However, this limitation is not likely to decrease individual moose reproductive potential, increase mortality or constrain acquisition of resources. This is because of the abundance of suitable habitat for moose on either side of the Iron Range, particularly to the northwest. Dispersal may be necessary for genetic exchange and long-term survival of moose in the area. Cumulative impacts from ongoing and proposed industrial projects in the study area are not anticipated to appreciably change the type or abundance of moose habitats and resources, and therefore, are not anticipated to appreciably affect moose populations.

#### 4.4.1.3 White-tailed deer (Odocoileus virginianus)

Habitat for deer is abundant in the study area. Deer can tolerate some anthropogenic disturbance and are regularly sited on or near mine sites. Land use changes resulting in forest fragmentation and creation of thickets and open space likely benefit deer populations. Deer can greatly affect plant communities, especially when population density is high. Herbaceous plant community composition is altered through intense grazing, and trees may be girdled and killed from winter browsing. Populations may be controlled, in part, by large predators such as wolves. The presence of wolves can therefore, have a trophic cascade effect on vegetation and habitat type and quality.

The wildlife corridors that traverse the Iron Range may limit migration pathways for deer. However, this limitation does not pose a threat to the viability of deer populations in northern Minnesota. The deer population in Minnesota is estimated to be near 1 million individuals (MnDNR 1998b). In 2007, over 250,000 deer were taken by hunters (MnDNR 2008). The abundance of suitable habitat for white-tailed deer on either side of the Iron Range, and tolerance for disturbed landscapes, minimizes any effect of limitations on deer movement across the Range. Cumulative impacts from ongoing and proposed industrial projects in the study area are not anticipated to appreciably change the type or abundance of deer habitats and resources, and therefore, are not anticipated to appreciably affect deer populations.

#### 4.4.2 Habitat Specialist Species

Species discussed below are SGCN species that are considered habitat specialists because they typically utilize three or fewer habitat types. Wood turtle (*Glyptemys insculpta*) and Blanding's turtle (*Emydoidea blandingii*) are state-threatened species, as well as habitat specialists and are discussed individually below with other state-threatened species.

Several species of bird are considered to be habitat specialists and utilize open, herbaceous wetlands and/or shallow aquatic sites. The species include Ruddy Turnstone (*Arenaria interpres*), Dunlin (*Calidris alpina*), White-rumped Sandpiper (*Calidris fuscicollis*), Semipalmated Sandpiper (*Calidris pusilla*), Short-billed Dowitcher (*Limnodromus griseus*), Hudsonian Godwit (*Limosa haemastica*), American Golden-plover (*Pluvialis dominica*), American Avocet (*Recurvirostra americana*), Greater Yellowlegs (*Tringa melanoleuca*), Black Tern (*Chlidonias niger*), Trumpeter Swan (*Cygnus buccinator*), Least Bittern (*Ixobrychus exilis*), Red-necked Grebe (*Podiceps grisegena*), Wilson's Phalarope (*Phalaropus tricolor*), and Forster's Tern (*Sterna forsteri*). An additional group of birds utilize herbaceous wetlands as well as other habitat types such as upland grasslands, shrub wetlands, and conifer swamps. These species include Le Conte's Sparrow (*Ammodramus leconteii*), Yellow Rail (*Coturnicops noveboracensis*), Marbled Godwit (*Limosa fedoa*), Swamp Sparrow (*Melospiza georgiana*), Virginia Rail (*Rallus limicola*), and Golden-winged Warbler (*Vermivora chrysoptera*). Rusty Blackbird (*Euphagus carolinus*) is reported to utilize shrub swamps. Losses of wetland habitat by individual species are likely overestimated in this study due to inconsistency among datasets (the cumulative effects analysis of wetlands estimates historic losses combined wetland types to be around 5 percent; Barr 2008). Although there have been a net loss of wetland habitats in the study area since the time of settlement, wetland and shallow aquatic habitats remain regionally abundant. Additional wetland loss will require in-kind compensatory mitigation, after efforts to avoid or minimize wetland impacts, so dramatic future reductions in habitat are not anticipated. Therefore, negative cumulative effects from industrial projects in the study area are not expected on any of these wetland bird species.

Several bird species occupy upland forest habitats such as aspen, hardwood and conifer forests. These birds include Northern Goshawk (Accipiter gentiles), Red-shouldered Hawk (Buteo lineatus), Black-throated Blue Warbler (Dendroica caerulescens), Whip-poor-will (Caprimulgus vociferous), Wood Thrush (Hylocichla mustelina), and Winter Wren (Troglodytes troglodytes). An additional group of species are considered specialists in upland and wetland conifer forests. These species include Bay-breasted Warbler (Dendroica castanea), Cape May Warbler (Dendroica tigrina), Connecticut Warbler (Oporornis agilis), Black-backed Woodpecker (Picoides arcticus), and Boreal Chickadee (Poecile hudsonica). Upland and wetland forests were historically abundant in the study area, and they remain abundant, although the composition has changed. Overall, there has been a decrease in upland and wetland conifer forests, a decrease in deciduous-conifer forests, and a decrease in older, uneven stands of hardwood, deciduous forests. The abundance of shrub uplands and early successional and even-aged aspen-birch forests has increased. While upland and wetland forests are still abundant, habitat characteristics, and associated resources for wildlife, have likely changed. Compared to historic forests, contemporary forests would have less coarse woody debris and standing snags, fewer masting trees, and fewer conifers. Several bird species may have been negatively affected by historic loss or conversion forests, as suggested by losses greater than 50 percent. Estimates are difficult to make, and the loss of conifer swamp and bog may be overestimated. However, many of these species are found in mixed pine/hardwood or pine forests, which undoubtedly have declined in abundance and distribution from repeated cycles of intensive logging. The species with high losses of habitat include Whip-poor-will, Winter Wren, Bay-breasted Warbler, Cape May Warbler, Connecticut Warbler, Black-backed Woodpecker, and Boreal Chickadee. Cumulative impacts from ongoing and proposed industrial projects in the study area are not anticipated to appreciably change the type or abundance of forest habitats and resources, and therefore, are not anticipated to further appreciably affect forest bird species.

Some bird species utilize developed areas or grasslands as all or a portion of their habitat. These species include Eastern Meadowlark (*Sturnella magna*), Common Nighthawk (*Chordeiles minor*), Brown Thrasher (*Toxostoma rufum*), and Buff-breasted Sandpiper (*Tryngites subruficollis*). The Northern Rough-winged Swallow (*Stelgidopteryx serripennis*) is found in grasslands and along riparian corridors. The Common Loon (*Gavia immer*) forages in deep lakes and nests on the edges of lakes. The habitats of these species has either expanded since the time of settlement or remained stable. Large changes in habitat are not expected as a result of industrial projects. Therefore, no negative cumulative effects are anticipated from loss or alteration of habitat from industrial projects.

The Smooth Green Snake (*Liochlorophis vernalis*) can be found in upland woodland, shrub, and grassy habitats. These habitats remain abundant in the study area. This species primarily eats insects and negative impacts may result in agricultural areas where insecticides are widely used. However, because the study area has limited agriculture and abundant upland habitats, negative cumulative effects on the smooth green snake are not anticipated. It is considered a corridor dweller, but because it lives in relatively open, or only partially closed areas, mine sites may provide habitat and dispersal corridors.

The Eastern Red-backed Salamander (*Plethodon cinereus*) is found in upland forests, where it relies on moist microsites. Leaf litter, rocks and coarse woody debris provide cover. Upland forests are extensive in the study area, although land management may have altered the quality of habitat. Intensive logging may reduce the moisture or duration of moisture in microsites as well as the amount of coarse woody debris. This species is considered to be a corridor dweller and is not expected to undertake long distance dispersal across hostile environments. Because it lacks lungs, it is dependent on moist skin for respiration, and would not be found in dry sites. Although mine sites may include upland forests, the amount of habitat and dispersal corridors for eastern red-backed salamanders is probably extremely limited. Cumulative effects from proposed mining or industrial projects are not expected to negatively affect the species beyond what has already occurred in the study area. Two SGCN mammal species are also considered to be habitat specialists: Smoky Shrew (*Sorex fumeus*) and Northern Bog Lemming (*Synaptomys borealis*). The smoky shrew is found in upland and wetland conifer forests, and the northern bog lemming is found in wetland shrub swamps and conifer forests. As described above for forest birds, the amount and quality of forest habitats have changed, possibly affecting these species. Habitat loss for the smoky shrew since the time of settlement is estimated to be greater than 50 percent. This is also true for the Heather vole (*Phenacomys intermedius*) which is not considered a habitat specialist as defined for this study. Both species utilize mixed pine/deciduous and pine forests, which have been greatly reduced. Cumulative impacts from ongoing and proposed industrial projects in the study area are not anticipated to appreciably change the type or abundance of forest mammal species. The mammal species discussed here are considered to be corridor dwellers with limited capability of long-distance dispersal. Mine activities may have reduced dispersal opportunities, but additional reduction is not anticipated from proposed projects.

## 4.5 Threatened and Endangered Species

#### 4.5.1 Federally Listed Species

#### 4.5.1.1 Gray Wolf

The MnDNR has conducted periodic gray wolf surveys since 1988. These surveys are opportunistic in nature; that is, wolf sightings, or evidence of wolf presence (tracks, scat), were noted by field biologists during the course of their other, daily field activities (Figure 12). The state, and specifically, the Iron Range, has not been systematically surveyed for the presence of wolves. Therefore, the absence of wolf data in an area does not indicate an absence of wolves (Erb 2008). However, the MnDNR wolf survey data is most thorough available. Data are available for surveys conducted in 1988-1989, 1997-1998, 2003-2004, and 2007-2008 (Figure 12).

Wolves are known to regularly occur on the mine site. The forest and brush habitats at the Keetac project site are typical of wolf habitat. Wolf tracks were observed on the mine site in 2000; and calling surveys located wolves south of the mine site in 2004. Because of the territory size, these reports likely represent a single pack.

Mining activities are likely to reduce wolf habitat use around the mine area due to the loss of habitat. However, wolves have been seen near and around the Keetac facility, as well as other mine sites, which is evidence that they tolerate some activity associated with mining. Furthermore, wolves may use mine sites and mine roads as dispersal corridors.

Vehicle traffic associated with mining activities would involve both train and truck traffic. Trains would run between the pellet loading and the main rail line. Haul trucks run on haul roads within the mine pits from active mining and shipping areas to either stockpiles or the primary crusher which is also located in the mine pit. Actively used haul roads within the mine area itself, are unlikely to be used by wolves because of the high level of noise, traffic, and disturbance.

The overall footprint of the mine site and rock stockpiles would remove approximately 1.5 square miles of habitat, or 0.7 to 7.5% of the wolf pack habitat. This reduction in habitat use is not expected to significantly affect the wolf population in the region.

The cumulative effects of industrial projects are not expected to negatively impact the regional wolf population, wolf food resources and dispersal corridors.

#### 4.5.1.2 Canada Lynx

Over three-quarters of lynx records in Minnesota are from the northeastern portion of the State (McKelvey et al. 2000a). Of the 408 sightings reported to the Minnesota Natural Heritage and Nongame Research Program since 2000, 78% were in St. Louis, Lake, and Cook Counties (Figure 13). Approximately 100 lynx have been sighted in St. Louis County since 2000 (MnDNR 2006) and 14 (14%) of these lynx showed evidence of reproductive activity

The proposed project lies outside of the current boundaries of designated lynx critical habitat. Designated critical habitat encompasses much the Arrowhead region, but excludes much of the Iron Range due to historic loss of lynx habitat.

On May 1 and 2, 2008, ENSR International performed a two-day tracking survey and DNA scat analysis which covered a 250-square-mile study area centered on the Keetac Project (ENSR 2008). No sign of lynx was found in the study area, though snowshoe hare, the lynx' main prey species, was observed throughout. In 2007 a similar survey was conducted by ENSR for the Minnesota Steel EIS. The Minnesota Steel project is near the Keetac site and much of that study is directly relevant to Keetac. No lynx or sign of lynx were observed at that time either. Although preferred cover types for the snowshoe hare exist on the Minnesota Steel site (e.g., jack pine, fir-aspen-birch, aspen-birch), the forests there were believed to be too old or too young for high hare densities (Moen et al. 2005). The "2007 Canada Lynx Assessment: Final Report", prepared for Minnesota Steel Industries (MSI) by ENSR Corporation, April 2007 summarizes recent data on the presence and distribution of lynx in the immediate vicinity of the project. The report found that

"The proposed project may affect lynx found in the vicinity of the project site, but the project would not adversely affect lynx populations or their critical habitat. Lynx likely do not reside in the Study Area. However, lynx could travel through the area and it is reasonably foreseeable that mine project activities could impact movements through the area."

In August 2007, the USFWS and the Army Corps of Engineers both concluded in their Biological Opinion letters the proposed Minnesota Steel project, located just east of Keetac near Nashwauk, "may affect, but is not likely to adversely affect" Canada lynx. Both agencies concurred that this region in Minnesota is generally south of core Canada lynx range, though individuals may periodically travel through the area.

A field survey is currently being conducted in areas not previously surveyed in the Minnesota Steel EIS survey. The additional survey work, combined with the Minnesota Steel data (which covered most of a 6-mile radius around the Minnesota Steel project), will be available as part of the Keetac Expansion EIS. As of January 23, 2009 no potential signs or scat have been found during the additional field survey work being conducted for the Keetac EIS. According to the USFWS, lynx territories occurring more than 6 miles from the project site are not likely to be adversely effected by the project.

The Keetac site lies near or within the southernmost extent of lynx habitat, because of the natural transition to other forest communities sub-optimal for its main prey, the snowshoe hare. Lynx occurrences are most likely transient and incidental. The study area, including the Keetac site, likely functions only as a buffer zone to actual lynx habitat. Individuals may pass or enter into the Iron Range during natal dispersal, in search of mates, or seeking to expand territory.

Though highly unlikely, the project may effect an individual lynx, whether directly (e.g. road kill) or indirectly (e.g. further loss of habitat), but neither the Keetac Project Site, nor the western half of the Iron Range Study Area as a whole, appear to be within core lynx habitat. Most of the impacts within the Keetac site involve wetlands or previously-impacted lands, which are generally unsuitable for

lynx. A long history of mining in the project area, as well as the Iron Range Study Area as a whole, long ago altered or destroyed potential lynx habitat. It is not believed that either the Keetac Project or other proposed industrial projects, will have negative cumulative effects on Canada lynx.

#### 4.5.1.3 Bald Eagle

NHIS data indicate 139 eagle nests occurring within the 15-mile of current mining features. Ninetyseven (~70%) of these were active in 2005 (Figure 14). The remaining 42 nests were found to be inactive, undetermined, or not surveyed in 2005. This is the date of the latest comprehensive survey for bald eagles performed by MnDNR, with the next state-wide survey scheduled for 2010 (MnDNR 2005). According to surveyors' notes, many of these nests have been present for up to 15 years and have fluctuated between active and inactive throughout the years. According to these data, bald eagles have tended to congregate towards either end of the Iron Range, with a sparse population in the middle. Eagle populations tend to be controlled by the presence of suitable foraging habitat (Guinn 2004). Both ends of the Iron Range have a significant number of large lakes, while the middle of the Iron Range generally has fewer natural water bodies large enough to support a bald eagle population, substantially fewer than the average bald eagle nesting territory size in Minnesota (10 mile radius, averaging 20 miles apart). This suggests the area may be saturated with bald eagles.

The nearest bald eagle nest to the Project Site, listed in MnDNR's Natural Heritage Information System (NHIS) records, is 2 miles to the west of the southern edge of the tailings basin (Figure 14). In addition, the Keetac Project Site contains an active breeding pair of bald eagles. This pair has not been previously detected by NHIS surveyors. Their nest occurs near the eastern edge of the tailings basin. This is the second nest that the pair has constructed in the near vicinity. Their first nest was constructed years prior within a large snag. In August of 2007, the snag fell, destroying the nest. The breeding pair returned to the area and subsequently built a new nest in another tree 200 feet to the southwest, further into the active tailings basin. It does not appear that activities at the tailings basin disrupt use of the nest. The fact that the nesting pair of bald eagles returned to the same tailings basin to build a new nest after losing their first one, strongly indicates that the pair is habituated to human activity and is not being harmed or harassed by current mining activities. Although an additional volume of tailings basin will be evident as a result of the Expansion, no real change in activity at the tailings basin will be evident as a result of the Expansion. Because future activities in the tailings basin (potential installation of a perimeter berm) will not occur near the new nest site, it is not believed that future mining activities in the vicinity of the nest will adversely affect

the pair. It is unlikely that a second pair will occupy the Keetac Project Site, due to the presence of the resident pair, the general lack of suitable nesting trees, and the sub-optimal foraging opportunities in the area.

Bald eagles may never have been common in the Iron Range, particularly near the Keetac Project Site due to lack of sizeable bodies of water to support their prey base (Guinn 2004). Mine pits that have been reclaimed as open water habitat, including the stocking of fish, may have created bald eagle habitat in the central-portions of the Iron Range. It is possible that due to mining, bald eagle density in the central Iron Range may now actually be higher than would have occurred prior to human settlement. Therefore, it is not believed that future mining within the Iron Range Study Area will have a negative cumulative effect on bald eagles.

#### 4.5.2 State Listed Species

#### 4.5.2.1 Eastern Spotted Skunk (Spilogale putorius)

The NHIS database reports only one occurrence of this species, reported by a trapper, in the Laurentian Mixed Forest Province. The skunk is not known from the immediate vicinity of the Keetac site, nor within the 5-mile buffer study area. An analysis of potential habitats utilized by the eastern spotted skunk suggest that habitat acreage has increased in the study area since presettlement conditions due to land development and increases in grassland, shrubland and upland deciduous forests. This species is considered to be a corridor dweller rather than a corridor user. Due to its ability to live in fragmented habitats among farm sites, it would likely be able to utilize both moderate and high quality dispersal corridors. Edge effects within corridors are unlikely to have negative impacts. Because this species tolerates human disturbance and activities, and is apparently rare in the region, no cumulative effects to the survival and persistence of the species are anticipated as a result of industrial projects.

#### 4.5.2.2 Laurentian Tiger Beetle (Cicindela denikei)

The species has not been reported from the study area, but dozens of sites have been documented in the Laurentian Mixed Forest Province. Despite the lack of documentation in the study area, it is plausible that anthropogenic disturbance in the Iron Range creates appropriate habitat that is relatively open with sandy, gravelly, or rocky substrates. Overall, it is estimated that habitat for this species has increased since presettlement conditions, and open habitat with appropriate substrate has increased dramatically. If the species is present along roads in mine areas, some mortality from vehicles can be expected. However, much of the area that has been disturbed for mining is not part of active mining operations. Available habitat that is not impacted by heavy vehicle traffic is abundant. This species is considered to be a corridor dweller rather than a corridor user. Due to its ability to live in disturbed areas and along roadsides, it may benefit more from moderate dispersal corridors compared to high quality corridors. Edge effects within corridors are unlikely to have negative impacts and may actually be beneficial. Because of the availability of habitat, and lack of reports of this species in the study area, no cumulative effects to the survival and persistence of the species are anticipated as a result of industrial projects.

#### 4.5.2.3 Peregrine Falcon (Falco peregrinus)

Peregrine falcons have been reported nesting on cliff sites along mine pits in the Iron Range. The NHIS database reports nest sites in the study area approximately 3 miles, 24 miles, and 26 miles away from the Keetac site. Numerous additional cliff sites along active or abandoned mine pits could provide nest locations. Since presettlement conditions, open areas have increased in the study area, to the loss of forested areas. These open areas may provide foraging opportunities for the peregrine falcon since the species does not forage in forests. Because of the availability of habitat, and the few reports of this species in the study area, no cumulative effects to the survival and persistence of the species are anticipated as a result of industrial projects.

#### 4.5.2.4 Trumpeter Swan (Cygnus buccinator)

One trumpeter swan nest has been reported in the study area near a forested wetland, approximately 20 miles from the Keetac project site. Herbaceous and open water wetlands are abundant in the study area, likely providing unoccupied sites that could be utilized for foraging and nesting. Because of the availability of habitat, and the few reports of this species in the study area, no cumulative effects to the survival and persistence of the species are anticipated as a result of industrial projects.

#### 4.5.2.5 Wilson's Phalarope (Phalaropus tricolor)

Fourteen reports of the species have been reported in the Laurentian Mixed Forest Province, including documentation of nesting and foraging during the breeding season. Although there are no reports from the study area, herbaceous wetlands such as shallow marshes and wet meadows are abundant in the study area and often occur within wetland complexes that provide both foraging and nesting sites. The species can tolerate some human disturbance, so suitable habitats on mine sites could be occupied. Because of the availability of habitat, and the few reports of this species in the study area, no cumulative effects to the survival and persistence of the species are anticipated as a result of industrial projects.

#### 4.5.2.6 Wood Turtle (*Glyptemys insculpta*)

Wood turtles have been documented in the study area near the Partridge and St. Louis Rivers. Appropriate habitat is abundant in the study area in riparian and wetland ecosystems. Because of the availability of habitat, and absence of direct impacts to habitat, no cumulative effects to the survival and persistence of the species are anticipated as a result of industrial projects. Although this species is considered a corridor dweller, dispersal opportunities are likely abundant along riparian corridors. Long overland dispersal routes are not anticipated to be utilized by the wood turtle, so it is questionable how much historic north-south dispersal occurred across the Iron Range. Current dispersal routes likely coincide with stream and riparian corridors. When turtles travel in uplands for dispersal or nesting, vehicle mortality at road crossings could be high.

#### 4.5.2.7 Blanding's Turtle (Emydoidea blandingii)

Blandings turtles are found in and around shallow lakes, calm water near rivers and streams, and wetland complexes. Appropriate habitat is abundant in the study area in riparian and wetland ecosystems. Because of the abundance of habitat in the study area, no cumulative effects to the survival and persistence of the species are anticipated as a result of industrial projects. Although this species is considered a corridor dweller, dispersal opportunities are likely abundant along riparian corridors. Long overland dispersal routes are not anticipated to be utilized by Blanding's turtle, so it is questionable how much historic north-south dispersal occurred across the Iron Range. Current dispersal routes likely coincide with stream and riparian corridors. When turtles travel in uplands for dispersal or nesting, vehicle mortality at road crossings could be high.

An analysis was conducted of past and present vegetative cover types and their wildlife habitat value along the Iron Range. This analysis was used to determine the contribution of the Keetac Expansion Project to the cumulative effects of past, present and reasonably foreseeable future mining and other large industrial projects on wildlife habitat and on sensitive wildlife species.

There have been notable losses since presettlement of upland forest, especially pine forests, as well as loss of lowland conifer and deciduous forest. Approximately 16% of the Study Area for the analysis is now in some type of developed cover. Analysis of the cumulative impacts of future projects indicates that over three-quarters of those impacts will occur in areas that are developed or in aspen/birch and upland shrub cover. Future habitat losses attributable to mining projects will largely avoid upland and lowland forested habitats.

The Keetac Expansion Project does not contribute to negative cumulative effects on wildlife corridors in the Iron Range. Though several of the remaining wildlife corridors may be become impassable due to projected mining and industrial projects in the reasonably foreseeable future, none of the losses will occur as a result of the Keetac Expansion Project.

The Keetac Expansion Project does not contribute to negative cumulative effects on wildlife habitat in the Iron Range. Wildlife habitat on the Iron Range may be lost to future mining and other industrial projects. However, impacts to wildlife habitat resulting from the Keetac Expansion Project will occur in habitat types that are still well-represented in the Iron Range.

The Keetac Expansion Project does not contribute to negative cumulative effects on the survival or persistence of state or federal threatened or endangered species on the Iron Range. The Project does not contribute to a negative cumulative effect on the survival or persistence of Species of Greatest Conservation Need or umbrella species that may occur on the Iron Range. Analysis of current and projected habitat availability indicates that the Keetac Expansion Project does not contribute to cumulative effects on habitat or mobility for the federally-protected gray wolf, Canada lynx or bald eagle.

- Barr Engineering Co. 2008. *Cumulative Wetland Effect Analysis Keetac Line 1 Expansion Project*. Prepared for U. S. Steel Corporation. Minneapolis, Minnesota.
- Beier, P and S. Loe, C.D. Apps. 2000. Space-use, Demographics, and Topographic Associations of Lynx in the Southern Canadian Rocky Mountains: A Study. Pages 351-371 *in* L.F. Ruggiero, K.B. Aubry, S.W. Buskirk, G.M. Koehler, C.J. Krebs, K.S. McKelvey, and J.R. Squires (eds.). Ecology and Conservation of Lynx in the United States. University Press of Colorado. Boulder, Colorado.
- Bailey, T. N., E. E. Bangs, M. F. Portner, J. C. Malloy, and R. J. McAvinchey. 1986. An Apparent Overexploited Lynx Population on the Kenai Peninsula, Alaska. Journal of Wildlife Management 50:279-290.
- Beier, P and S. Lee. 1992. A checklist for evaluating impacts to wildlife movement corridors. Wildlife Society Bulletin. 20:434-440.
- Brand, C. J., and L. B. Keith. 1979. Lynx Demography during a Snowshoe Hare Decline in Alberta. Journal of Wildlife Management 43(4):827-849.
- Buskirk, S. W., L. F. Ruggiero, K. B. Aubry, D. E. Pearson, J. R. Squires, and K. S. McKelvey.
  2000. Comparative Ecology of Lynx in North America. Pages 397-417 in L.F. Ruggiero, K.B.
  Aubry, S.W. Buskirk, G.M. Koehler, C.J. Krebs, K.S. McKelvey, and J.R. Squires (eds.).
  Ecology and Conservation of Lynx in the United States. University Press of Colorado. Boulder, Colorado.
- Carbyn, L. N., and D. Patriquin. 1983. Observations on Home Range Sizes, Movement, and Social Organization of Lynx, *Lynx canadensis* in Riding Mountain National Park, Manitoba. Canadian Field Naturalist 97:262-267.
- CEQ. 1997. Considering Cumulative Effects Under the National Environmental Policy Act, Executive Summary, p. vi. Council on Environment Quality. January, 1997.
- Emmons & Olivier Resources, Inc. (EOR). 2006. Cumulative Effects Analysis on Wildlife Habitat and Travel Corridors in the Mesabi Iron Range and Arrowhead Regions of Minnesota. Prepared for the Minnesota Department of Natural Resources
- ENSR 2007. 2007 Canada Lynx Assessment: Final Report. Prepared for Minnesota Steel Industries, LLC, Nashwauk, Minnesota. April 2007.
- ENSR. 2008. 2008 Keetac Iron Ore Expansion Project Canada Lynx Assessment, Interim Report.

- Erb, J. and S. Benson. 2004. Distribution and abundance of wolves in Minnesota, 2003-2004. Minnesota Department of Natural Resources, St. Paul.
- Erb, J. 2008. Distribution and abundance of wolves in Minnesota, 2007-2008. Minnesota Department of Natural Resources, St. Paul.
- Feldhamer, G.A., B. C. Thompson and J.A. Chapman. 2003. Wild Mammals of North America: Biology, Management and Conservation. 2nd Edition.
- Guinn, J.E. 2004. Bald Eagle Nest Site selection and productivity relative to habitat and human presences in Minnesota. Ph.D. Dissertation. North Dakota State University, Fargo, North Dakota.
- Harris, R.J. and J.M. Reed. 2002. Behavioral barriers to non-migratory movement of birds. Annales Zoologici Fennici. 39:275-290.
- Heinselman, M.L. 1975. Interpretation of Francis J. Marschner's Map of the Original Vegetation of Minnesota. USDA, USFS, North Central Forest Experiment Station, St. Paul, MN. Available from: MnDNR - Division of Forestry's digitized GIS layer of Marschner's map.
- Klemow, K.M. 2000. Environmental Effects of Mining in the Anthracite Region: Problems and Possible Solutions. Presented to the U. S. House of Representatives Committee on Resources Oversight Hearing on the Abandoned Mine Reclamation Needs of the Pennsylvania Anthracite Fields. The Institute for Environmental Science and Sustainability, Wilkes University, Wilkes-Barre, PA.
- McEuen, A. 1993. The wildlife corridor controversy: a review. Endangered Species Update, 10 (11&12).
- McKelvey, K. S., K. B. Aubry, and Y. K. Ortega. 2000a. History and Distribution of Lynx in the Contiguous United States. Pages 207-264 *in* L.F. Ruggiero, K.B. Aubry, S.W. Buskirk, G.M. Koehler, C.J. Krebs, K.S. McKelvey, and J.R. Squires (eds.). Ecology and Conservation of Lynx in the United States. University Press of Colorado. Boulder, Colorado.
  - \_\_\_\_\_\_, S. W. Buskirk, and C. J. Krebs. 2000b. Theoretical Insights into the Population Viability of Lynx. Pages 21-37 *in* L.F. Ruggiero, K.B. Aubry, S.W. Buskirk, G.M. Koehler, C.J. Krebs, K.S. McKelvey, and J.R. Squires (eds.). Ecology and Conservation of Lynx in the United States. University Press of Colorado. Boulder, Colorado.
  - \_\_\_\_\_, Y. K. Ortega, G. M. Koehler, K. B. Aubry, and J. D. Brittell. 2000c. Canada Lynx Habitat and Topographic use Patterns in North Central Washington: A Reanalysis. Pages 307-336 *in* L.F. Ruggiero, K.B. Aubry, S.W. Buskirk, G.M. Koehler, C.J. Krebs, K.S. McKelvey, and J.R.

Squires (eds.). Ecology and Conservation of Lynx in the United States. University Press of Colorado. Boulder, Colorado.

- Mech, L. D. 1977. Population trend and winter deer consumption in a Minnesota wolf pack. Pp. 55–83 in Proceedings of 1975 Predator Symposium (R. L. Phillips and C. Jonkel, eds.). Montana Forest and Conservation Experiment Station, Missoula, Montana.
- Mehta, S., L.E. Frelich, and M.T. Jones. 2003. Potential future landscape change on the Nashwauk Uplands in northeastern Minnesota: an examination of alternative management scenarios using LANDIS. St. Paul: Minnesota Forest Resources Council Report LT-1203d. 42 pp.
- Minnesota Forest Resources Council (MFRC). 2007. Sustaining Minnesota Forest Resources: Voluntary Site-Level Forest Management Guidelines. Available online: <u>http://www.frc.state.mn.us/FMgdline/Guidebook.html</u> (Site accessed February 5, 2009) Minnesota Forest Resources Council (1999, 2003)
- MnDNR. 2008. Deer hunting: Minnesota DNR. URL: http://www.dnr.state.mn.us/hunting/deer/index.html. Accessed February 5, 2009.
- MnDNR. 2006a. Tomorrow's Habitat for the Wild and Rare: An Action Plan for Minnesota Wildlife, Comprehensive Wildlife Conservation Strategy. Division of Ecological Services, Minnesota
- MnDNR. 2006b. "Canada Lynx siting in Minnesota (March 2000 November 14, 2006)". http://www.dnr.state.mn.us/eco/nhnrp/research/lynx\_sightings.html (accessed January, 2009).
- MnDNR. 1998a. Black Bear: Minnesota DNR. URL: http://www.dnr.state.mn.us/mammals/bears/index.html. Accessed February 5, 2009.
- MnDNR. 1998b. White-tailed Deer: Minnesota DNR. URL: http://www.dnr.state.mn.us/snapshots/mammals/whitetaileddeer.html. Accessed February 5, 2009.
- Mowat, G., K. G. Poole, and M. O'Donoghue. 2000. Ecology of Lynx in Northern Canada and Alaska. Chapter 9 McKelvey, K. S., S. W. Buskirk, and C. J. Krebs. 2000b. Theoretical Insights into the Population Viability of Lynx. Pages 21-37 in L.F. Ruggiero, K.B. Aubry, S.W. Buskirk, G.M. Koehler, C.J. Krebs, K.S. McKelvey, and J.R. Squires (eds.). Ecology and Conservation of Lynx in the United States. University Press of Colorado. Boulder, Colorado.
- Phillips, R.L., W.E. Berg and D.B. Siniff. 1973. Moose movement patterns and range use in northwestern Minnesota. Journal of Wildlife Management. 37:266-78.

- Poole, K. G. 1994. Characteristics of an Unharvested Lynx Population During a Snowshoe Hare Decline. Journal of Wildlife Management 58:608-618.
- Roe, A. N., K. G. Poole, and D. L. May. 1999. A Review of Lynx Behavior and Ecology and its Relation to Ski Area Planning and Management. Unpublished Report, IRIS Environmental Systems. Calgary, Alberta, Canada.
- Slough, B. G., and G. Mowat. 1996. Lynx Population Dynamics in an Untrapped Refugium. Journal of Wildlife Management 60:946-961.
- Staples, W. R. 1995. Lynx and Coyote Diet and Habitat Relationships During a Low Hare Population on the Kenai Peninsula, Alaska. M.S. Thesis. University of Alaska, Fairbanks.
- University of Minnesota, Natural Resources Research Institute. 2007. "Canada lynx in the Great Lakes Region." <u>http://www.nrri.umn.edu/lynx/index.html</u> (accessed January, 2009).
- USDA, National Agricultural Statistics Service, 2007 Minnesota Cropland Data Layer.
- USFWS. 2009a. News Release. "Service Removes Western Great Lakes, Portion of Northern Rocky Mountain Gray Wolf Populations from Endangered Species List. Available online: <u>http://www.fws.gov/midwest/News/Release09-04.html</u> (Site accessed January 28, 2009).
- USFWS. 2009b. News Release. "News, Information, and Recovery Status Reports". Available online: <u>http://www.fws.gov/mountain-prairie/species/mammals/wolf/</u> (Site accessed January 28, 2009).
- Ward, R. P. M., and C. J. Krebs. 1985. Behavioural Responses of Lynx to Declining Snowshoe Hare Abundance. Canadian Journal of Zoology 63:2817-2824.

Tables

# Table 1. Summary Crosswalk: Presettlement to Current Vegetation Cover Crosswalk with CWCS Level 2 Types for Wildlife Utilization

|  | 20 | ver 2 Types for wildlife Utilizatio                               |   | Current Conditions              |
|--|----|---|---|---------------------------------|
| CWCS Loval 2 Vagatation                              |    | Dradovalanmant Landaavar <sup>1</sup>                             |   | Landcover <sup>2</sup>          |
| CWCS Level 2 Vegetation<br>Forest - Upland Deciduous |    | Predevelopment Landcover <sup>1</sup><br>Aspen-Birch (trending to |   |                                 |
| (Aspen)  | =  | Conifers)   | _ | Aspan/M/bita Birah              |
| Forest - Upland Deciduous                            | =  | Big Woods - Hardwoods (oak,                                       | = | Aspen/White Birch               |
| (Hardwood)   |    | -   |   | Lipland Daviduqua Earaat        |
| Forest - Upland Deciduous                            | =  | maple, basswood, hickory)<br>Mixed Hardwood and Pine              | = | Upland Deciduous Forest         |
|  |    |   |   |                                 |
| (Hardwood) and Upland Forest                         |    | (Maple, White Pine, Basswood,                                     |   | Linland Conifer Desiduous mix   |
| Conifer  | =  | etc)<br>White Pine & Mixed White Pine                             | = | Upland Conifer-Deciduous mix    |
| Favort, Unland Carifor                               |    |   |   | Unloyed Operitory Formet, Direc |
| Forest - Upland Conifer                              | =  | and Red Pine  | = | Upland Conifer Forest, Pine     |
|  |    | Look Ding Demons and Openings                                     |   | Linland Chrub                   |
| Shrub/Woodland - Upland                              | =  | Jack Pine Barrens and Openings                                    | = | Upland Shrub                    |
| Lake - Deep; Lake - Shallow;                         |    |   |   |                                 |
| River - Headwater to Large; River                    |    | Circ 39 Type 5, Circ39 = 90,                                      |   |                                 |
| - Very Large   | =  | Lakes   | = | Aquatic                         |
| Wetland - Nonforest                                  | =  | Circ39 Types 1-4 & Wet Prairie                                    | = | Marsh                           |
|  |    |   |   |                                 |
|  |    | Circ 39 Type 7 & River Bottom                                     |   | Lowland Conifer-Deciduous mix,  |
| Forest - Lowland Deciduous                           | =  | Forest  | = | Lowland Deciduous Forest        |
|  |    | Circ39 Type 8 & Conifer Bogs                                      |   |                                 |
| Forest - Lowland Conifer                             | =  | and Swamps  | = | Lowland Conifer Forest          |
| Shrub - Lowland                                      | =  | Circ39 Type 6   |   | Lowland Shrub                   |
|  |    | No Similar Presettlement Cover                                    |   | 20' buffer of MnDOT Railroads - |
| Developed  | =  | Class   | = | Moderate Impact                 |
|  |    | No Similar Presettlement Cover                                    |   | 2007 DNR Mine Feature           |
| Developed  | =  | Class   | = | Shapefile - High Impact         |
|  |    | No Similar Presettlement Cover                                    |   | 2007 DNR Mine Feature           |
| Developed  | =  | Class   | = | Shapefile - Moderate Impact     |
|  |    | No Similar Presettlement Cover                                    |   |                                 |
| Cropland   | =  | Class   | = | Cropland                        |
|  |    | No Similar Presettlement Cover                                    |   |                                 |
| Developed  | =  | Class   | = | Developed                       |
|  |    | No Similar Presettlement Cover                                    |   |                                 |
| Surrogate Grassland                                  | =  | Class   | = | Grassland                       |
|  |    | No Similar Presettlement Cover                                    |   |                                 |
| No Similar CWCS Level 2 Class                        | =  | Class   | = | Non-Vegetated                   |
|  |    | No Similar Presettlement Cover                                    |   | USGS NLCD 2001 - Barren         |
| No Similar CWCS Level 2 Class                        | =  | Class   | = | Land (Rock/Sand/Clay)           |
|  |    | No Similar Presettlement Cover                                    |   | USGS NLCD 2001 - Developed      |
| Developed  | =  | Class   | = | High Intensity                  |
|  |    | No Similar Presettlement Cover                                    |   | USGS NLCD 2001 - Developed      |
| Developed  | =  | Class   | = | Low Intensity                   |
|  |    | No Similar Presettlement Cover                                    |   | USGS NLCD 2001 - Developed      |
| Developed  | =  | Class   | = | Medium Intensity                |
|  |    | No Similar Presettlement Cover                                    |   | USGS NLCD 2001 - Developed      |
| Developed  | =  | Class   | = | Open Space                      |
| Bevelopeu  | -  | 01000   | _ | opon opaco                      |

<sup>1</sup> Predevelopment Cover Types derived from Marschner/PLS data and NWI (see Methods)

<sup>2</sup> Current Condition Cover Types derived from USGS NLCD 2001 for developed cover and GAP Landcover data for Natural/Non-developed areas (see Methods)

## Table 2. List of Target Wildlife Species in Study Area

| Class          | Scientific Name                                   | Common Name                                | Corridor User or Dweller |
|----------------|---|--|--------------------------|
| Amphibians     | Hemidactylium scutatum +                          | Four-toed Salamander +                     | Dweller                  |
| Amphibians     | Plethodon cinereus                                | Eastern Red-backed Salamander              | Dweller                  |
| Birds          | Accipiter gentilis                                | Northern Goshawk                           | User                     |
| Birds          | Aegolius funereus                                 | Boreal Owl                                 | User                     |
| Birds          | Ammodramus leconteii                              | Le Conte's Sparrow                         | User                     |
| Birds          | Ammodramus nelsoni +                              | Nelson's Sharp-tailed Sparrow +            | User                     |
| Birds          | Anas rubripes                                     | American Black Duck                        | User                     |
| Birds          | Arenaria interpres                                | Ruddy Turnstone                            | User                     |
| Birds          | Asio flammeus +                                   | Short-eared Owl +                          | User                     |
| Birds          | Bartramia longicauda                              | Upland Sandpiper                           | User                     |
| Birds          | Botaurus lentiginosus                             | American Bittern                           | User                     |
| Birds          | Buteo lineatus +                                  | Red-shouldered Hawk +                      | User                     |
| Birds          | Calidris alpina                                   | Dunlin                                     | User                     |
| Birds          | Calidris fuscicollis                              | White-rumped Sandpiper                     | User                     |
| Birds          | Calidris pusilla                                  | Semipalmated Sandpiper                     | User                     |
| Birds          | Caprimulgus vociferus                             | Whip-poor-will                             | User                     |
| Birds          | Catharus fuscescens                               | Veery                                      | User                     |
| Birds          | Chlidonias niger                                  | Black Tern                                 | User                     |
| Birds          | Chordeiles minor                                  | Common Nighthawk                           | User                     |
| Birds          | Circus cyaneus                                    | Northern Harrier                           | User                     |
| Birds          | Cistothorus palustris                             | Marsh Wren                                 | User                     |
| Birds          | Cistothorus platensis                             | Sedge Wren                                 | User                     |
| Birds          | Coccyzus erythropthalmus                          | Black-billed Cuckoo                        | User                     |
| Birds          | Contopus cooperi                                  | Olive-sided Flycatcher                     | User                     |
| Birds          | Contopus virens                                   | Eastern Wood-pewee                         |                          |
| Birds          | Contopus virens<br>Coturnicops noveboracensis +   | Yellow Rail +                              | User<br>User             |
| Birds          | Cygnus buccinator ++                              | Trumpeter Swan ++                          | User                     |
| Birds          | Dendroica caerulescens                            | Black-throated Blue Warbler                |                          |
| Birds          | Dendroica caerurescens<br>Dendroica castanea      | Bay-breasted Warbler                       | User<br>User             |
| Birds          | Dendroica tigrina                                 | Cape May Warbler                           | User                     |
| Birds          | 5   | Bobolink                                   |                          |
| Birds          | Dolichonyx oryzivorus<br>Empidonax minimus        |  | User                     |
| Birds          | Euphagus carolinus                                | Least Flycatcher<br>Rusty Blackbird        | User                     |
| Birds          | Falcipennis canadensis                            | Spruce Grouse                              | User                     |
| Birds          | Falco peregrinus ++                               | Peregrine Falcon ++                        | User                     |
|                | Gavia immer                                       | Common Loon                                | User                     |
| Birds<br>Birds | Haliaeetus leucocephalus +                        |  | User                     |
| Birds          |   | Bald Eagle +<br>Wood Thrush                | User                     |
| Birds          | Hylocichla mustelina                              | Least Bittern                              | User                     |
|                | Ixobrychus exilis                                 |  | User                     |
| Birds<br>Birds | Limnodromus griseus<br>Limosa fedoa +             | Short-billed Dowitcher<br>Marbled Godwit + | User                     |
| Birds          | Limosa ledoa +<br>Limosa haemastica               | Hudsonian Godwit                           | User<br>User             |
| Birds          |   | Red-headed Woodpecker                      |                          |
| Birds          | Melanerpes erythrocephalus<br>Melospiza georgiana | -  | User                     |
| Birds          | Oporornis agilis                                  | Swamp Sparrow<br>Connecticut Warbler       | User                     |
|                | Phalaropus tricolor ++                            | Wilson's Phalarope ++                      | User<br>User             |
| Birds<br>Birds | Phalaropus tricolor ++<br>Pheucticus ludovicianus | Rose-breasted Grosbeak                     | User<br>User             |
| Birds          | Prieucticus iudoviciarius<br>Picoides arcticus    | Black-backed Woodpecker                    |                          |
|                |   |  | User                     |
| Birds          | Pluvialis dominica                                | American Golden-plover<br>Red-necked Grebe | User                     |
| Birds<br>Birds | Podiceps grisegena<br>Poecile hudsonica           | Boreal Chickadee                           | User                     |
|                | Rallus limicola                                   |  | User                     |
| Birds          |   | Virginia Rail                              | User                     |
| Birds          | Recurvirostra americana                           | American Avocet                            | User                     |
| Birds          | Scolopax minor                                    | American Woodcock                          | User                     |
| Birds          | Seiurus aurocapillus                              | Ovenbird                                   | User                     |
| Birds          | Sphyrapicus varius                                | Yellow-bellied Sapsucker                   | User                     |
| Birds          | Stelgidopteryx serripennis                        | Northern Rough-winged Swallow              | User                     |
| Birds          | Sterna forsteri +                                 | Forster's Tern +                           | User                     |

| Class    | Scientific Name                  | Common Name                | Corridor User or Dweller |
|----------|----------------------------------|----------------------------|--------------------------|
| Birds    | Sturnella magna                  | Eastern Meadowlark         | User                     |
| Birds    | Toxostoma rufum                  | Brown Thrasher             | User                     |
| Birds    | Tringa melanoleuca               | Greater Yellowlegs         | User                     |
| Birds    | Troglodytes troglodytes          | Winter Wren                | User                     |
| Birds    | Tryngites subruficollis          | Buff-breasted Sandpiper    | User                     |
| Birds    | Tympanuchus phasianellus         | Sharp-tailed Grouse        | User                     |
| Birds    | Vermivora chrysoptera            | Golden-winged Warbler      | User                     |
| Birds    | Wilsonia canadensis              | Canada Warbler             | User                     |
| Birds    | Zonotrichia albicollis           | White-throated Sparrow     | User                     |
| Fishes   | Acipenser fulvescens +           | Lake Sturgeon +            | N/A                      |
| Fishes   | Coregonus nipigon                | Nipigon cisco              | N/A                      |
| Fishes   | Coregonus zenithicus +           | Shortjaw Cisco +           | N/A                      |
| Fishes   | Cottus ricei                     | Spoonhead sculpin          | N/A                      |
| Fishes   | Couesius plumbeus                | Lake Chub                  | N/A                      |
| Fishes   | Etheostoma microperca +          | Least Darter +             | N/A                      |
| Fishes   | Lepomis megalotis                | Longear Sunfish            | N/A                      |
| Fishes   | Notropis anogenus +              | Pugnose Shiner +           | N/A                      |
| Insects  | Cicindela denikei ++             | Laurentian Tiger Beetle ++ | Dweller                  |
| Insects  | Epidemia epixanthe michiganensis | Bog Copper                 | Dweller                  |
| Insects  | Erebia disa mancinus +           | Disa Alpine +              | Dweller                  |
| Insects  | Hesperia leonardus leonardus +   | Leonard's Skipper +        | Dweller                  |
| Insects  | Lycaeides idas nabokovi +        | Nabokov's Blue +           | Dweller                  |
| Insects  | Oeneis macounii                  | Macoun's Arctic            | Dweller                  |
| Insects  | Phyciodes batesii                | Tawny Crescent             | Dweller                  |
| Insects  | Polycentropus milaca +           | A Caddisfly +              | Dweller                  |
| Insects  | Pyrgus centaureae freija +       | Grizzled Skipper +         | Dweller                  |
| Insects  | Setodes guttatus +               | A Caddisfly +              | Dweller                  |
| Mammals  | Canis lupus +                    | Gray Wolf +                | User                     |
| Mammals  | Lynx canadensis                  | Canada lynx                | User                     |
| Mammals  | Microtus chrotorrhinus           | Rock Vole                  | Dweller                  |
| Mammals  | Myotis septentrionalis +         | Northern Myotis +          | User                     |
| Mammals  | Phenacomys intermedius +         | Heather Vole +             | Dweller                  |
| Mammals  | Sorex fumeus +                   | Smoky Shrew +              | Dweller                  |
| Mammals  | Spermophilus franklinii          | Franklin's Ground Squirrel | Dweller                  |
| Mammals  | Spilogale putorius ++            | Eastern Spotted Skunk ++   | Dweller                  |
| Mammals  | Synaptomys borealis +            | Northern Bog Lemming +     | Dweller                  |
| Mammals  | Taxidea taxus                    | American Badger            | User                     |
| Reptiles | Chelydra serpentina              | Common Snapping Turtle     | Dweller                  |
| Reptiles | Emydoidea blandingii ++          | Blanding's Turtle ++       | Dweller                  |
| Reptiles | Liochlorophis vernalis           | Smooth Green Snake         | Dweller                  |
| Spiders  | Marpissa grata +                 | A Jumping Spider +         | Dweller                  |

Table 2. List of Target Wildlife Species in Study Area

SGCN "Headwaters to Large River" Species (No NLCD 2001landcover representation)

| Fishes   | Ichthyomyzon fossor +   | Northern Brook Lamprey +        | N/A     |
|----------|-------------------------|---------------------------------|---------|
| Fishes   | Moxostoma valenciennesi | Greater Redhorse                | N/A     |
| Insects  | Caraclea vertreesi +    | Vertree's Ceraclean Caddisfly + | Dweller |
| Insects  | Oxyethira ecornuta +    | A Caddisfly +                   | Dweller |
| Insects  | Oxyethira itascae +     | A Caddisfly +                   | Dweller |
| Molluscs | Lasmigona compressa +   | Creek Heelsplitter +            | N/A     |
| Molluscs | Ligumia recta +         | Black Sandshell +               | N/A     |
| Reptiles | Clemmys insculpta ++    | Wood Turtle ++                  | Dweller |

+ State-Listed Species of Special Concern

++ State-Listed Threatened Species

| CWCS Level 2 Vegetation | Class    | Scientific Name          | Common Name            |
|-------------------------|----------|--------------------------|------------------------|
|                         | Birds    | Gavia immer              | Common Loon            |
|                         | Dirds    | Haliaeetus leucocephalus | Bald Eagle             |
| ſ                       |          | Acipenser fulvescens     | Lake Sturgeon          |
|                         |          | Coregonus nipigon        | Nipigon cisco          |
|                         |          | Coregonus zenithicus     | Shortjaw Cisco         |
|                         | Fishes   | Cottus ricei             | Spoonhead sculpin      |
| Lake- Deep              | FISHES   | Couesius plumbeus        | Lake Chub              |
|                         |          | Etheostoma microperca    | Least Darter           |
|                         |          | Lepomis megalotis        | Longear Sunfish        |
|                         |          | Notropis anogenus        | Pugnose Shiner         |
| ſ                       | Insects  | Polycentropus milaca     | A Caddisfly            |
|                         |          | Setodes guttatus         | A Caddisfly            |
|                         | Reptiles | Chelydra serpentina      | Common Snapping Turtle |
|                         |          |                          |                        |
|                         |          | Anas rubripes            | American Black Duck    |
|                         |          | Chlidonias niger         | Black Tern             |
|                         |          | Cistothorus palustris    | Marsh Wren             |
|                         |          | Cygnus buccinator        | Trumpeter Swan         |
|                         | Divide   | Falco peregrinus         | Peregrine Falcon       |
| Laka Challow            | Birds    | Ixobrychus exilis        | Least Bittern          |
| Lake- Shallow           |          | Phalaropus tricolor      | Wilson's Phalarope     |
|                         |          | Podiceps grisegena       | Red-necked Grebe       |
|                         |          | Rallus limicola          | Virginia Rail          |
|                         |          | Sterna forsteri          | Forster's Tern         |
| ſ                       | Destiles | Chelydra serpentina      | Common Snapping Turtle |
|                         | Reptiles | Emydoidea blandingii     | Blanding's Turtle      |

|                              |  | Couesius plumbeus       | Lake Chub              |
|------------------------------|--|-------------------------|------------------------|
|                              |  | Etheostoma microperca   | Least Darter           |
|                              | Fishes   | Ichthyomyzon fossor     | Northern Brook Lamprey |
|                              | FISHES   | Lepomis megalotis       | Longear Sunfish        |
|                              |  | Moxostoma valenciennesi | Greater Redhorse       |
|                              |  | Notropis anogenus       | Pugnose Shiner         |
| Rivers - Headwaters to Large | Insects Caraclea vertreesi<br>Oxyethira ecornuta |                         | Vertree's Ceraclean    |
|                              |  | Caraclea vertreesi      | Caddisfly              |
|                              |  | Oxyethira ecornuta      | A Caddisfly            |
|                              |  | Oxyethira itascae       | A Caddisfly            |
|                              | Molluscs   | Lasmigona compressa     | Creek Heelsplitter     |
|                              | wolluses   | Ligumia recta           | Black Sandshell        |
|                              | Reptiles   | Clemmys insculpta       | Wood Turtle            |

|                     | Fishes   | Acipenser fulvescens       | Lake Sturgeon          |
|---------------------|----------|----------------------------|------------------------|
|                     |          | Falco peregrinus           | Peregrine Falcon       |
|                     | Birds    | Haliaeetus leucocephalus   | Bald Eagle             |
|                     | Dirus    |                            | Northern Rough-winged  |
| Rivers -Very Large  |          | Stelgidopteryx serripennis | Swallow                |
| Tilvers -very Large | Insects  |                            | Vertree's Ceraclean    |
|                     | 1156015  | Caraclea vertreesi         | Caddisfly              |
|                     | Molluscs | Ligumia recta              | Black Sandshell        |
|                     | Reptiles | Chelydra serpentina        | Common Snapping Turtle |
|                     | reptiles | Emydoidea blandingii       | Blanding's Turtle      |

| CWCS Level 2 Vegetation  | Class      | Scientific Name            | Common Name                      |
|--------------------------|------------|----------------------------|----------------------------------|
|                          |            | Hemidactylium scutatum     | Four-toed Salamander             |
|                          | Amphibians | Plethodon cinereus         | Eastern Red-backed<br>Salamander |
|                          |            | Accipiter gentilis         | Northern Goshawk                 |
|                          |            | Aegolius funereus          | Boreal Owl                       |
|                          |            | Anas rubripes              | American Black Duck              |
|                          |            | Buteo lineatus             | Red-shouldered Hawk              |
|                          |            | Catharus fuscescens        | Veery                            |
|                          |            | Coccyzus erythropthalmus   | Black-billed Cuckoo              |
|                          |            | Contopus virens            | Eastern Wood-pewee               |
|                          |            | Dendroica caerulescens     | Black-throated Blue Warbler      |
|                          |            | Empidonax minimus          | Least Flycatcher                 |
|                          | Birds      | Haliaeetus leucocephalus   | Bald Eagle                       |
| Forest- Upland Deciduous |            | Hylocichla mustelina       | Wood Thrush                      |
| (Aspen)                  |            | Melanerpes erythrocephalus | Red-headed Woodpecker            |
|                          |            | Pheucticus ludovicianus    | Rose-breasted Grosbeak           |
|                          |            | Scolopax minor             | American Woodcock                |
|                          |            | Seiurus aurocapillus       | Ovenbird                         |
|                          |            | Sphyrapicus varius         | Yellow-bellied Sapsucker         |
|                          |            | Vermivora chrysoptera      | Golden-winged Warbler            |
|                          |            | Wilsonia canadensis        | Canada Warbler                   |
|                          |            | Zonotrichia albicollis     | White-throated Sparrow           |
|                          | Insects    | Cicindela denikei          | A Tiger Beetle                   |
|                          |            | Canis lupus                | Gray Wolf                        |
|                          |            | Lynx canadensis            | Canada lynx                      |
|                          | Mammals    | Microtus chrotorrhinus     | Rock Vole                        |
|                          |            | Myotis septentrionalis     | Northern Myotis                  |
|                          |            | Spilogale putorius         | Eastern Spotted Skunk            |

|  |            | Hemidactylium scutatum     | Four-toed Salamander        |
|--|------------|----------------------------|-----------------------------|
|  | Amphibians |                            | Eastern Red-backed          |
|  |            | Plethodon cinereus         | Salamander                  |
|  |            | Accipiter gentilis         | Northern Goshawk            |
|  |            | Anas rubripes              | American Black Duck         |
|  |            | Buteo lineatus             | Red-shouldered Hawk         |
|  |            | Caprimulgus vociferus      | Whip-poor-will              |
|  |            | Catharus fuscescens        | Veery                       |
|  |            | Coccyzus erythropthalmus   | Black-billed Cuckoo         |
|  |            | Contopus virens            | Eastern Wood-pewee          |
|  |            | Dendroica caerulescens     | Black-throated Blue Warbler |
| Forest Unland Desiduous                | Birds      | Empidonax minimus          | Least Flycatcher            |
| Forest- Upland Deciduous<br>(Hardwood) |            | Haliaeetus leucocephalus   | Bald Eagle                  |
| (Haldwood)                             |            | Hylocichla mustelina       | Wood Thrush                 |
|  |            | Melanerpes erythrocephalus | Red-headed Woodpecker       |
|  |            | Pheucticus Iudovicianus    | Rose-breasted Grosbeak      |
|  |            | Seiurus aurocapillus       | Ovenbird                    |
|  |            | Sphyrapicus varius         | Yellow-bellied Sapsucker    |
|  |            | Wilsonia canadensis        | Canada Warbler              |
|  |            | Zonotrichia albicollis     | White-throated Sparrow      |
|  |            | Canis lupus                | Gray Wolf                   |
|  |            | Lynx canadensis            | Canada lynx                 |
|  | Mammals    | Myotis septentrionalis     | Northern Myotis             |
|  |            | Spilogale putorius         | Eastern Spotted Skunk       |
|  |            | Taxidea taxus              | American Badger             |

| CWCS Level 2 Vegetation | Class      | Scientific Name          | Common Name                      |
|-------------------------|------------|--------------------------|----------------------------------|
|                         |            | Hemidactylium scutatum   | Four-toed Salamander             |
|                         | Amphibians | Plethodon cinereus       | Eastern Red-backed<br>Salamander |
|                         |            | Accipiter gentilis       | Northern Goshawk                 |
|                         |            | Aegolius funereus        | Boreal Owl                       |
|                         |            | Anas rubripes            | American Black Duck              |
|                         |            | Caprimulgus vociferus    | Whip-poor-will                   |
|                         |            | Catharus fuscescens      | Veery                            |
|                         |            | Coccyzus erythropthalmus | Black-billed Cuckoo              |
|                         |            | Contopus cooperi         | Olive-sided Flycatcher           |
|                         |            | Contopus virens          | Eastern Wood-pewee               |
|                         |            | Dendroica caerulescens   | Black-throated Blue Warbler      |
|                         |            | Dendroica castanea       | Bay-breasted Warbler             |
|                         |            | Dendroica tigrina        | Cape May Warbler                 |
|                         | Birds      | Empidonax minimus        | Least Flycatcher                 |
|                         |            | Falcipennis canadensis   | Spruce Grouse                    |
|                         |            | Haliaeetus leucocephalus | Bald Eagle                       |
|                         |            | Hylocichla mustelina     | Wood Thrush                      |
| Forest - Upland Conifer |            | Oporornis agilis         | Connecticut Warbler              |
| Porest - Opland Conlier |            | Pheucticus ludovicianus  | Rose-breasted Grosbeak           |
|                         |            | Picoides arcticus        | Black-backed Woodpecker          |
|                         |            | Poecile hudsonica        | Boreal Chickadee                 |
|                         |            | Seiurus aurocapillus     | Ovenbird                         |
|                         |            | Sphyrapicus varius       | Yellow-bellied Sapsucker         |
|                         |            | Troglodytes troglodytes  | Winter Wren                      |
|                         |            | Wilsonia canadensis      | Canada Warbler                   |
|                         |            | Zonotrichia albicollis   | White-throated Sparrow           |
|                         |            | Cicindela denikei        | A Tiger Beetle                   |
|                         | Insects    | Lycaeides idas nabokovi  | Nabokov's Blue                   |
|                         | insects    | Oeneis macounii          | Macoun's Arctic                  |
|                         |            | Phyciodes batesii        | Tawny Crescent                   |
|                         |            | Canis lupus              | Gray Wolf                        |
|                         |            | Lynx canadensis          | Canada lynx                      |
|                         |            | Microtus chrotorrhinus   | Rock Vole                        |
|                         | Mammals    | Myotis septentrionalis   | Northern Myotis                  |
|                         |            | Phenacomys intermedius   | Heather Vole                     |
|                         |            | Sorex fumeus             | Smoky Shrew                      |

Taxidea taxus

American Badger

| Table 3. Target Wildlife By Presettlement Land Cover Type |
|---|

| CWCS Level 2 Vegetation   | Class   | Scientific Name                             | Common Name                      |
|---------------------------|---------|---|----------------------------------|
|                           |         | Aegolius funereus                           | Boreal Owl                       |
|                           |         | Ammodramus nelsoni                          | Nelson's Sharp-tailed<br>Sparrow |
|                           |         | Anas rubripes                               | American Black Duck              |
|                           |         | Asio flammeus                               | Short-eared Owl                  |
|                           |         | Botaurus lentiginosus                       | American Bittern                 |
|                           |         | Catharus fuscescens                         | Veery                            |
|                           |         | Circus cyaneus Northern Harrier             |                                  |
|                           |         | Cistothorus palustris                       | Marsh Wren                       |
|                           |         | Cistothorus platensis Sedge Wren            |                                  |
|                           |         | Contopus cooperi                            | Olive-sided Flycatcher           |
|                           |         | Coturnicops noveboracensis                  | Yellow Rail                      |
|                           | Birds   | Dendroica castanea                          | Bay-breasted Warbler             |
|                           |         | Dendroica tigrina                           | Cape May Warbler                 |
|                           |         | Falcipennis canadensis                      | Spruce Grouse                    |
|                           |         | Falco peregrinus                            | Peregrine Falcon                 |
| Forest- Lowland Conifer   |         | Melospiza georgiana                         | Swamp Sparrow                    |
|                           |         | Oporornis agilis                            | Connecticut Warbler              |
|                           |         | Picoides arcticus                           | Black-backed Woodpecker          |
|                           |         | Poecile hudsonica                           | Boreal Chickadee                 |
|                           |         | Troglodytes troglodytes                     | Winter Wren                      |
|                           |         | Vermivora chrysoptera                       | Golden-winged Warbler            |
|                           |         | Wilsonia canadensis                         | Canada Warbler                   |
|                           |         | Zonotrichia albicollis White-throated Sparr |                                  |
|                           |         | Epidemia epixanthe                          |                                  |
|                           | Insects | michiganensis                               | Bog Copper                       |
|                           |         | Erebia disa mancinus                        | Disa Alpine                      |
| ŀ                         |         | Canis lupus                                 | Gray Wolf                        |
|                           |         | Lynx canadensis                             | Canada lynx                      |
|                           |         | Myotis septentrionalis                      | Northern Myotis                  |
|                           | Mammals | Phenacomys intermedius                      | Heather Vole                     |
|                           |         | Sorex fumeus                                | Smoky Shrew                      |
|                           |         | Synaptomys borealis                         | Northern Bog Lemming             |
|                           |         | Anas rubripes                               | American Black Duck              |
|                           |         | Buteo lineatus                              | Red-shouldered Hawk              |
|                           |         | Catharus fuscescens                         | Veery                            |
|                           |         | Coccyzus erythropthalmus                    | Black-billed Cuckoo              |
|                           |         | Contopus virens                             | Eastern Wood-pewee               |
|                           |         | Empidonax minimus                           | Least Flycatcher                 |
|                           | Birds   | ,<br>Haliaeetus leucocephalus               | Bald Eagle                       |
|                           |         | Melanerpes erythrocephalus                  | Red-headed Woodpecker            |
| Forest- Lowland Deciduous |         | Pheucticus Iudovicianus                     | Rose-breasted Grosbeak           |
|                           |         | Seiurus aurocapillus                        | Ovenbird                         |
|                           |         | Sphyrapicus varius                          | Yellow-bellied Sapsucker         |
|                           |         | Troglodytes troglodytes                     | Winter Wren                      |
|                           |         | Zonotrichia albicollis                      | White-throated Sparrow           |
| ſ                         |         | Lynx canadensis                             | Canada lynx                      |
|                           | Mammala | Microtus chrotorrhinus                      | Rock Vole                        |
|                           | Mammals | Myotis septentrionalis                      | Northern Myotis                  |
|                           |         | Spilogale putorius                          | Eastern Spotted Skunk            |

| CWCS Level 2 Vegetation | Class    | Scientific Name            | Common Name                      |
|-------------------------|----------|----------------------------|----------------------------------|
|                         |          | Ammodramus leconteii       | Le Conte's Sparrow               |
|                         |          | Ammodramus nelsoni         | Nelson's Sharp-tailed<br>Sparrow |
|                         |          | Anas rubripes              | American Black Duck              |
|                         |          | Arenaria interpres         | Ruddy Turnstone                  |
|                         |          | Asio flammeus              | Short-eared Owl                  |
|                         |          | Bartramia longicauda       | Upland Sandpiper                 |
|                         |          | Botaurus lentiginosus      | American Bittern                 |
|                         |          | Calidris alpina            | Dunlin                           |
|                         |          | Calidris fuscicollis       | White-rumped Sandpiper           |
|                         |          | Calidris pusilla           | Semipalmated Sandpiper           |
|                         |          | Chlidonias niger           | Black Tern                       |
|                         |          | Circus cyaneus             | Northern Harrier                 |
|                         |          | Cistothorus palustris      | Marsh Wren                       |
|                         |          | Cistothorus platensis      | Sedge Wren                       |
|                         | Birds    | Coturnicops noveboracensis | Yellow Rail                      |
|                         | Birds    | Cygnus buccinator          | Trumpeter Swan                   |
|                         |          | Dolichonyx oryzivorus      | Bobolink                         |
|                         |          | Falco peregrinus           | Peregrine Falcon                 |
| Wetland- Non-forest     |          | Ixobrychus exilis          | Least Bittern                    |
|                         |          | Limnodromus griseus        | Short-billed Dowitcher           |
|                         |          | Limosa fedoa               | Marbled Godwit                   |
|                         |          | Limosa haemastica          | Hudsonian Godwit                 |
|                         |          | Melospiza georgiana        | Swamp Sparrow                    |
|                         |          | Phalaropus tricolor        | Wilson's Phalarope               |
|                         |          | Pluvialis dominica         | American Golden-plover           |
|                         |          | Podiceps grisegena         | Red-necked Grebe                 |
|                         |          | Rallus limicola            | Virginia Rail                    |
|                         |          | Recurvirostra americana    | American Avocet                  |
|                         |          | Sterna forsteri            | Forster's Tern                   |
|                         |          | Tringa melanoleuca         | Greater Yellowlegs               |
| -                       |          | Tympanuchus phasianellus   | Sharp-tailed Grouse              |
|                         | Mammals  | Canis lupus                | Gray Wolf                        |
|                         |          | Myotis septentrionalis     | Northern Myotis                  |
|                         |          | Phenacomys intermedius     | Heather Vole                     |
|                         |          | Spermophilus franklinii    | Franklin's Ground Squirrel       |
|                         |          | Synaptomys borealis        | Northern Bog Lemming             |
| F                       | Reptiles | Chelydra serpentina        | Common Snapping Turtle           |
| F                       | Spiders  | Marpissa grata             | A Jumping Spider                 |

| CWCS Level 2 Vegetation | Class      | Scientific Name   | Common Name  |
|-------------------------|------------|---|--|
|                         | Amphibians | Hemidactylium scutatum  | Four-toed Salamander   |
|                         |            | Aegolius funereus   | Boreal Owl   |
|                         |            | Ammodramus leconteii  | Le Conte's Sparrow   |
|                         |            |   | Nelson's Sharp-tailed  |
|                         |            | Ammodramus nelsoni  | Sparrow  |
|                         |            | Asio flammeus   | Short-eared Owl  |
|                         |            | Bartramia longicauda  | Upland Sandpiper   |
|                         |            | Botaurus lentiginosus   | American Bittern   |
|                         |            | Circus cyaneus  | Northern Harrier   |
|                         |            | Cistothorus palustris   | Marsh Wren   |
|                         |            | Cistothorus platensis   | Sedge Wren   |
|                         |            | Coccyzus erythropthalmus  | Black-billed Cuckoo  |
|                         | Birds      | Contopus cooperi  | Olive-sided Flycatcher   |
|                         | 2          | Coturnicops noveboracensis  | Yellow Rail  |
|                         |            | Dolichonyx oryzivorus   | Bobolink   |
|                         |            | Euphagus carolinus  | Rusty Blackbird  |
| Shrub- Lowland          |            | Falcipennis canadensis  | Spruce Grouse  |
|                         |            | Falco peregrinus  | Peregrine Falcon   |
|                         |            | Ixobrychus exilis   | Least Bittern  |
|                         |            | Melospiza georgiana   | Swamp Sparrow  |
|                         |            | Rallus limicola   | Virginia Rail  |
|                         |            | Scolopax minor  | American Woodcock  |
|                         |            | Tympanuchus phasianellus  | Sharp-tailed Grouse  |
|                         |            | Vermivora chrysoptera   | Golden-winged Warbler  |
|                         |            | Zonotrichia albicollis  | White-throated Sparrow   |
|                         | Insects    | Epidemia epixanthe  |  |
|                         |            | michiganensis   | Bog Copper   |
|                         | Mammals    | Canis lupus   | Gray Wolf  |
|                         |            | Lynx canadensis   | Canada lynx  |
|                         |            | Microtus chrotorrhinus  | Rock Vole  |
|                         |            | Phenacomys intermedius  | Heather Vole   |
|                         |            | Spermophilus franklinii   | Franklin's Ground Squirrel   |
|                         |            | Spilogale putorius  | Eastern Spotted Skunk  |
|                         |            | Synaptomys borealis   | Northern Bog Lemming   |
|                         |            |   | -  |
|                         | Amphihiana | Llamidaatulium aautatum   | Eour tood Colomondor   |
|                         | Amphibians | Hemidactylium scutatum  | Four-toed Salamander   |
|                         | Amphibians | Anas rubripes   | American Black Duck  |
|                         | Amphibians | Anas rubripes<br>Bartramia longicauda   | American Black Duck<br>Upland Sandpiper  |
|                         | Amphibians | Anas rubripes<br>Bartramia longicauda<br>Circus cyaneus   | American Black Duck<br>Upland Sandpiper<br>Northern Harrier  |
|                         | Amphibians | Anas rubripes<br>Bartramia longicauda<br>Circus cyaneus<br>Coccyzus erythropthalmus   | American Black Duck<br>Upland Sandpiper<br>Northern Harrier<br>Black-billed Cuckoo   |
|                         | Amphibians | Anas rubripes<br>Bartramia longicauda<br>Circus cyaneus<br>Coccyzus erythropthalmus<br>Contopus cooperi   | American Black Duck<br>Upland Sandpiper<br>Northern Harrier<br>Black-billed Cuckoo<br>Olive-sided Flycatcher   |
|                         | Amphibians | Anas rubripes<br>Bartramia longicauda<br>Circus cyaneus<br>Coccyzus erythropthalmus<br>Contopus cooperi<br>Dolichonyx oryzivorus  | American Black Duck<br>Upland Sandpiper<br>Northern Harrier<br>Black-billed Cuckoo<br>Olive-sided Flycatcher<br>Bobolink   |
|                         |            | Anas rubripes<br>Bartramia longicauda<br>Circus cyaneus<br>Coccyzus erythropthalmus<br>Contopus cooperi<br>Dolichonyx oryzivorus<br>Falcipennis canadensis  | American Black Duck<br>Upland Sandpiper<br>Northern Harrier<br>Black-billed Cuckoo<br>Olive-sided Flycatcher<br>Bobolink<br>Spruce Grouse  |
|                         | Amphibians | Anas rubripes<br>Bartramia longicauda<br>Circus cyaneus<br>Coccyzus erythropthalmus<br>Contopus cooperi<br>Dolichonyx oryzivorus<br>Falcipennis canadensis<br>Falco peregrinus  | American Black Duck<br>Upland Sandpiper<br>Northern Harrier<br>Black-billed Cuckoo<br>Olive-sided Flycatcher<br>Bobolink<br>Spruce Grouse<br>Peregrine Falcon  |
|                         |            | Anas rubripes<br>Bartramia longicauda<br>Circus cyaneus<br>Coccyzus erythropthalmus<br>Contopus cooperi<br>Dolichonyx oryzivorus<br>Falcipennis canadensis<br>Falco peregrinus<br>Haliaeetus leucocephalus  | American Black Duck<br>Upland Sandpiper<br>Northern Harrier<br>Black-billed Cuckoo<br>Olive-sided Flycatcher<br>Bobolink<br>Spruce Grouse<br>Peregrine Falcon<br>Bald Eagle  |
|                         |            | Anas rubripes<br>Bartramia longicauda<br>Circus cyaneus<br>Coccyzus erythropthalmus<br>Contopus cooperi<br>Dolichonyx oryzivorus<br>Falcipennis canadensis<br>Falco peregrinus<br>Haliaeetus leucocephalus<br>Melanerpes erythrocephalus  | American Black Duck<br>Upland Sandpiper<br>Northern Harrier<br>Black-billed Cuckoo<br>Olive-sided Flycatcher<br>Bobolink<br>Spruce Grouse<br>Peregrine Falcon<br>Bald Eagle<br>Red-headed Woodpecker   |
|                         |            | Anas rubripes<br>Bartramia longicauda<br>Circus cyaneus<br>Coccyzus erythropthalmus<br>Contopus cooperi<br>Dolichonyx oryzivorus<br>Falcipennis canadensis<br>Falco peregrinus<br>Haliaeetus leucocephalus<br>Melanerpes erythrocephalus<br>Picoides arcticus   | American Black Duck<br>Upland Sandpiper<br>Northern Harrier<br>Black-billed Cuckoo<br>Olive-sided Flycatcher<br>Bobolink<br>Spruce Grouse<br>Peregrine Falcon<br>Bald Eagle<br>Red-headed Woodpecker<br>Black-backed Woodpecker  |
|                         |            | Anas rubripesBartramia longicaudaCircus cyaneusCoccyzus erythropthalmusContopus cooperiDolichonyx oryzivorusFalcipennis canadensisFalco peregrinusHaliaeetus leucocephalusMelanerpes erythrocephalusPicoides arcticusScolopax minor   | American Black Duck<br>Upland Sandpiper<br>Northern Harrier<br>Black-billed Cuckoo<br>Olive-sided Flycatcher<br>Bobolink<br>Spruce Grouse<br>Peregrine Falcon<br>Bald Eagle<br>Red-headed Woodpecker<br>Black-backed Woodpecker<br>American Woodcock   |
| Shrub/woodland- Upland  |            | Anas rubripes         Bartramia longicauda         Circus cyaneus         Coccyzus erythropthalmus         Contopus cooperi         Dolichonyx oryzivorus         Falcipennis canadensis         Falco peregrinus         Haliaeetus leucocephalus         Melanerpes erythrocephalus         Picoides arcticus         Scolopax minor         Toxostoma rufum  | American Black Duck<br>Upland Sandpiper<br>Northern Harrier<br>Black-billed Cuckoo<br>Olive-sided Flycatcher<br>Bobolink<br>Spruce Grouse<br>Peregrine Falcon<br>Bald Eagle<br>Red-headed Woodpecker<br>Black-backed Woodpecker<br>American Woodcock<br>Brown Thrasher   |
| Shrub/woodland- Upland  |            | Anas rubripes         Bartramia longicauda         Circus cyaneus         Coccyzus erythropthalmus         Contopus cooperi         Dolichonyx oryzivorus         Falcipennis canadensis         Falco peregrinus         Haliaeetus leucocephalus         Melanerpes erythrocephalus         Picoides arcticus         Scolopax minor         Toxostoma rufum         Tympanuchus phasianellus   | American Black Duck<br>Upland Sandpiper<br>Northern Harrier<br>Black-billed Cuckoo<br>Olive-sided Flycatcher<br>Bobolink<br>Spruce Grouse<br>Peregrine Falcon<br>Bald Eagle<br>Red-headed Woodpecker<br>Black-backed Woodpecker<br>American Woodcock<br>Brown Thrasher<br>Sharp-tailed Grouse  |
| Shrub/woodland- Upland  |            | Anas rubripes         Bartramia longicauda         Circus cyaneus         Coccyzus erythropthalmus         Contopus cooperi         Dolichonyx oryzivorus         Falcipennis canadensis         Falco peregrinus         Haliaeetus leucocephalus         Melanerpes erythrocephalus         Picoides arcticus         Scolopax minor         Toxostoma rufum         Tympanuchus phasianellus         Zonotrichia albicollis  | American Black Duck<br>Upland Sandpiper<br>Northern Harrier<br>Black-billed Cuckoo<br>Olive-sided Flycatcher<br>Bobolink<br>Spruce Grouse<br>Peregrine Falcon<br>Bald Eagle<br>Red-headed Woodpecker<br>Black-backed Woodpecker<br>American Woodcock<br>Brown Thrasher<br>Sharp-tailed Grouse<br>White-throated Sparrow  |
| Shrub/woodland- Upland  |            | Anas rubripes         Bartramia longicauda         Circus cyaneus         Coccyzus erythropthalmus         Contopus cooperi         Dolichonyx oryzivorus         Falcipennis canadensis         Falco peregrinus         Haliaeetus leucocephalus         Melanerpes erythrocephalus         Picoides arcticus         Scolopax minor         Toxostoma rufum         Tympanuchus phasianellus         Zonotrichia albicollis         leonardus  | American Black Duck<br>Upland Sandpiper<br>Northern Harrier<br>Black-billed Cuckoo<br>Olive-sided Flycatcher<br>Bobolink<br>Spruce Grouse<br>Peregrine Falcon<br>Bald Eagle<br>Red-headed Woodpecker<br>Black-backed Woodpecker<br>Black-backed Woodpecker<br>Brown Thrasher<br>Sharp-tailed Grouse<br>White-throated Sparrow<br>Leonard's Skipper   |
| Shrub/woodland- Upland  |            | Anas rubripes         Bartramia longicauda         Circus cyaneus         Coccyzus erythropthalmus         Contopus cooperi         Dolichonyx oryzivorus         Falcipennis canadensis         Falco peregrinus         Haliaeetus leucocephalus         Melanerpes erythrocephalus         Picoides arcticus         Scolopax minor         Toxostoma rufum         Tympanuchus phasianellus         Zonotrichia albicollis         leonardus         Lycaeides idas nabokovi  | American Black Duck<br>Upland Sandpiper<br>Northern Harrier<br>Black-billed Cuckoo<br>Olive-sided Flycatcher<br>Bobolink<br>Spruce Grouse<br>Peregrine Falcon<br>Bald Eagle<br>Red-headed Woodpecker<br>Black-backed Woodpecker<br>Black-backed Woodpecker<br>American Woodcock<br>Brown Thrasher<br>Sharp-tailed Grouse<br>White-throated Sparrow<br>Leonard's Skipper<br>Nabokov's Blue  |
| Shrub/woodland- Upland  | Birds      | Anas rubripes         Bartramia longicauda         Circus cyaneus         Coccyzus erythropthalmus         Contopus cooperi         Dolichonyx oryzivorus         Falcipennis canadensis         Falco peregrinus         Haliaeetus leucocephalus         Melanerpes erythrocephalus         Picoides arcticus         Scolopax minor         Toxostoma rufum         Tympanuchus phasianellus         Zonotrichia albicollis         leonardus         Lycaeides idas nabokovi         Phyciodes batesii  | American Black Duck<br>Upland Sandpiper<br>Northern Harrier<br>Black-billed Cuckoo<br>Olive-sided Flycatcher<br>Bobolink<br>Spruce Grouse<br>Peregrine Falcon<br>Bald Eagle<br>Red-headed Woodpecker<br>Black-backed Woodpecker<br>Black-backed Woodpecker<br>American Woodcock<br>Brown Thrasher<br>Sharp-tailed Grouse<br>White-throated Sparrow<br>Leonard's Skipper<br>Nabokov's Blue<br>Tawny Crescent  |
| Shrub/woodland- Upland  | Birds      | Anas rubripes         Bartramia longicauda         Circus cyaneus         Coccyzus erythropthalmus         Contopus cooperi         Dolichonyx oryzivorus         Falcipennis canadensis         Falco peregrinus         Haliaeetus leucocephalus         Melanerpes erythrocephalus         Picoides arcticus         Scolopax minor         Toxostoma rufum         Tympanuchus phasianellus         Zonotrichia albicollis         leonardus         Lycaeides idas nabokovi         Phyciodes batesii         Pyrgus centaureae freija   | American Black Duck<br>Upland Sandpiper<br>Northern Harrier<br>Black-billed Cuckoo<br>Olive-sided Flycatcher<br>Bobolink<br>Spruce Grouse<br>Peregrine Falcon<br>Bald Eagle<br>Red-headed Woodpecker<br>Black-backed Woodpecker<br>Black-backed Woodpecker<br>American Woodcock<br>Brown Thrasher<br>Sharp-tailed Grouse<br>White-throated Sparrow<br>Leonard's Skipper<br>Nabokov's Blue<br>Tawny Crescent<br>Grizzled Skipper  |
| Shrub/woodland- Upland  | Birds      | Anas rubripes         Bartramia longicauda         Circus cyaneus         Coccyzus erythropthalmus         Contopus cooperi         Dolichonyx oryzivorus         Falcipennis canadensis         Falco peregrinus         Haliaeetus leucocephalus         Melanerpes erythrocephalus         Picoides arcticus         Scolopax minor         Toxostoma rufum         Tympanuchus phasianellus         Zonotrichia albicollis         leonardus         Lycaeides idas nabokovi         Phyciodes batesii         Pyrgus centaureae freija         Canis lupus   | American Black Duck<br>Upland Sandpiper<br>Northern Harrier<br>Black-billed Cuckoo<br>Olive-sided Flycatcher<br>Bobolink<br>Spruce Grouse<br>Peregrine Falcon<br>Bald Eagle<br>Red-headed Woodpecker<br>Black-backed Woodpecker<br>Black-backed Woodpecker<br>American Woodcock<br>Brown Thrasher<br>Sharp-tailed Grouse<br>White-throated Sparrow<br>Leonard's Skipper<br>Nabokov's Blue<br>Tawny Crescent<br>Grizzled Skipper  |
| Shrub/woodland- Upland  | Birds      | Anas rubripes         Bartramia longicauda         Circus cyaneus         Coccyzus erythropthalmus         Contopus cooperi         Dolichonyx oryzivorus         Falcipennis canadensis         Falco peregrinus         Haliaeetus leucocephalus         Picoides arcticus         Scolopax minor         Toxostoma rufum         Tympanuchus phasianellus         Zonotrichia albicollis         leonardus         Lycaeides idas nabokovi         Phyciodes batesii         Pyrgus centaureae freija         Canis lupus         Lynx canadensis  | American Black Duck<br>Upland Sandpiper<br>Northern Harrier<br>Black-billed Cuckoo<br>Olive-sided Flycatcher<br>Bobolink<br>Spruce Grouse<br>Peregrine Falcon<br>Bald Eagle<br>Red-headed Woodpecker<br>Black-backed Woodpecker<br>American Woodcock<br>Brown Thrasher<br>Sharp-tailed Grouse<br>White-throated Sparrow<br>Leonard's Skipper<br>Nabokov's Blue<br>Tawny Crescent<br>Grizzled Skipper<br>Gray Wolf<br>Canada Iynx   |
| Shrub/woodland- Upland  | Birds      | Anas rubripes         Bartramia longicauda         Circus cyaneus         Coccyzus erythropthalmus         Contopus cooperi         Dolichonyx oryzivorus         Falcipennis canadensis         Falco peregrinus         Haliaeetus leucocephalus         Picoides arcticus         Scolopax minor         Toxostoma rufum         Tympanuchus phasianellus         Zonotrichia albicollis         leonardus         Lycaeides idas nabokovi         Phyciodes batesii         Pyrgus centaureae freija         Canis lupus         Lynx canadensis  | American Black Duck<br>Upland Sandpiper<br>Northern Harrier<br>Black-billed Cuckoo<br>Olive-sided Flycatcher<br>Bobolink<br>Spruce Grouse<br>Peregrine Falcon<br>Bald Eagle<br>Red-headed Woodpecker<br>Black-backed Woodpecker<br>American Woodcock<br>Brown Thrasher<br>Sharp-tailed Grouse<br>White-throated Sparrow<br>Leonard's Skipper<br>Nabokov's Blue<br>Tawny Crescent<br>Grizzled Skipper<br>Gray Wolf<br>Canada Iynx<br>Rock Vole  |
| Shrub/woodland- Upland  | Birds      | Anas rubripes         Bartramia longicauda         Circus cyaneus         Coccyzus erythropthalmus         Contopus cooperi         Dolichonyx oryzivorus         Falcipennis canadensis         Falco peregrinus         Haliaeetus leucocephalus         Melanerpes erythrocephalus         Picoides arcticus         Scolopax minor         Toxostoma rufum         Tympanuchus phasianellus         Zonotrichia albicollis         leonardus         Lycaeides idas nabokovi         Phyciodes batesii         Pyrgus centaureae freija         Canis lupus         Lynx canadensis         Microtus chrotorrhinus         Myotis septentrionalis                                 | American Black Duck<br>Upland Sandpiper<br>Northern Harrier<br>Black-billed Cuckoo<br>Olive-sided Flycatcher<br>Bobolink<br>Spruce Grouse<br>Peregrine Falcon<br>Bald Eagle<br>Red-headed Woodpecker<br>Black-backed Woodpecker<br>American Woodcock<br>Brown Thrasher<br>Sharp-tailed Grouse<br>White-throated Sparrow<br>Leonard's Skipper<br>Nabokov's Blue<br>Tawny Crescent<br>Grizzled Skipper<br>Gray Wolf<br>Canada lynx<br>Rock Vole<br>Northern Myotis                               |
| Shrub/woodland- Upland  | Birds      | Anas rubripes         Bartramia longicauda         Circus cyaneus         Coccyzus erythropthalmus         Contopus cooperi         Dolichonyx oryzivorus         Falcipennis canadensis         Falco peregrinus         Haliaeetus leucocephalus         Melanerpes erythrocephalus         Picoides arcticus         Scolopax minor         Toxostoma rufum         Tympanuchus phasianellus         Zonotrichia albicollis         leonardus         Lycaeides idas nabokovi         Phyciodes batesii         Pyrgus centaureae freija         Canis lupus         Lynx canadensis         Microtus chrotorrhinus         Myotis septentrionalis         Spermophilus franklinii | American Black Duck<br>Upland Sandpiper<br>Northern Harrier<br>Black-billed Cuckoo<br>Olive-sided Flycatcher<br>Bobolink<br>Spruce Grouse<br>Peregrine Falcon<br>Bald Eagle<br>Red-headed Woodpecker<br>Black-backed Woodpecker<br>American Woodcock<br>Brown Thrasher<br>Sharp-tailed Grouse<br>White-throated Sparrow<br>Leonard's Skipper<br>Nabokov's Blue<br>Tawny Crescent<br>Grizzled Skipper<br>Gray Wolf<br>Canada lynx<br>Rock Vole<br>Northern Myotis<br>Franklin's Ground Squirrel |
| Shrub/woodland- Upland  | Birds      | Anas rubripes         Bartramia longicauda         Circus cyaneus         Coccyzus erythropthalmus         Contopus cooperi         Dolichonyx oryzivorus         Falcipennis canadensis         Falco peregrinus         Haliaeetus leucocephalus         Melanerpes erythrocephalus         Picoides arcticus         Scolopax minor         Toxostoma rufum         Tympanuchus phasianellus         Zonotrichia albicollis         leonardus         Lycaeides idas nabokovi         Phyciodes batesii         Pyrgus centaureae freija         Canis lupus         Lynx canadensis         Microtus chrotorrhinus         Myotis septentrionalis                                 | American Black Duck<br>Upland Sandpiper<br>Northern Harrier<br>Black-billed Cuckoo<br>Olive-sided Flycatcher<br>Bobolink<br>Spruce Grouse<br>Peregrine Falcon<br>Bald Eagle<br>Red-headed Woodpecker<br>Black-backed Woodpecker<br>American Woodcock<br>Brown Thrasher<br>Sharp-tailed Grouse<br>White-throated Sparrow<br>Leonard's Skipper<br>Nabokov's Blue<br>Tawny Crescent<br>Grizzled Skipper<br>Gray Wolf<br>Canada lynx<br>Rock Vole<br>Northern Myotis                               |

| CWCS Level 2 Vegetation | Class    | Scientific Name            | Common Name                      |
|-------------------------|----------|----------------------------|----------------------------------|
|                         |          | Ammodramus leconteii       | Le Conte's Sparrow               |
|                         |          | Ammodramus nelsoni         | Nelson's Sharp-tailed<br>Sparrow |
|                         |          | Anas rubripes              | American Black Duck              |
|                         |          | Arenaria interpres         | Ruddy Turnstone                  |
|                         |          | Asio flammeus              | Short-eared Owl                  |
|                         |          | Bartramia longicauda       | Upland Sandpiper                 |
|                         |          | Botaurus lentiginosus      | American Bittern                 |
|                         |          | Calidris alpina            | Dunlin                           |
|                         |          | Calidris fuscicollis       | White-rumped Sandpiper           |
|                         |          | Calidris pusilla           | Semipalmated Sandpiper           |
|                         |          | Chlidonias niger           | Black Tern                       |
|                         |          | Circus cyaneus             | Northern Harrier                 |
|                         |          | Cistothorus palustris      | Marsh Wren                       |
|                         |          | Cistothorus platensis      | Sedge Wren                       |
|                         | Birds    | Coturnicops noveboracensis | Yellow Rail                      |
|                         | Birds    | Cygnus buccinator          | Trumpeter Swan                   |
|                         |          | Dolichonyx oryzivorus      | Bobolink                         |
|                         |          | Falco peregrinus           | Peregrine Falcon                 |
| Wetland- Non-forest     |          | Ixobrychus exilis          | Least Bittern                    |
|                         |          | Limnodromus griseus        | Short-billed Dowitcher           |
|                         |          | Limosa fedoa               | Marbled Godwit                   |
|                         |          | Limosa haemastica          | Hudsonian Godwit                 |
|                         |          | Melospiza georgiana        | Swamp Sparrow                    |
|                         |          | Phalaropus tricolor        | Wilson's Phalarope               |
|                         |          | Pluvialis dominica         | American Golden-plover           |
|                         |          | Podiceps grisegena         | Red-necked Grebe                 |
|                         |          | Rallus limicola            | Virginia Rail                    |
|                         |          | Recurvirostra americana    | American Avocet                  |
|                         |          | Sterna forsteri            | Forster's Tern                   |
|                         |          | Tringa melanoleuca         | Greater Yellowlegs               |
| -                       |          | Tympanuchus phasianellus   | Sharp-tailed Grouse              |
|                         | Mammals  | Canis lupus                | Gray Wolf                        |
|                         |          | Myotis septentrionalis     | Northern Myotis                  |
|                         |          | Phenacomys intermedius     | Heather Vole                     |
|                         |          | Spermophilus franklinii    | Franklin's Ground Squirrel       |
|                         |          | Synaptomys borealis        | Northern Bog Lemming             |
| F                       | Reptiles | Chelydra serpentina        | Common Snapping Turtle           |
| F                       | Spiders  | Marpissa grata             | A Jumping Spider                 |

| Table 3. Target Wildlife By Presettlement Lar | d Cover Type |
|---|--------------|

| CWCS Level 2 Vegetation | Class      | Scientific Name            | Common Name                      |
|-------------------------|------------|----------------------------|----------------------------------|
|                         |            | Ammodramus leconteii       | Le Conte's Sparrow               |
|                         |            |                            | Nelson's Sharp-tailed            |
|                         |            | Ammodramus nelsoni         | Sparrow                          |
|                         |            | Anas rubripes              | American Black Duck              |
|                         |            | Asio flammeus              | Short-eared Owl                  |
|                         |            | Bartramia longicauda       | Upland Sandpiper                 |
|                         |            | Botaurus lentiginosus      | American Bittern                 |
|                         |            | Circus cyaneus             | Northern Harrier                 |
|                         |            | Cistothorus platensis      | Sedge Wren                       |
|                         | Divide     | Dolichonyx oryzivorus      | Bobolink                         |
|                         | Birds      | Falco peregrinus           | Peregrine Falcon                 |
|                         |            | Limosa fedoa               | Marbled Godwit                   |
|                         |            | Melanerpes erythrocephalus | Red-headed Woodpecker            |
| Surrogate Grassland     |            | Scolopax minor             | American Woodcock                |
| Currogato Gradolaria    |            | Stelgidopteryx serripennis | Northern Rough-winged<br>Swallow |
|                         |            | Sturnella magna            | Eastern Meadowlark               |
|                         |            | Tryngites subruficollis    | Buff-breasted Sandpiper          |
|                         |            | Tympanuchus phasianellus   | Sharp-tailed Grouse              |
|                         |            | Canis lupus                | Gray Wolf                        |
|                         |            | Myotis septentrionalis     | Northern Myotis                  |
|                         | Mammals    | Spermophilus franklinii    | Franklin's Ground Squirrel       |
|                         |            | Spilogale putorius         | Eastern Spotted Skunk            |
|                         |            | Taxidea taxus              | American Badger                  |
|                         | Reptiles   | Emydoidea blandingii       | Blanding's Turtle                |
|                         | Spiders    | Marpissa grata             | A Jumping Spider                 |
|                         |            |                            |                                  |
|                         |            | Bartramia longicauda       | Upland Sandpiper                 |
|                         | Birds      | Dolichonyx oryzivorus      | Bobolink                         |
| Cropland                |            | Melanerpes erythrocephalus |                                  |
|                         |            | Tryngites subruficollis    | Buff-breasted Sandpiper          |
|                         |            | Tympanuchus phasianellus   | Sharp-tailed Grouse              |
|                         | Mammals    | Canis lupus                | Gray Wolf                        |
|                         | Ivianinais | Taxidea taxus              | American Badger                  |
|                         |            |                            |                                  |
|                         |            | Chordeiles minor           | Common Nighthawk                 |
|                         | Birds      | Falco peregrinus           | Peregrine Falcon                 |
|                         |            | Melanerpes erythrocephalus | Red-headed Woodpecker            |
|                         |            | Toxostoma rufum            | Brown Thrasher                   |
| Developed               |            | Tryngites subruficollis    | Buff-breasted Sandpiper          |
|                         | Insects    | Cicindela denikei          | Laurentian Tiger Beetle          |
|                         |            | Myotis septentrionalis     | Northern Myotis                  |
|                         | Mammals    | Spilogale putorius         | Eastern Spotted Skunk            |
|                         |            | Taxidea taxus              | American Badger                  |

# Table 4. Type and Number of CWCS Habitats Utilized by SGCN Species

| Species                | CWCS Habitat Type(s)  | Number of CWCS<br>Habitats Utilized |
|------------------------|---|-------------------------------------|
| Amphibians             |   |                                     |
| Hemidactyliu           |   | 5                                   |
|                        | prest - Upland Conifer  |                                     |
|                        | prest - Upland Deciduous (Aspen)  |                                     |
|                        | prest - Upland Deciduous (Hardwood)                                     |                                     |
|                        | nrub - Lowland  |                                     |
|                        | nrub/woodland - Upland  | 2                                   |
| Plethodon c            |   | 3                                   |
|                        | prest - Upland Conifer  |                                     |
|                        | prest - Upland Deciduous (Aspen)  |                                     |
|                        | prest - Upland Deciduous (Hardwood)                                     |                                     |
| Birds<br>Accipiter gel | ntilic  | 3                                   |
|                        | brest - Upland Conifer  | 5                                   |
|                        | prest - Upland Deciduous (Aspen)  |                                     |
|                        | prest - Upland Deciduous (Aspen)<br>prest - Upland Deciduous (Hardwood) |                                     |
| Aegolius fur           |   | 4                                   |
| -                      | prest - Upland Conifer  | -                                   |
|                        | prest - Lowland Conifer   |                                     |
|                        | prest - Upland Deciduous (Aspen)  |                                     |
|                        | nrub - Lowland  |                                     |
| Ammodramu              |   | 3                                   |
|                        | Irrogate Grassland  | <b>C</b>                            |
|                        | nrub - Lowland  |                                     |
|                        | etland - Non-forest   |                                     |
| Ammodramu              |   | 4                                   |
| Su                     | urrogate Grassland  |                                     |
|                        | orest - Lowland Conifer   |                                     |
| St                     | nrub - Lowland  |                                     |
| W                      | etland - Non-forest   |                                     |
| Anas rubripe           | es  | 9                                   |
| -                      | orest - Upland Conifer  |                                     |
| Sı                     | Irrogate Grassland  |                                     |
| Fa                     | prest - Lowland Conifer   |                                     |
| Fo                     | prest - Lowland Deciduous   |                                     |
| Fo                     | prest - Upland Deciduous (Aspen)  |                                     |
| Fo                     | prest - Upland Deciduous (Hardwood)                                     |                                     |
| La                     | ike - Shallow   |                                     |
| Sł                     | nrub/woodland - Upland  |                                     |
| W                      | etland - Non-forest   |                                     |
| Arenaria inte          | erpres  | 1                                   |
| W                      | etland - Non-forest   |                                     |
| Asio flamme            | us  | 4                                   |
| Si                     | ırrogate Grassland  |                                     |
|                        | orest - Lowland Conifer   |                                     |
|                        | nrub - Lowland  |                                     |
| W                      | etland - Non-forest   |                                     |

| Species CWCS Habitat Type(s)  | Number of CWCS<br>Habitats Utilized |
|---|-------------------------------------|
| Bartramia longicauda  | 5                                   |
| Cropland  |                                     |
| Surrogate Grassland   |                                     |
| Shrub - Lowland   |                                     |
| Shrub/woodland - Upland   |                                     |
| Wetland - Non-forest  |                                     |
| Botaurus lentiginosus   | 4                                   |
| Surrogate Grassland   |                                     |
| Forest - Lowland Conifer  |                                     |
| Shrub - Lowland   |                                     |
| Wetland - Non-forest  | _                                   |
| Buteo lineatus  | 3                                   |
| Forest - Lowland Deciduous  |                                     |
| Forest - Upland Deciduous (Aspen)   |                                     |
| Forest - Upland Deciduous (Hardwood)                                      |                                     |
| Calidris alpina   | 1                                   |
| Wetland - Non-forest  |                                     |
| Calidris fuscicollis  | 1                                   |
| Wetland - Non-forest  |                                     |
| Calidris pusilla  | 1                                   |
| Wetland - Non-forest  | 0                                   |
| Caprimulgus vociferus   | 2                                   |
| Forest - Upland Conifer   |                                     |
| Forest - Upland Deciduous (Hardwood)                                      | F                                   |
| Catharus fuscescens   | 5                                   |
| Forest - Upland Conifer<br>Forest - Lowland Conifer                       |                                     |
| Forest - Lowland Conner<br>Forest - Lowland Deciduous                     |                                     |
|   |                                     |
| Forest - Upland Deciduous (Aspen)<br>Forest - Upland Deciduous (Hardwood) |                                     |
| Chlidonias niger  | 2                                   |
| Lake - Shallow  | 2                                   |
| Wetland - Non-forest  |                                     |
| Chordeiles minor  | 1                                   |
| Developed   | I                                   |
| Circus cyaneus  | 5                                   |
| Surrogate Grassland   | 5                                   |
| Forest - Lowland Conifer  |                                     |
| Shrub - Lowland   |                                     |
| Shrub/woodland - Upland   |                                     |
| Wetland - Non-forest  |                                     |
| Cistothorus palustris   | 4                                   |
| Forest - Lowland Conifer  | •                                   |
| Lake - Shallow  |                                     |
| Shrub - Lowland   |                                     |
| Wetland - Non-forest  |                                     |
|   |                                     |

|                                     | Number of OWOO                          |
|-------------------------------------|---|
|                                     | itet Type(c) Number of CWCS             |
| -                                   | itat Type(s) Habitats Utilized          |
| Cistothorus platensis               | 4                                       |
| Surrogate Grassland                 | f                                       |
| Forest - Lowland Coni               | rer                                     |
| Shrub - Lowland                     |   |
| Wetland - Non-forest                | -                                       |
| Coccyzus erythropthalmus            | 6                                       |
| Forest - Upland Conife              |   |
| Forest - Lowland Deci               |   |
| Forest - Upland Decid               |   |
| Forest - Upland Decid               | uous (Hardwood)                         |
| Shrub - Lowland                     |   |
| Shrub/woodland - Upla               | and                                     |
| Contopus cooperi                    | 4                                       |
| Forest - Upland Conife              | er                                      |
| Forest - Lowland Coni               | fer                                     |
| Shrub - Lowland                     |   |
| Shrub/woodland - Upla               | and                                     |
| Contopus virens                     | 4                                       |
| Forest - Upland Conife              | er -                                    |
| Forest - Lowland Deci               |   |
| Forest - Upland Decid               |   |
| Forest - Upland Decid               |   |
| Coturnicops noveboracensis          | 3                                       |
| Forest - Lowland Coni               | -                                       |
| Shrub - Lowland                     |   |
| Wetland - Non-forest                |   |
|                                     | 2                                       |
| Cygnus buccinator<br>Lake - Shallow | 2                                       |
|                                     |   |
| Wetland - Non-forest                | 0                                       |
| Dendroica caerulescens              | 3                                       |
| Forest - Upland Conife              |   |
| Forest - Upland Decid               |   |
| Forest - Upland Decid               | , |
| Dendroica castanea                  | 2                                       |
| Forest - Upland Conife              |   |
| Forest - Lowland Coni               |   |
| Dendroica tigrina                   | 2                                       |
| Forest - Upland Conife              |   |
| Forest - Lowland Coni               | fer                                     |
| Dolichonyx oryzivorus               | 5                                       |
| Cropland                            |   |
| Surrogate Grassland                 |   |
| Shrub - Lowland                     |   |
| Shrub/woodland - Upla               | and                                     |
| Wetland - Non-forest                |   |
| Empidonax minimus                   | 4                                       |
| Forest - Upland Conife              | er                                      |
| Forest - Lowland Deci               |   |
| Forest - Upland Decid               |   |
| Forest - Upland Decid               |   |
|                                     | ,/                                      |

|                |                                   | Number of CWCS    |
|----------------|-----------------------------------|-------------------|
| Species        | CWCS Habitat Type(s)              | Habitats Utilized |
| Euphagus car   |                                   | 1                 |
|                | Jb - Lowland                      | •                 |
| Falcipennis ca |                                   | 4                 |
| •              | est - Upland Conifer              | •                 |
|                | est - Lowland Conifer             |                   |
|                | ub - Lowland                      |                   |
|                | ıb/woodland - Upland              |                   |
| Falco peregrin | •                                 | 8                 |
|                | eloped                            | -                 |
|                | rogate Grassland                  |                   |
|                | est - Lowland Conifer             |                   |
|                | e - Shallow                       |                   |
|                | ers - Very Large                  |                   |
|                | ub - Lowland                      |                   |
|                | ub/woodland - Upland              |                   |
|                | land - Non-forest                 |                   |
| Gavia immer    |                                   | 1                 |
| Lake           | e - Deep                          |                   |
| Haliaeetus leu | •                                 | 7                 |
|                | est - Upland Conifer              |                   |
|                | est - Lowland Deciduous           |                   |
| Fore           | est - Upland Deciduous (Aspen)    |                   |
|                | est - Upland Deciduous (Hardwood) |                   |
| Lake           | e - Deep                          |                   |
| Rive           | ers - Very Large                  |                   |
| Shru           | ub/woodland - Upland              |                   |
| Hylocichla mu  | stelina                           | 3                 |
| Fore           | est - Upland Conifer              |                   |
| Fore           | est - Upland Deciduous (Aspen)    |                   |
| Fore           | est - Upland Deciduous (Hardwood) |                   |
| Ixobrychus ex  | ilis                              | 3                 |
| Lake           | e - Shallow                       |                   |
| Shru           | ub - Lowland                      |                   |
|                | land - Non-forest                 |                   |
| Limnodromus    |                                   | 1                 |
| Wet            | land - Non-forest                 |                   |
| Limosa fedoa   |                                   | 2                 |
| Surr           | rogate Grassland                  |                   |
| Wet            | land - Non-forest                 |                   |
| Limosa haema   |                                   | 1                 |
|                | land - Non-forest                 |                   |
|                | ythrocephalus                     | 7                 |
|                | pland                             |                   |
|                | eloped                            |                   |
|                | rogate Grassland                  |                   |
|                | est - Lowland Deciduous           |                   |
|                | est - Upland Deciduous (Aspen)    |                   |
|                | est - Upland Deciduous (Hardwood) |                   |
| Shru           | ub/woodland - Upland              |                   |
|                |                                   |                   |

| Species        | CWCS Habitat Type(s)              | Number of CWCS<br>Habitats Utilized |
|----------------|-----------------------------------|-------------------------------------|
| Melospiza geo  |                                   | 3                                   |
|                | est - Lowland Conifer             |                                     |
|                | rub - Lowland                     |                                     |
| We             | tland - Non-forest                |                                     |
| Oporornis ag   | ilis                              | 2                                   |
|                | est - Upland Conifer              |                                     |
|                | est - Lowland Conifer             |                                     |
| Phalaropus tr  | icolor                            | 2                                   |
| -              | e - Shallow                       |                                     |
| We             | tland - Non-forest                |                                     |
| Pheucticus lu  | Idovicianus                       | 4                                   |
| For            | est - Upland Conifer              |                                     |
|                | est - Lowland Deciduous           |                                     |
| For            | est - Upland Deciduous (Aspen)    |                                     |
|                | est - Upland Deciduous (Hardwood) |                                     |
| Picoides arcti | , ,                               | 3                                   |
| For            | est - Upland Conifer              |                                     |
|                | est - Lowland Conifer             |                                     |
| Shr            | rub/woodland - Upland             |                                     |
| Pluvialis dom  |                                   | 1                                   |
|                | tland - Non-forest                |                                     |
| Podiceps gris  | segena                            | 2                                   |
|                | ce - Shallow                      |                                     |
| We             | tland - Non-forest                |                                     |
| Poecile hudso  | onica                             | 2                                   |
|                | rest - Upland Conifer             |                                     |
|                | est - Lowland Conifer             |                                     |
| Rallus limicol | a                                 | 3                                   |
| Lak            | e - Shallow                       |                                     |
| Shr            | rub - Lowland                     |                                     |
| We             | tland - Non-forest                |                                     |
| Recurvirostra  | americana                         | 1                                   |
| We             | tland - Non-forest                |                                     |
| Scolopax min   | or                                | 4                                   |
| -              | rogate Grassland                  |                                     |
|                | rest - Upland Deciduous (Aspen)   |                                     |
|                | ub - Lowland                      |                                     |
| Shr            | rub/woodland - Upland             |                                     |
| Seiurus auroo  | •                                 | 4                                   |
|                | rest - Upland Conifer             |                                     |
| For            | est - Lowland Deciduous           |                                     |
| For            | est - Upland Deciduous (Aspen)    |                                     |
|                | est - Upland Deciduous (Hardwood) |                                     |
| Sphyrapicus    |                                   | 4                                   |
|                | est - Upland Conifer              |                                     |
|                | est - Lowland Deciduous           |                                     |
|                | est - Upland Deciduous (Aspen)    |                                     |
|                | est - Upland Deciduous (Hardwood) |                                     |
|                | · · · · /                         |                                     |

| Species CWCS Habitat Type(s)                          | Number of CWCS<br>Habitats Utilized |
|---|-------------------------------------|
| Stelgidopteryx serripennis                            | 2                                   |
| Surrogate Grassland                                   |                                     |
| Rivers - Very Large                                   |                                     |
| Sterna forsteri                                       | 2                                   |
| Lake - Shallow  |                                     |
| Wetland - Non-forest                                  |                                     |
| Sturnella magna                                       | 1                                   |
| Surrogate Grassland                                   | -                                   |
| Toxostoma rufum                                       | 2                                   |
| Developed   |                                     |
| Shrub/woodland - Upland                               |                                     |
| Tringa melanoleuca                                    | 1                                   |
| Wetland - Non-forest                                  | 2                                   |
| Troglodytes troglodytes                               | 3                                   |
| Forest - Upland Conifer<br>Forest - Lowland Conifer   |                                     |
| Forest - Lowland Conner<br>Forest - Lowland Deciduous |                                     |
|   | 3                                   |
| Tryngites subruficollis                               | 5                                   |
| Cropland<br>Developed                                 |                                     |
| Surrogate Grassland                                   |                                     |
| Tympanuchus phasianellus                              | 5                                   |
| Cropland  | 5                                   |
| Surrogate Grassland                                   |                                     |
| Shrub - Lowland                                       |                                     |
| Shrub/woodland - Upland                               |                                     |
| Wetland - Non-forest                                  |                                     |
| Vermivora chrysoptera                                 | 3                                   |
| Forest - Lowland Conifer                              | 0                                   |
| Forest - Upland Deciduous (Aspen)                     |                                     |
| Shrub - Lowland                                       |                                     |
| Wilsonia canadensis                                   | 4                                   |
| Forest - Upland Conifer                               | -                                   |
| Forest - Lowland Conifer                              |                                     |
| Forest - Upland Deciduous (Aspen)                     |                                     |
| Forest - Upland Deciduous (Hardwood)                  |                                     |
| Zonotrichia albicollis                                | 7                                   |
| Forest - Upland Conifer                               |                                     |
| Forest - Lowland Conifer                              |                                     |
| Forest - Lowland Deciduous                            |                                     |
| Forest - Upland Deciduous (Aspen)                     |                                     |
| Forest - Upland Deciduous (Hardwood)                  |                                     |
| Shrub - Lowland                                       |                                     |
| Shrub/woodland - Upland                               |                                     |
|   |                                     |
| Acipenser fulvescens                                  | 2                                   |
| Lake - Deep   |                                     |
| Rivers - Very Large                                   |                                     |
| Coregonus nipigon                                     | 1                                   |

ÿ Lake - Deep

Fishes

|         |   | Number of CWCS    |
|---------|---|-------------------|
|         | Species CWCS Habitat Type(s)                      | Habitats Utilized |
|         | Coregonus zenithicus                              | 1                 |
|         | Lake - Deep<br><b>Cottus ricei</b>                | 1                 |
|         |   | I                 |
|         | Lake - Deep<br><b>Couesius plumbeus</b>           | 2                 |
|         | Rivers - Headwaters to Large                      | 2                 |
|         |   |                   |
|         | Lake - Deep<br>Etheostoma microperca              | 2                 |
|         | Rivers - Headwaters to Large                      | 2                 |
|         | Lake - Deep                                       |                   |
|         | Ichthyomyzon fossor                               | 1                 |
|         | Rivers - Headwaters to Large                      | 1                 |
|         | Lepomis megalotis                                 | 2                 |
|         | Rivers - Headwaters to Large                      | 2                 |
|         | Lake - Deep                                       |                   |
|         | Moxostoma valenciennesi                           | 1                 |
|         | Rivers - Headwaters to Large                      | I                 |
|         | -   | 2                 |
|         | Notropis anogenus<br>Rivers - Headwaters to Large | 2                 |
|         | 0   |                   |
| Insects | Lake - Deep                                       |                   |
| maccia  | Caraclea vertreesi                                | 2                 |
|         | Rivers - Headwaters to Large                      | E.                |
|         | Rivers - Very Large                               |                   |
|         | Cicindela denikei                                 | 3                 |
|         | Developed   | C C               |
|         | Forest - Upland Conifer                           |                   |
|         | Forest - Upland Deciduous (Aspen,                 | )                 |
|         | Epidemia epixanthe michiganensis                  | 2                 |
|         | Forest - Lowland Conifer                          |                   |
|         | Shrub - Lowland                                   |                   |
|         | Erebia disa mancinus                              | 1                 |
|         | Forest - Lowland Conifer                          |                   |
|         | Hesperia leonardus leonardus                      | 1                 |
|         | '<br>Shrub/woodland - Upland                      |                   |
|         | Lycaeides idas nabokovi                           | 2                 |
|         | Forest - Upland Conifer                           |                   |
|         | Shrub/woodland - Upland                           |                   |
|         | Oeneis macounii                                   | 1                 |
|         | Forest - Upland Conifer                           |                   |
|         | Oxyethira ecornuta                                | 1                 |
|         | Rivers - Headwaters to Large                      |                   |
|         | Oxyethira itascae                                 | 1                 |
|         | Rivers - Headwaters to Large                      |                   |
|         | Phyciodes batesii                                 | 2                 |
|         | Forest - Upland Conifer                           |                   |
|         | Shrub/woodland - Upland                           |                   |
|         | Polycentropus milaca                              | 1                 |
|         | Lake - Deep                                       |                   |
|         |   |                   |

# Table 4. Type and Number of CWCS Habitats Utilized by SGCN Species

|          | Species CWCS Habitat Type(s)      | Number of CWCS<br>Habitats Utilized |
|----------|-----------------------------------|-------------------------------------|
|          | Pyrgus centaureae freija          | 1                                   |
|          | Shrub/woodland - Upland           | 1                                   |
|          | Setodes guttatus<br>Lake - Deep   | I                                   |
| Mammals  |                                   |                                     |
| mainnais | Canis lupus                       | 9                                   |
|          | Cropland                          | 6                                   |
|          | Forest - Upland Conifer           |                                     |
|          | Surrogate Grassland               |                                     |
|          | Forest - Lowland Conifer          |                                     |
|          | Forest - Upland Deciduous (Aspen) |                                     |
|          | Forest - Upland Deciduous (Hardwo |                                     |
|          | Shrub - Lowland                   | ,                                   |
|          | Shrub/woodland - Upland           |                                     |
|          | Wetland - Non-forest              |                                     |
|          | Lynx canadensis                   | 7                                   |
|          | Forest - Upland Conifer           |                                     |
|          | Forest - Lowland Conifer          |                                     |
|          | Forest - Lowland Deciduous        |                                     |
|          | Forest - Upland Deciduous (Aspen) |                                     |
|          | Forest - Upland Deciduous (Hardwo | bod)                                |
|          | Shrub - Lowland                   |                                     |
|          | Shrub/woodland - Upland           |                                     |
|          | Microtus chrotorrhinus            | 5                                   |
|          | Forest - Upland Conifer           |                                     |
|          | Forest - Lowland Deciduous        |                                     |
|          | Forest - Upland Deciduous (Aspen) |                                     |
|          | Shrub - Lowland                   |                                     |
|          | Shrub/woodland - Upland           |                                     |
|          | Myotis septentrionalis            | 9                                   |
|          | Developed                         |                                     |
|          | Forest - Upland Conifer           |                                     |
|          | Surrogate Grassland               |                                     |
|          | Forest - Lowland Conifer          |                                     |
|          | Forest - Lowland Deciduous        |                                     |
|          | Forest - Upland Deciduous (Aspen) |                                     |
|          | Forest - Upland Deciduous (Hardwo | pod)                                |
|          | Shrub/woodland - Upland           |                                     |
|          | Wetland - Non-forest              |                                     |
|          | Phenacomys intermedius            | 4                                   |
|          | Forest - Upland Conifer           |                                     |
|          | Forest - Lowland Conifer          |                                     |
|          | Shrub - Lowland                   |                                     |
|          | Wetland - Non-forest              | -                                   |
|          | Sorex fumeus                      | 2                                   |
|          | Forest - Upland Conifer           |                                     |
|          | Forest - Lowland Conifer          |                                     |
|          |                                   |                                     |

|          | Species CWCS Habitat Type(s)  | Number of CWCS<br>Habitats Utilized         |
|----------|---|---|
|          | Spermophilus franklinii   | 4   |
|          | Surrogate Grassland   |   |
|          | Shrub - Lowland   |   |
|          | Shrub/woodland - Upland   |   |
|          | Wetland - Non-forest  |   |
|          | Spilogale putorius  | 7   |
|          | Developed   |   |
|          | Surrogate Grassland   |   |
|          | Forest - Lowland Deciduous  |   |
|          | Forest - Upland Deciduous (Aspen)   |   |
|          | Forest - Upland Deciduous (Hardwood)  |   |
|          | Shrub - Lowland   |   |
|          | Shrub/woodland - Upland   |   |
|          | Synaptomys borealis   | 3   |
|          | Forest - Lowland Conifer  |   |
|          | Shrub - Lowland   |   |
|          | Wetland - Non-forest  |   |
|          | Taxidea taxus   | 6   |
|          | Cropland  |   |
|          | Developed   |   |
|          | Forest - Upland Conifer   |   |
|          | Surrogate Grassland   |   |
|          | Forest - Upland Deciduous (Hardwood)  |   |
| Mallussa | Shrub/woodland - Upland   |   |
|          |   |   |
| Molluscs |   | 1   |
| MOIIUSCS | Lasmigona compressa   | 1   |
| Molluscs | Lasmigona compressa<br>Rivers - Headwaters to Large   | 1   |
| Monuscs  | <i>Lasmigona compressa</i><br>Rivers - Headwaters to Large<br>Ligumia recta   | -   |
| Monuses  | Lasmigona compressa<br>Rivers - Headwaters to Large   | -   |
|          | <i>Lasmigona compressa</i><br>Rivers - Headwaters to Large<br><i>Ligumia recta</i><br>Rivers - Headwaters to Large  | -   |
| Reptiles | <i>Lasmigona compressa</i><br>Rivers - Headwaters to Large<br><i>Ligumia recta</i><br>Rivers - Headwaters to Large<br>Rivers - Very Large   | 2   |
|          | Lasmigona compressa<br>Rivers - Headwaters to Large<br>Ligumia recta<br>Rivers - Headwaters to Large<br>Rivers - Very Large<br>Chelydra serpentina  | -   |
|          | Lasmigona compressa<br>Rivers - Headwaters to Large<br>Ligumia recta<br>Rivers - Headwaters to Large<br>Rivers - Very Large<br>Chelydra serpentina<br>Lake - Deep   | 2   |
|          | Lasmigona compressa<br>Rivers - Headwaters to Large<br>Ligumia recta<br>Rivers - Headwaters to Large<br>Rivers - Very Large<br>Chelydra serpentina<br>Lake - Deep<br>Lake - Shallow   | 2   |
|          | Lasmigona compressa<br>Rivers - Headwaters to Large<br>Ligumia recta<br>Rivers - Headwaters to Large<br>Rivers - Very Large<br>Chelydra serpentina<br>Lake - Deep<br>Lake - Shallow<br>Rivers - Very Large  | 2   |
|          | Lasmigona compressa<br>Rivers - Headwaters to Large<br>Ligumia recta<br>Rivers - Headwaters to Large<br>Rivers - Very Large<br>Chelydra serpentina<br>Lake - Deep<br>Lake - Shallow<br>Rivers - Very Large<br>Wetland - Non-forest  | 2   |
|          | Lasmigona compressa<br>Rivers - Headwaters to Large<br>Ligumia recta<br>Rivers - Headwaters to Large<br>Rivers - Very Large<br>Chelydra serpentina<br>Lake - Deep<br>Lake - Shallow<br>Rivers - Very Large<br>Wetland - Non-forest<br>Clemmys insculpta   | 2   |
|          | Lasmigona compressa<br>Rivers - Headwaters to Large<br>Ligumia recta<br>Rivers - Headwaters to Large<br>Rivers - Very Large<br>Chelydra serpentina<br>Lake - Deep<br>Lake - Shallow<br>Rivers - Very Large<br>Wetland - Non-forest<br>Clemmys insculpta<br>Rivers - Headwaters to Large   | 2   |
|          | Lasmigona compressa<br>Rivers - Headwaters to Large<br>Ligumia recta<br>Rivers - Headwaters to Large<br>Rivers - Very Large<br>Chelydra serpentina<br>Lake - Deep<br>Lake - Deep<br>Lake - Shallow<br>Rivers - Very Large<br>Wetland - Non-forest<br>Clemmys insculpta<br>Rivers - Headwaters to Large<br>Emydiodea blandingii  | 2   |
|          | Lasmigona compressa<br>Rivers - Headwaters to Large<br>Ligumia recta<br>Rivers - Headwaters to Large<br>Rivers - Very Large<br>Chelydra serpentina<br>Lake - Deep<br>Lake - Shallow<br>Rivers - Very Large<br>Wetland - Non-forest<br>Clemmys insculpta<br>Rivers - Headwaters to Large<br>Emydiodea blandingii<br>Lake - Shallow   | 2   |
|          | Lasmigona compressa<br>Rivers - Headwaters to Large<br>Ligumia recta<br>Rivers - Headwaters to Large<br>Rivers - Very Large<br>Chelydra serpentina<br>Lake - Deep<br>Lake - Shallow<br>Rivers - Very Large<br>Wetland - Non-forest<br>Clemmys insculpta<br>Rivers - Headwaters to Large<br>Emydiodea blandingii<br>Lake - Shallow<br>Rivers - Very Large  | 2   |
|          | Lasmigona compressa<br>Rivers - Headwaters to Large<br>Ligumia recta<br>Rivers - Headwaters to Large<br>Rivers - Very Large<br>Chelydra serpentina<br>Lake - Deep<br>Lake - Shallow<br>Rivers - Very Large<br>Wetland - Non-forest<br>Clemmys insculpta<br>Rivers - Headwaters to Large<br>Emydiodea blandingii<br>Lake - Shallow<br>Rivers - Very Large<br>Emydoidea blandingii  | 2 4 1 0                                     |
|          | Lasmigona compressa<br>Rivers - Headwaters to Large<br>Ligumia recta<br>Rivers - Headwaters to Large<br>Rivers - Very Large<br>Chelydra serpentina<br>Lake - Deep<br>Lake - Shallow<br>Rivers - Very Large<br>Wetland - Non-forest<br>Clemmys insculpta<br>Rivers - Headwaters to Large<br>Emydiodea blandingii<br>Lake - Shallow<br>Rivers - Very Large<br>Emydoidea blandingii<br>Surrogate Grassland                               | 2 4 1 0                                     |
|          | Lasmigona compressa<br>Rivers - Headwaters to Large<br>Ligumia recta<br>Rivers - Headwaters to Large<br>Rivers - Very Large<br>Chelydra serpentina<br>Lake - Deep<br>Lake - Shallow<br>Rivers - Very Large<br>Wetland - Non-forest<br>Clemmys insculpta<br>Rivers - Headwaters to Large<br>Emydiodea blandingii<br>Lake - Shallow<br>Rivers - Very Large<br>Emydoidea blandingii  | 2 4 1 0 3                                   |
|          | Lasmigona compressa<br>Rivers - Headwaters to Large<br>Ligumia recta<br>Rivers - Headwaters to Large<br>Rivers - Very Large<br>Chelydra serpentina<br>Lake - Deep<br>Lake - Shallow<br>Rivers - Very Large<br>Wetland - Non-forest<br>Clemmys insculpta<br>Rivers - Headwaters to Large<br>Emydiodea blandingii<br>Lake - Shallow<br>Rivers - Very Large<br>Emydoidea blandingii<br>Surrogate Grassland<br>Liochlorophis vernalis     | 2 4 1 0 3                                   |
| Reptiles | Lasmigona compressa<br>Rivers - Headwaters to Large<br>Ligumia recta<br>Rivers - Headwaters to Large<br>Rivers - Very Large<br>Chelydra serpentina<br>Lake - Deep<br>Lake - Shallow<br>Rivers - Very Large<br>Wetland - Non-forest<br>Clemmys insculpta<br>Rivers - Headwaters to Large<br>Emydiodea blandingii<br>Lake - Shallow<br>Rivers - Very Large<br>Emydoidea blandingii<br>Surrogate Grassland<br>Liochlorophis vernalis     | 2 4 1 0 3                                   |
| Reptiles | Lasmigona compressa<br>Rivers - Headwaters to Large<br>Ligumia recta<br>Rivers - Headwaters to Large<br>Rivers - Very Large<br>Lake - Deep<br>Lake - Shallow<br>Rivers - Very Large<br>Wetland - Non-forest<br>Clemmys insculpta<br>Rivers - Headwaters to Large<br>Emydiodea blandingii<br>Lake - Shallow<br>Rivers - Very Large<br>Emydoidea blandingii<br>Surrogate Grassland<br>Liochlorophis vernalis<br>Shrub/woodland - Upland | 2 4 1 0 3 1 1 1 1 1 1 1 1 1 1 1 1 1 1 1 1 1 |

Wetland - Non-forest

| Brodovolonmont                           |           |   | Current Conditions          |           |             |
|--|-----------|---|-----------------------------|-----------|-------------|
| Predevelopment<br>Landcover <sup>1</sup> | Area      |   | Landcover <sup>2</sup>      | Area      | Gain (loss) |
| Aspen-Birch (trending to                 | (acres)   |   | Landcover                   | (acres)   | in acres    |
| Conifers)                                | 261,391   | _ | Aspen/White Birch           | 277,692   | 16300       |
| Big Woods - Hardwoods                    | 201,391   | = |                             | 277,092   | 10300       |
| (oak, maple, basswood,                   |           |   |                             |           |             |
| hickory)                                 | 18,830    | _ | Upland Deciduous Forest     | 23,387    | 4557        |
| Mixed Hardwood and Pine                  | 10,000    | - | opiand Deciduous i orest    | 20,007    | 4337        |
| (Maple, White Pine,                      |           |   | Upland Conifer-Deciduous    |           |             |
| Basswood, etc)                           | 59,860    |   | mix                         | 5,293     | (54567)     |
| White Pine & Mixed White                 | 59,000    | = |                             | 5,295     | (54567)     |
|  | 100 570   |   | Lipland Capitar Faraat Dina | 67.050    | (09600)     |
| Pine and Red Pine                        | 166,570   | = | Upland Conifer Forest, Pine | 67,950    | (98620)     |
| Jack Pine Barrens and                    |           |   | Linland Chruib              | 101 450   | 44070       |
| Openings                                 | 56,583    | = | Upland Shrub                | 101,459   | 44876       |
| Circ 39 Type 5, Circ39 = 90,             | E0 000    |   | Aquatia                     |           | 4011        |
| Lakes                                    | 52,293    | = | Aquatic                     | 56,604    | 4311        |
| Circ39 Types 1-4 & Wet                   | 00.057    |   | Manah                       | 0 701     | (10000)     |
| Prairie                                  | 23,657    | = | Marsh                       | 6,731     | (16926)     |
|  |           |   | Lowland Conifer-Deciduous   |           |             |
| Circ 39 Type 7 & River                   | 00.405    |   | mix, Lowland Deciduous      |           |             |
| Bottom Forest                            | 39,105    | = | Forest                      | 17,651    | (21454)     |
| Circ39 Type 8 & Conifer                  |           |   |                             |           | ((          |
| Bogs and Swamps                          | 260,017   |   | Lowland Conifer Forest      | 92,329    | (167689)    |
| Circ39 Type 6                            | 64,872    | = | Lowland Shrub               | 95,535    | 30663       |
|  |           |   |                             |           |             |
| No Similar Presettlement                 |           |   | 20' buffer of MnDOT         |           |             |
| Cover Class                              | 0         | = | Railroads - Moderate Impact | 1,190     | 1190        |
| No Similar Presettlement                 |           |   | 2007 DNR Mine Feature       |           | 07/57       |
| Cover Class                              | 0         | = | Shapefile - High Impact     | 37,157    | 37157       |
| No Similar Presettlement                 |           |   | 2007 DNR Mine Feature       |           |             |
| Cover Class                              | 0         | = | Shapefile - Moderate Impact | 78,626    | 78626       |
| No Similar Presettlement                 |           |   |                             |           |             |
| Cover Class                              | 0         | = | Cropland                    | 21,914    | 21914       |
| No Similar Presettlement                 |           |   |                             |           |             |
| Cover Class                              | 0         | = | Developed                   | 4,776     | 4776        |
| No Similar Presettlement                 |           |   |                             |           |             |
| Cover Class                              | 0         | = | Grassland                   | 64,931    | 64931       |
| No Similar Presettlement                 |           |   | USGS NLCD 2001 - Barren     |           |             |
| Cover Class                              | 0         | = | Land (Rock/Sand/Clay)       | 8,695     | 8695        |
| No Similar Presettlement                 |           |   | USGS NLCD 2001 -            |           |             |
| Cover Class                              | 0         | = | Developed High Intensity    | 1,577     | 1577        |
| No Similar Presettlement                 |           |   | USGS NLCD 2001 -            |           |             |
| Cover Class                              | 0         | = | Developed Low Intensity     | 10,728    | 10728       |
| No Similar Presettlement                 |           |   | USGS NLCD 2001 -            | , -       |             |
| Cover Class                              | 0         | = | Developed Medium Intensity  | 4,498     | 4498        |
| No Similar Presettlement                 | 0         | - | USGS NLCD 2001 -            | -,-00     | ++30        |
| Cover Class                              | 0         | = | Developed Open Space        | 23,976    | 23976       |
|  |           | - |                             |           | 23970       |
| TOTAL <sup>3</sup>                       | 1,003,178 |   | TOTAL <sup>3</sup>          | 1,002,698 |             |

<sup>1</sup> Presettlement Cover Types derived from Marschner/PLS data and NWI (see Methods)

<sup>2</sup> Current Condition Types - USGS NLCD 2001 for developed and GAP data for Natural areas (see Methods)

<sup>3</sup> Discrepancy in Presettlement versus Current Acreage Totals is an artifact of differing GIS datasets. The discrepancy is 480 acres, or less than 0.05% of the study area acreage, and is not a significant error.

| Table 6. Summary Pi                               | resettle | ement - Current Vegetation Cover Crossw | alk and Acreage | Chang | e with CWCS Level 2 Types for Wildlife Utiliz | zation       |                |
|---|----------|---|-----------------|-------|---|--------------|----------------|
| CWCS Level 2 Vegetation                           |          | Predevelopment Landcover <sup>1</sup>   | Area (acres)    |       | Current Conditions Landcover <sup>2</sup>     | Area (acres) | Change (acres) |
| Forest - Upland Deciduous (Aspen)                 | =        | Aspen-Birch (trending to Conifers)      | 261,391         | =     | Aspen/White Birch                             | 277,692      | 16,300         |
|   |          | Big Woods - Hardwoods (oak, maple,      |                 |       |   |              |                |
| Forest - Upland Deciduous (Hardwood)              | =        | basswood, hickory)                      | 18,830          | =     | Upland Deciduous Forest                       | 23,387       | 4,557          |
| Forest - Upland Deciduous (Hardwood) and Upland   |          | Mixed Hardwood and Pine (Maple, White   |                 |       |   |              |                |
| Forest Conifer                                    | =        | Pine, Basswood, etc)                    | 59,860          | =     | Upland Conifer-Deciduous mix                  | 5,293        | -54,567        |
|   |          | White Pine & Mixed White Pine and Red   |                 |       |   |              |                |
| Forest - Upland Conifer                           | =        | Pine                                    | 166,570         | =     | Upland Conifer Forest, Pine                   | 67,950       | -98,620        |
| Shrub/Woodland - Upland                           | =        | Jack Pine Barrens and Openings          | 56,583          | =     | Upland Shrub                                  | 101,459      | 44,876         |
| Lake - Deep; Lake - Shallow; River - Headwater to |          |   |                 |       |   |              |                |
| Large; River - Very Large                         | =        | Circ 39 Type 5, Circ39 = 90, Lakes      | 52,293          | =     | Aquatic                                       | 56,604       | 4,311          |
| Wetland - Nonforest                               | =        | Circ39 Types 1-4 & Wet Prairie          | 23,657          | =     | Marsh   | 6,731        | -16,926        |
|   |          |   |                 |       | Lowland Conifer-Deciduous mix, Lowland        |              |                |
| Forest - Lowland Deciduous                        | =        | Circ 39 Type 7 & River Bottom Forest    | 39,105          | =     | Deciduous Forest                              | 17,651       | -21,454        |
|   |          | Circ39 Type 8 & Conifer Bogs and        |                 |       |   |              |                |
| Forest - Lowland Conifer                          | =        | Swamps                                  | 260,017         | =     | Lowland Conifer Forest                        | 92,329       | -167,689       |
| Shrub - Lowland                                   | =        | Circ39 Type 6                           | 64,872          | =     | Lowland Shrub                                 | 95,535       | 30,663         |
|   |          |   |                 |       | 20' buffer of MnDOT Railroads - Moderate      |              |                |
| Developed   | =        | No Similar Presettlement Cover Class    | 0               | =     | Impact  | 1,190        | 1,190          |
|   |          |   |                 |       | 2007 DNR Mine Feature Shapefile - High        |              |                |
| Developed   | =        | No Similar Presettlement Cover Class    | 0               | =     | Impact  | 37,157       | 37,157         |
|   |          |   |                 |       | 2007 DNR Mine Feature Shapefile -             |              |                |
| Developed   | =        | No Similar Presettlement Cover Class    | 0               | =     | Moderate Impact                               | 78,626       | 78,626         |
| Cropland  | =        | No Similar Presettlement Cover Class    | 0               | =     | Cropland                                      | 21,914       | 21,914         |
| Developed   | =        | No Similar Presettlement Cover Class    | 0               | =     | Developed                                     | 4,776        | 4,776          |
| Surrogate Grassland                               | =        | No Similar Presettlement Cover Class    | 0               | =     | Grassland                                     | 64,931       | 64,931         |
|   |          |   |                 |       | USGS NLCD 2001 - Barren Land                  |              |                |
| No Similar CWCS Level 2 Class                     | =        | No Similar Presettlement Cover Class    | 0               | =     | (Rock/Sand/Clay)                              | 8,695        | 8,695          |
|   |          |   |                 |       | USGS NLCD 2001 - Developed High               |              |                |
| Developed   | =        | No Similar Presettlement Cover Class    | 0               | =     | Intensity                                     | 1,577        | 1,577          |
|   | 1        |   |                 |       |   | 10 700       |                |
| Developed   | =        | No Similar Presettlement Cover Class    | 0               | =     | USGS NLCD 2001 - Developed Low Intensity      | 10,728       | 10,728         |
|   | 1        |   |                 |       | USGS NLCD 2001 - Developed Medium             | 4 400        |                |
| Developed   | =        | No Similar Presettlement Cover Class    | 0               | =     | Intensity                                     | 4,498        | 4,498          |
| Developed   |          | No Similar Presettlement Cover Class    | 0               |       | USCS NI CD 2001 Developed Open Street         | 00.076       | 00.070         |
| Developed   | =        |   | -               | =     | USGS NLCD 2001 - Developed Open Space         | 23,976       | 23,976         |
|   |          | TOTAL <sup>3</sup>                      | 1,003,178       |       | TOTAL <sup>3</sup>                            | 1,002,698    |                |

<sup>1</sup> Predevelopment Cover Types derived from Marschner/PLS data and NWI (see Methods)

<sup>2</sup> Current Condition Cover Types derived from USGS NLCD 2001 for developed cover and GAP Landcover data for Natural/Non-developed areas (see Methods) <sup>3</sup> Discrepancy in Presettlement versus Current Acreage Totals is an artifact of analysis of differing GIS datasets. The discrepancy is 480 acres, or less than 0.05% of the study area acreage, and is not a significant error.

|   | Gain (loss) in |
|---|----------------|
| CWCS Level 2 Vegetation                           | acres          |
| Forest - Upland Deciduous (Aspen)                 | 16300.2        |
|   |                |
| Forest - Upland Deciduous (Hardwood)              | 4556.7         |
| Forest - Upland Deciduous (Hardwood) and Upland   |                |
| Forest Conifer                                    | (54566.9)      |
|   |                |
| Forest - Upland Conifer                           | (98620.1)      |
| Shrub/Woodland - Upland                           | 44876.4        |
| Lake - Deep; Lake - Shallow; River - Headwater to |                |
| Large; River - Very Large                         | 4310.6         |
| Wetland - Nonforest                               | (16926.4)      |
|   |                |
| Forest - Lowland Deciduous                        | (21454.2)      |
| Forest - Lowland Conifer                          | (167688.6)     |
| Shrub - Lowland                                   | 30662.9        |
| Cropland  | 21914.0        |
| Surrogate Grassland                               | 64931.2        |
| Developed   | 162528.4       |
| Other, With No Similar CWCS Level 2 Class         | 8695.2         |

# Table 7. Summary Presettlement - Current Conditions Change in CWCS Level 2 Types

# Table 8. Presettlement and Current Vegetation Cover on the Keetac Expansion Project

|                                  |          |   |                                 |          | Gain                                  |
|----------------------------------|----------|---|---------------------------------|----------|---------------------------------------|
| Presettlement                    | Area     |   | Current Conditions              | Area     | (loss)                                |
| Landcover                        | (acres)  |   | Landcover                       | (acres)  | in acres                              |
| Aspen-Birch (trending to         | 4,844.1  | = | Aspen/White Birch               | 1,108.5  | (3735.6)                              |
|                                  | , -      |   |                                 | ,        | ()                                    |
| Big Woods - Hardwoods & Mixed    |          |   |                                 |          |                                       |
| Hardwood and Pine (Maple,        |          |   |                                 |          |                                       |
| White Pine, Basswood, etc)       | 1,055.3  | = | Upland Deciduous Forest         | 53.1     | (1002.3)                              |
| White Pine & Mixed White Pine    | ,        |   |                                 |          | · · · · · · · · · · · · · · · · · · · |
| and Red Pine                     | 775.0    | = | Upland Conifer Forest & Pine    | 24.3     | (750.7)                               |
|                                  |          |   |                                 |          | · · · ·                               |
| Jack Pine Barrens and Openings   | 0        | = | Upland Shrub                    | 666.3    | 666.3                                 |
| Circ39 = 5, Circ39 = 90, Lakes   | 227.3    |   | Aquatic                         | 287.2    | 59.8                                  |
|                                  |          |   |                                 |          |                                       |
| Circ 39 Types 1-4 & Wet Prairie  | 1,002.1  | = | Marsh                           | 23.5     | (978.6)                               |
|                                  |          |   |                                 |          |                                       |
| Circ39 = 7 & River Bottom Forest | 146.5    | = | Lowland Deciduous Forest        | 3.2      | (143.3)                               |
| Circ39 = 8 & Conifer Bogs and    |          |   |                                 |          |                                       |
| Swamps                           | 4,933.3  | = | Lowland Conifer Forest          | 14.1     | (4919.2)                              |
| Circ39 = 6                       | 489.3    | = | Lowland Shrub                   | 262.1    | (227.2)                               |
| No Similar Presettlement Cover   |          |   | 20' buffer of MnDOT Railroads - |          |                                       |
| Class                            | 0        | = | Moderate Impact                 | 2.3      | 2.3                                   |
| No Similar Presettlement Cover   |          |   | 2007 DNR Mine Feature           |          |                                       |
| Class                            | 0        | = | Shapefile - High Impact         | 2,265.5  | 2265.5                                |
| No Similar Presettlement Cover   |          |   | 2007 DNR Mine Feature           |          |                                       |
| Class                            | 0        | = | Shapefile - Moderate Impact     | 8,129.4  | 8129.4                                |
| No Similar Presettlement Cover   |          |   |                                 |          |                                       |
| Class                            | 0        | = | Cropland                        | 10.4     | 10.4                                  |
| No Similar Presettlement Cover   |          |   |                                 |          |                                       |
| Class                            | 0        | = | Developed                       | 79.3     | 79.3                                  |
| No Similar Presettlement Cover   |          |   |                                 |          |                                       |
| Class                            | 0        | = | Grassland                       | 132.4    | 132.4                                 |
| No Similar Presettlement Cover   |          |   |                                 |          |                                       |
| Class                            | 0        | = | Non-Vegetated                   | 11.8     | 11.8                                  |
| No Similar Presettlement Cover   |          |   | USGS NLCD 2001 - Barren         |          |                                       |
| Class                            | 0        | = | Land (Rock/Sand/Clay)           | 360.3    | 360.3                                 |
| No Similar Presettlement Cover   |          |   | USGS NLCD 2001 - Developed      |          |                                       |
| Class                            | 0        | = | Low Intensity                   | 8.2      | 8.2                                   |
| No Similar Presettlement Cover   |          |   | USGS NLCD 2001 - Developed      |          |                                       |
| Class                            | 0        | = | Medium Intensity                | 1.4      | 1.4                                   |
| No Similar Presettlement Cover   |          |   | USGS NLCD 2001 - Developed      |          |                                       |
| Class                            | 0        | = | Open Space                      | 29.7     | 29.7                                  |
| TOTAL                            | 13,472.9 |   | TOTAL                           | 13,472.9 |                                       |

## Table 9. Development Impacts on Presettlement Cover Types for Study Area and Keetac Expansion Project

| Presettlement          |   |  | Study      | Keetac  | Keetac<br>Contribution |
|------------------------|---|--|------------|---------|------------------------|
| Landcover              | Data  |  | (acres)    | (acres) | (%)                    |
|                        | High Impact   |  |            |         |                        |
|                        | 2007 DNR Mine Feature Shapefile - Moderate Impact   |  | 23,787.5   | 3,291.9 | 14%                    |
|                        | 2007 DNR Mine Feature Shapefile - High Impact   |  |            |         | 7%                     |
|                        | USGS NLCD 2001 - Developed Low Intensity  |  | ,          | -       | 0%                     |
|                        | USGS NLCD 2001 - Developed Medium Intensity   |  |            | 0.0     | 0%                     |
|                        | Count of USGS NLCD 2001 - Developed High Intensity  | Total  |            | 3 925 0 | 0%<br>10%              |
| Aspen-Birch            | Moderate Impact   | Total.   | 57,992.1   | 5,925.0 | 10 /8                  |
| (trending to Conifers) | USGS NLCD 2001 - Barren Land (Rock/Sand/Clay)   |  | 1.224.4    | 151.0   | 12%                    |
| (                      | USGS NLCD 2001 - Cultivated Crops   |  | 9,159.5    | 6.6     | 0%                     |
|                        | USGS NLCD 2001 - Developed Open Space   |  | 10,002.9   | 44.5    | 0%                     |
|                        | USGS NLCD 2001 - Developed Grassland  |  | 24,773.7   | 62.9    | 0%                     |
|                        | 20' buffer of MnDOT Railroads - Moderate Impact   |  |            | 0.0     | 0%                     |
|                        |   | Total:   | 45,534.0   | 265.1   | 1%                     |
|                        |   | d Total:   | 83,526.1   | 4,190.0 | 5%                     |
|                        | High Impact   | I  | 170.0      |         | 1 <b>3</b> ~ /         |
|                        | 2007 DNR Mine Feature Shapefile - Moderate Impact   |  |            |         | 17%                    |
|                        | 2007 DNR Mine Feature Shapefile - High Impact<br>USGS NLCD 2001 - Developed Low Intensity         |  |            |         | 1%                     |
|                        | USGS NLCD 2001 - Developed Low Intensity  |  |            |         | 0%                     |
|                        | Count of USGS NLCD 2001 - Developed Medium mensity  |  |            | 0.0     | 0%                     |
|                        |   | Total:   |            | 30.1    | 11%                    |
| Type 2, Inland Fresh   | Moderate Impact   |  |            |         |                        |
| Meadow                 | USGS NLCD 2001 - Barren Land (Rock/Sand/Clay)   |  | 77.5       | 13.5    | 17%                    |
|                        | USGS NLCD 2001 - Cultivated Crops   |  | 502.2      | 0.0     | 0%                     |
|                        | USGS NLCD 2001 - Developed Open Space   |  | 290.9      | 0.4     | 0%                     |
|                        | USGS NLCD 2001 - Developed Grassland  |  |            |         | 0%                     |
|                        | 20' buffer of MnDOT Railroads - Moderate Impact   | <b>T</b>   |            |         | 0%                     |
|                        |   | lotal:   | 1,257.2    | 14.7    | 1%                     |
|                        | Gran  | d Total:   | 1,534.0    | 44.8    | 3%                     |
|                        | High Impact   |  |            |         |                        |
|                        | 2007 DNR Mine Feature Shapefile - Moderate Impact   |  | 503.1      | 148.1   | 29%                    |
|                        | 2007 DNR Mine Feature Shapefile - High Impact   |  |            |         | 7%                     |
|                        | USGS NLCD 2001 - Developed Low Intensity  |  |            |         | 0%                     |
|                        | USGS NLCD 2001 - Developed Medium Intensity<br>Count of USGS NLCD 2001 - Developed High Intensity |  |            | 0.0     | 0%                     |
|                        | Count of 0303 NECD 2001 - Developed High Intensity  | (acres)         (acres)           23,787.5         3,291.9           9,164.7         631.3           3,159.0         1.8           1,402.2         0.0           478.6 | 26%        |         |                        |
| Type 3, Inland Shallow | Moderate Impact   | i otali.   | 000.0      | 100.7   | 20/0                   |
| Fresh Marsh            | USGS NLCD 2001 - Barren Land (Rock/Sand/Clay)   |  | 50.5       | 27.3    | 54%                    |
|                        | USGS NLCD 2001 - Cultivated Crops   |  |            |         | 2%                     |
|                        | USGS NLCD 2001 - Developed Open Space   |  | 122.1      | 8.9     | 7%                     |
|                        | USGS NLCD 2001 - Developed Grassland  |  | 154.3      | 0.1     | 0%                     |
|                        | 20' buffer of MnDOT Railroads - Moderate Impact   |  |            |         | 0%                     |
|                        |   | Total:   | 501.7      | 39.8    | 8%                     |
|                        |   | d Total:   | 1,071.3    | 190.5   | 18%                    |
|                        | High Impact   |  |            |         | -                      |
|                        | 2007 DNR Mine Feature Shapefile - Moderate Impact   |  | 501.3      | 46.2    | 9%                     |
|                        | 2007 DNR Mine Feature Shapefile - High Impact   |  | 344.9      | 13.4    | 4%                     |
|                        | USGS NLCD 2001 - Developed Low Intensity<br>USGS NLCD 2001 - Developed Medium Intensity           |  | 6.5<br>1.5 | 0.0     | 0%                     |
|                        | Count of USGS NLCD 2001 - Developed Medium Intensity  |  | 1.5<br>0.8 | 0.0     | 0%<br>0%               |
|                        |   | Total:   | 855.0      | 59.6    | 7%                     |
| Type 4, Inland Deep    | Moderate Impact   |  | 20010      | 00.0    | . /0                   |
| Fresh Marsh            | USGS NLCD 2001 - Barren Land (Rock/Sand/Clay)   |  | 35.9       | 7.9     | 22%                    |
|                        | USGS NLCD 2001 - Cultivated Crops   |  | 24.1       | 0.0     | 0%                     |
|                        | USGS NLCD 2001 - Developed Open Space   |  | 39.2       | 0.2     | 0%                     |
|                        | USGS NLCD 2001 - Developed Grassland  |  | 53.5       | 0.3     | 1%                     |
|                        | 20' buffer of MnDOT Railroads - Moderate Impact   |  | 1.9        | 0.0     | 0%                     |
|                        |   | Total:   | 154.6      | 8.4     | 5%                     |
|                        |   |  |            |         |                        |

## Table 9. Development Impacts on Presettlement Cover Types for Study Area and Keetac Expansion Project

| Presettlement          |  |       | Study   | Keetac  | Keetac<br>Contribution  |
|------------------------|--|-------|---|---|---|
| Landcover              | Data   |       | (acres)   | (acres)   | (%)   |
|                        | High Impact  |       | ()  | ()  | ()-7  |
|                        | 2007 DNR Mine Feature Shapefile - Moderate Impact  |       | 873.8   | 15.8  | 2%  |
|                        | 2007 DNR Mine Feature Shapefile - High Impact  |       | 10.0  | 0.0   | 0%  |
|                        | USGS NLCD 2001 - Developed Low Intensity   |       | 34.1  | 0.0   | 0%  |
|                        | USGS NLCD 2001 - Developed Medium Intensity  |       | 10.0  | 0.0   | 0%  |
|                        | Count of USGS NLCD 2001 - Developed High Intensity   |       | 3.3   |   | 0%  |
|                        | Т  | otal: | 931.3   | 15.8  | 2%  |
| Type 5, Inland Open    | Moderate Impact  |       |   |   |   |
| Fresh Water            | USGS NLCD 2001 - Barren Land (Rock/Sand/Clay)  |       | 40.4  | 10.3  | 25%   |
|                        | USGS NLCD 2001 - Cultivated Crops  |       | 25.6  | 0.0   | 0%  |
|                        | USGS NLCD 2001 - Developed Open Space  |       | 135.0   | 4.0   | 3%  |
|                        | USGS NLCD 2001 - Developed Grassland   |       | 101.3   | 3.4   | 3%  |
|                        | 20' buffer of MnDOT Railroads - Moderate Impact  | otal: | 0.8<br><b>303.1</b>   | 0.0<br>17.6   | 0%<br>6%  |
|                        |  | otar: | 303.1   | 17.0  | 0%  |
|                        | Grand To   | otal: | 1,234.4   | 33.5  | 3%  |
|                        | High Impact  |       |   |   |   |
|                        | 2007 DNR Mine Feature Shapefile - Moderate Impact  |       | 1,767.0   | 301.2   | 17%   |
|                        | 2007 DNR Mine Feature Shapefile - High Impact  |       | 234.5   | 8.0   | 3%  |
|                        | USGS NLCD 2001 - Developed Low Intensity   |       | 248.3   | 0.6   | 0%  |
|                        | USGS NLCD 2001 - Developed Medium Intensity  |       | 37.0  | 0.0   | 0%  |
|                        | Count of USGS NLCD 2001 - Developed High Intensity   |       | 14.7  |   | 0%  |
|                        |  | otal: | 2,301.5   | 309.8   | 13%   |
| Type 6, Shrub Swamp    | Moderate Impact USGS NLCD 2001 - Barren Land (Rock/Sand/Clay)  |       | 283.7   | 19.3  | 7%  |
|                        | USGS NLCD 2001 - Darren Land (Nock/Sand/Clay)  |       | 616.8   | 0.1   | 0%  |
|                        | USGS NLCD 2001 - Developed Open Space  |       | 1,344.5   | 1.3   | 0%  |
|                        | USGS NLCD 2001 - Developed Grassland   |       | 1,305.5   | 0.3   | 0%  |
|                        | 20' buffer of MnDOT Railroads - Moderate Impact  |       | 97.1  | 0.8   | 1%  |
|                        | · · ·  | otal: | 3,647.5   | 21.8  | 1%  |
|                        |  |       |   | 004.0   | 00/   |
|                        | Grand Te   | otal: | 5,949.0   | 331.6   | 6%  |
|                        | 2007 DNR Mine Feature Shapefile - Moderate Impact  |       | 1,219.2   | 142.2   | 12%   |
|                        | 2007 DNR Mine Feature Shapefile - High Impact  |       | 78.9  | 0.0   | 0%  |
|                        | USGS NLCD 2001 - Developed Low Intensity   |       | 60.9  | 0.0   | 0%  |
|                        | USGS NLCD 2001 - Developed Medium Intensity  |       | 2.0   | 0.0   | 0%  |
|                        | Count of USGS NLCD 2001 - Developed High Intensity   |       | 0.0   |   | 0%  |
|                        |  | otal: | 1,361.0   |   | 10%   |
| Turne 7 Weeded Cureman | Moderate Impact  |       |   | 142.2   | 10/0  |
|                        |  |       | ,   | 142.2   | 1070  |
| Type 7, Wooded Swamp   | USGS NLCD 2001 - Barren Land (Rock/Sand/Clay)  |       | 94.1  | 1.3   | 1%  |
| Type 7, wooded Swamp   | USGS NLCD 2001 - Barren Land (Rock/Sand/Clay)<br>USGS NLCD 2001 - Cultivated Crops   |       | 94.1<br>83.5  | 1.3<br>0.0  | 1%<br>0%  |
| Type 7, wooded Swamp   | USGS NLCD 2001 - Barren Land (Rock/Sand/Clay)<br>USGS NLCD 2001 - Cultivated Crops<br>USGS NLCD 2001 - Developed Open Space  |       | 94.1<br>83.5<br>343.7   | 1.3<br>0.0<br>0.2   | 1%<br>0%  |
| Type 7, wooded Swamp   | USGS NLCD 2001 - Barren Land (Rock/Sand/Clay)<br>USGS NLCD 2001 - Cultivated Crops<br>USGS NLCD 2001 - Developed Open Space<br>USGS NLCD 2001 - Developed Grassland  |       | 94.1<br>83.5<br>343.7<br>248.1  | 1.3<br>0.0<br>0.2<br>0.4  | 1%<br>0%<br>0%  |
| Type 7, wooded Swamp   | USGS NLCD 2001 - Barren Land (Rock/Sand/Clay)<br>USGS NLCD 2001 - Cultivated Crops<br>USGS NLCD 2001 - Developed Open Space<br>USGS NLCD 2001 - Developed Grassland<br>20' buffer of MnDOT Railroads - Moderate Impact   |       | 94.1<br>83.5<br>343.7<br>248.1<br>23.4  | 1.3<br>0.0<br>0.2<br>0.4<br>0.0   | 1%<br>0%<br>0%<br>0%  |
| Type 7, wooded Swamp   | USGS NLCD 2001 - Barren Land (Rock/Sand/Clay)<br>USGS NLCD 2001 - Cultivated Crops<br>USGS NLCD 2001 - Developed Open Space<br>USGS NLCD 2001 - Developed Grassland<br>20' buffer of MnDOT Railroads - Moderate Impact   | otal: | 94.1<br>83.5<br>343.7<br>248.1  | 1.3<br>0.0<br>0.2<br>0.4  | 1%<br>0%<br>0%<br>0%  |
| Type 7, wooded Swamp   | USGS NLCD 2001 - Barren Land (Rock/Sand/Clay)<br>USGS NLCD 2001 - Cultivated Crops<br>USGS NLCD 2001 - Developed Open Space<br>USGS NLCD 2001 - Developed Grassland<br>20' buffer of MnDOT Railroads - Moderate Impact   |       | 94.1<br>83.5<br>343.7<br>248.1<br>23.4  | 1.3<br>0.0<br>0.2<br>0.4<br>0.0   | 1%<br>0%<br>0%  |
| Type 7, wooded Swamp   | USGS NLCD 2001 - Barren Land (Rock/Sand/Clay)<br>USGS NLCD 2001 - Cultivated Crops<br>USGS NLCD 2001 - Developed Open Space<br>USGS NLCD 2001 - Developed Grassland<br>20' buffer of MnDOT Railroads - Moderate Impact<br>Grand Te<br>High Impact  |       | 94.1<br>83.5<br>343.7<br>248.1<br>23.4<br><b>792.7</b>  | 1.3<br>0.0<br>0.2<br>0.4<br>0.0<br><b>1.8</b>   | 1%<br>0%<br>0%<br>0%<br>0%  |
| Type 7, wooded Swamp   | USGS NLCD 2001 - Barren Land (Rock/Sand/Clay)<br>USGS NLCD 2001 - Cultivated Crops<br>USGS NLCD 2001 - Developed Open Space<br>USGS NLCD 2001 - Developed Grassland<br>20' buffer of MnDOT Railroads - Moderate Impact<br><b>Grand Te</b><br><b>High Impact</b><br>2007 DNR Mine Feature Shapefile - Moderate Impact   |       | 94.1<br>83.5<br>343.7<br>248.1<br>23.4<br><b>792.7</b>  | 1.3<br>0.0<br>0.2<br>0.4<br>0.0<br><b>1.8</b>   | 1%<br>0%<br>0%<br>0%<br>0%  |
| Type 7, wooded Swamp   | USGS NLCD 2001 - Barren Land (Rock/Sand/Clay)<br>USGS NLCD 2001 - Cultivated Crops<br>USGS NLCD 2001 - Developed Open Space<br>USGS NLCD 2001 - Developed Grassland<br>20' buffer of MnDOT Railroads - Moderate Impact<br><b>Grand Te</b><br><b>High Impact</b><br>2007 DNR Mine Feature Shapefile - Moderate Impact<br>2007 DNR Mine Feature Shapefile - High Impact  |       | 94.1<br>83.5<br>343.7<br>248.1<br>23.4<br><b>792.7</b><br><b>2,153.7</b><br>1,540.0<br>181.9  | 1.3<br>0.0<br>0.2<br>0.4<br>0.0<br>1.8<br>144.1<br>334.3<br>0.0   | 1%<br>0%<br>0%<br>0%<br>0%<br><b>0%</b><br><b>22%</b><br>0%                             |
| Type 7, wooded Swamp   | USGS NLCD 2001 - Barren Land (Rock/Sand/Clay)<br>USGS NLCD 2001 - Cultivated Crops<br>USGS NLCD 2001 - Developed Open Space<br>USGS NLCD 2001 - Developed Grassland<br>20' buffer of MnDOT Railroads - Moderate Impact<br><b>Grand Te</b><br><b>High Impact</b><br>2007 DNR Mine Feature Shapefile - Moderate Impact<br>2007 DNR Mine Feature Shapefile - High Impact<br>USGS NLCD 2001 - Developed Low Intensity  |       | 94.1<br>83.5<br>343.7<br>248.1<br>23.4<br><b>792.7</b><br><b>2,153.7</b><br>1,540.0<br>181.9<br>179.7   | 1.3<br>0.0<br>0.2<br>0.4<br>0.0<br>1.8<br>144.1<br>334.3<br>0.0<br>0.0  | 1%<br>0%<br>0%<br>0%<br>0%<br>7%<br>22%<br>0%   |
| Type 7, wooded Swamp   | USGS NLCD 2001 - Barren Land (Rock/Sand/Clay)<br>USGS NLCD 2001 - Cultivated Crops<br>USGS NLCD 2001 - Developed Open Space<br>USGS NLCD 2001 - Developed Grassland<br>20' buffer of MnDOT Railroads - Moderate Impact<br><b>Grand To</b><br><b>High Impact</b><br>2007 DNR Mine Feature Shapefile - Moderate Impact<br>2007 DNR Mine Feature Shapefile - High Impact<br>USGS NLCD 2001 - Developed Low Intensity<br>USGS NLCD 2001 - Developed Medium Intensity   |       | 94.1<br>83.5<br>343.7<br>248.1<br>23.4<br><b>792.7</b><br><b>2,153.7</b><br>1,540.0<br>181.9<br>179.7<br>9.3  | 1.3<br>0.0<br>0.2<br>0.4<br>0.0<br>1.8<br>144.1<br>334.3<br>0.0   | 1%<br>0%<br>0%<br>0%<br>0%<br>0%<br>22%<br>0%<br>0%<br>0%                               |
| Type 7, wooded Swamp   | USGS NLCD 2001 - Barren Land (Rock/Sand/Clay)<br>USGS NLCD 2001 - Cultivated Crops<br>USGS NLCD 2001 - Developed Open Space<br>USGS NLCD 2001 - Developed Grassland<br>20' buffer of MnDOT Railroads - Moderate Impact<br><b>Grand To</b><br><b>High Impact</b><br>2007 DNR Mine Feature Shapefile - Moderate Impact<br>2007 DNR Mine Feature Shapefile - High Impact<br>USGS NLCD 2001 - Developed Low Intensity<br>USGS NLCD 2001 - Developed Medium Intensity<br>Count of USGS NLCD 2001 - Developed High Intensity   | otal: | 94.1<br>83.5<br>343.7<br>248.1<br>23.4<br><b>792.7</b><br><b>2,153.7</b><br>1,540.0<br>181.9<br>179.7<br>9.3<br>3.5   | 1.3           0.0           0.2           0.4           0.0           148           334.3           0.0           0.0           0.0   | 1%<br>0%<br>0%<br>0%<br>0%<br>7%<br>22%<br>0%<br>0%<br>0%                               |
| Type 7, wooded Swamp   | USGS NLCD 2001 - Barren Land (Rock/Sand/Clay)<br>USGS NLCD 2001 - Cultivated Crops<br>USGS NLCD 2001 - Developed Open Space<br>USGS NLCD 2001 - Developed Grassland<br>20' buffer of MnDOT Railroads - Moderate Impact<br><b>Grand To</b><br><b>High Impact</b><br>2007 DNR Mine Feature Shapefile - Moderate Impact<br>2007 DNR Mine Feature Shapefile - High Impact<br>USGS NLCD 2001 - Developed Low Intensity<br>USGS NLCD 2001 - Developed Medium Intensity<br>Count of USGS NLCD 2001 - Developed High Intensity   |       | 94.1<br>83.5<br>343.7<br>248.1<br>23.4<br><b>792.7</b><br><b>2,153.7</b><br>1,540.0<br>181.9<br>179.7<br>9.3  | 1.3<br>0.0<br>0.2<br>0.4<br>0.0<br>1.8<br>144.1<br>334.3<br>0.0<br>0.0  | 1%<br>0%<br>0%<br>0%<br>0%<br>7%<br>22%<br>0%<br>0%<br>0%                               |
| Type 8, Bog            | USGS NLCD 2001 - Barren Land (Rock/Sand/Clay)<br>USGS NLCD 2001 - Cultivated Crops<br>USGS NLCD 2001 - Developed Open Space<br>USGS NLCD 2001 - Developed Grassland<br>20' buffer of MnDOT Railroads - Moderate Impact<br><b>Grand To</b><br><b>High Impact</b><br>2007 DNR Mine Feature Shapefile - Moderate Impact<br>2007 DNR Mine Feature Shapefile - High Impact<br>USGS NLCD 2001 - Developed Low Intensity<br>USGS NLCD 2001 - Developed Medium Intensity<br>Count of USGS NLCD 2001 - Developed High Intensity<br><b>Koderate Impact</b>   | otal: | 94.1<br>83.5<br>343.7<br>248.1<br>23.4<br><b>792.7</b><br><b>2,153.7</b><br>1,540.0<br>181.9<br>179.7<br>9.3<br>3.5<br><b>1,914.5</b>   | 1.3         0.0         0.2         0.4         0.0         1.8         144.1         334.3         0.0         0.0         0.0         334.3   | 1%<br>0%<br>0%<br>0%<br>0%<br>7%<br>22%<br>0%<br>0%<br>0%<br>0%<br>17%                  |
|                        | USGS NLCD 2001 - Barren Land (Rock/Sand/Clay)<br>USGS NLCD 2001 - Cultivated Crops<br>USGS NLCD 2001 - Developed Open Space<br>USGS NLCD 2001 - Developed Grassland<br>20' buffer of MnDOT Railroads - Moderate Impact<br><b>Grand To</b><br><b>High Impact</b><br>2007 DNR Mine Feature Shapefile - Moderate Impact<br>2007 DNR Mine Feature Shapefile - High Impact<br>USGS NLCD 2001 - Developed Low Intensity<br>USGS NLCD 2001 - Developed Medium Intensity<br>Count of USGS NLCD 2001 - Developed High Intensity<br><b>Moderate Impact</b><br>USGS NLCD 2001 - Barren Land (Rock/Sand/Clay)  | otal: | 94.1<br>83.5<br>343.7<br>248.1<br>23.4<br><b>792.7</b><br><b>2,153.7</b><br><b>1</b> ,540.0<br>181.9<br>179.7<br>9.3<br>3.5<br><b>1,914.5</b><br>147.7                                    | 1.3         0.0         0.2         0.4         0.0         1.8         144.1         334.3         0.0         0.0         334.3         0.0         0.0         0.0         0.0         0.0         0.0         0.0   | 1%<br>0%<br>0%<br>0%<br>0%<br>0%<br>22%<br>0%<br>0%<br>0%<br>0%<br>17%                  |
|                        | USGS NLCD 2001 - Barren Land (Rock/Sand/Clay)<br>USGS NLCD 2001 - Cultivated Crops<br>USGS NLCD 2001 - Developed Open Space<br>USGS NLCD 2001 - Developed Grassland<br>20' buffer of MnDOT Railroads - Moderate Impact<br><b>Grand To</b><br><b>High Impact</b><br>2007 DNR Mine Feature Shapefile - Moderate Impact<br>2007 DNR Mine Feature Shapefile - High Impact<br>USGS NLCD 2001 - Developed Low Intensity<br>USGS NLCD 2001 - Developed Medium Intensity<br>Count of USGS NLCD 2001 - Developed High Intensity<br><b>Moderate Impact</b><br>USGS NLCD 2001 - Barren Land (Rock/Sand/Clay)<br>USGS NLCD 2001 - Cultivated Crops   | otal: | 94.1<br>83.5<br>343.7<br>248.1<br>23.4<br><b>792.7</b><br><b>2,153.7</b><br><b>1,540.0</b><br>181.9<br>179.7<br>9.3<br>3.5<br><b>1,914.5</b><br>147.7<br>105.3                            | 1.3<br>0.0<br>0.2<br>0.4<br>0.0<br>1.8<br>144.1<br>334.3<br>0.0<br>0.0<br>0.0<br>334.3<br>0.0<br>0.0<br>0.0   | 1%<br>0%<br>0%<br>0%<br>0%<br>7%<br>22%<br>0%<br>0%<br>0%<br>0%<br>17%                  |
|                        | USGS NLCD 2001 - Barren Land (Rock/Sand/Clay)<br>USGS NLCD 2001 - Cultivated Crops<br>USGS NLCD 2001 - Developed Open Space<br>USGS NLCD 2001 - Developed Grassland<br>20' buffer of MnDOT Railroads - Moderate Impact<br><b>Grand To</b><br><b>High Impact</b><br>2007 DNR Mine Feature Shapefile - Moderate Impact<br>2007 DNR Mine Feature Shapefile - High Impact<br>USGS NLCD 2001 - Developed Low Intensity<br>USGS NLCD 2001 - Developed Medium Intensity<br>Count of USGS NLCD 2001 - Developed Medium Intensity<br>Count of USGS NLCD 2001 - Developed High Intensity<br>USGS NLCD 2001 - Barren Land (Rock/Sand/Clay)<br>USGS NLCD 2001 - Cultivated Crops<br>USGS NLCD 2001 - Developed Open Space  | otal: | 94.1<br>83.5<br>343.7<br>248.1<br>23.4<br><b>792.7</b><br><b>2,153.7</b><br><b>1,540.0</b><br>181.9<br>179.7<br>9.3<br>3.5<br><b>1,914.5</b><br>147.7<br>105.3<br>615.9                   | 1.3<br>0.0<br>0.2<br>0.4<br>0.0<br>1.8<br>144.1<br>334.3<br>0.0<br>0.0<br>0.0<br>334.3<br>0.0<br>0.0<br>0.0<br>0.0<br>0.0   | 1%<br>0%<br>0%<br>0%<br>0%<br>7%<br>22%<br>0%<br>0%<br>0%<br>17%                        |
|                        | USGS NLCD 2001 - Barren Land (Rock/Sand/Clay)<br>USGS NLCD 2001 - Cultivated Crops<br>USGS NLCD 2001 - Developed Open Space<br>USGS NLCD 2001 - Developed Grassland<br>20' buffer of MnDOT Railroads - Moderate Impact<br><b>Grand To</b><br><b>High Impact</b><br>2007 DNR Mine Feature Shapefile - Moderate Impact<br>2007 DNR Mine Feature Shapefile - High Impact<br>USGS NLCD 2001 - Developed Low Intensity<br>USGS NLCD 2001 - Developed Medium Intensity<br>Count of USGS NLCD 2001 - Developed Medium Intensity<br>Count of USGS NLCD 2001 - Developed High Intensity<br>USGS NLCD 2001 - Barren Land (Rock/Sand/Clay)<br>USGS NLCD 2001 - Cultivated Crops<br>USGS NLCD 2001 - Developed Open Space<br>USGS NLCD 2001 - Developed Grassland  | otal: | 94.1<br>83.5<br>343.7<br>248.1<br>23.4<br><b>792.7</b><br><b>2,153.7</b><br><b>1</b> ,540.0<br>181.9<br>179.7<br>9.3<br>3.5<br><b>1,914.5</b><br>147.7<br>105.3<br>615.9<br>315.4         | 1.3           0.0           0.2           0.4           0.0           1.8           144.1           334.3           0.0           0.0           334.3           0.0           0.0           0.0           0.0           0.0           0.0           0.0           0.0           0.0           0.0           0.0           0.0           0.0           0.0           0.0           0.0           0.0 | 1%<br>0%<br>0%<br>0%<br>0%<br>7%<br>22%<br>0%<br>0%<br>0%<br>17%                        |
|                        | USGS NLCD 2001 - Barren Land (Rock/Sand/Clay)<br>USGS NLCD 2001 - Cultivated Crops<br>USGS NLCD 2001 - Developed Open Space<br>USGS NLCD 2001 - Developed Grassland<br>20' buffer of MnDOT Railroads - Moderate Impact<br><b>Grand Te</b><br><b>High Impact</b><br>2007 DNR Mine Feature Shapefile - Moderate Impact<br>2007 DNR Mine Feature Shapefile - High Impact<br>USGS NLCD 2001 - Developed Low Intensity<br>USGS NLCD 2001 - Developed Medium Intensity<br>Count of USGS NLCD 2001 - Developed Medium Intensity<br>Count of USGS NLCD 2001 - Developed Medium Intensity<br>USGS NLCD 2001 - Barren Land (Rock/Sand/Clay)<br>USGS NLCD 2001 - Barren Land (Rock/Sand/Clay)<br>USGS NLCD 2001 - Developed Open Space<br>USGS NLCD 2001 - Developed Grassland<br>20' buffer of MnDOT Railroads - Moderate Impact | otal: | 94.1<br>83.5<br>343.7<br>248.1<br>23.4<br><b>792.7</b><br><b>2,153.7</b><br><b>1</b> ,540.0<br>181.9<br>179.7<br>9.3<br>3.5<br><b>1,914.5</b><br>147.7<br>105.3<br>615.9<br>315.4<br>23.0 | 1.3<br>0.0<br>0.2<br>0.4<br>0.0<br>1.8<br>144.1<br>334.3<br>0.0<br>0.0<br>0.0<br>334.3<br>0.0<br>0.0<br>0.0<br>0.0<br>0.0   | 1%<br>0%<br>0%<br>0%<br>0%<br>7%<br>22%<br>0%<br>0%                                     |
|                        | USGS NLCD 2001 - Barren Land (Rock/Sand/Clay)<br>USGS NLCD 2001 - Cultivated Crops<br>USGS NLCD 2001 - Developed Open Space<br>USGS NLCD 2001 - Developed Grassland<br>20' buffer of MnDOT Railroads - Moderate Impact<br><b>Grand Te</b><br><b>High Impact</b><br>2007 DNR Mine Feature Shapefile - Moderate Impact<br>2007 DNR Mine Feature Shapefile - High Impact<br>USGS NLCD 2001 - Developed Low Intensity<br>USGS NLCD 2001 - Developed Medium Intensity<br>Count of USGS NLCD 2001 - Developed Medium Intensity<br>Count of USGS NLCD 2001 - Developed Medium Intensity<br>USGS NLCD 2001 - Barren Land (Rock/Sand/Clay)<br>USGS NLCD 2001 - Barren Land (Rock/Sand/Clay)<br>USGS NLCD 2001 - Developed Open Space<br>USGS NLCD 2001 - Developed Grassland<br>20' buffer of MnDOT Railroads - Moderate Impact | otal: | 94.1<br>83.5<br>343.7<br>248.1<br>23.4<br><b>792.7</b><br><b>2,153.7</b><br><b>1</b> ,540.0<br>181.9<br>179.7<br>9.3<br>3.5<br><b>1,914.5</b><br>147.7<br>105.3<br>615.9<br>315.4         | 1.3<br>0.0<br>0.2<br>0.4<br>0.0<br>1.8<br>144.1<br>334.3<br>0.0<br>0.0<br>0.0<br>334.3<br>0.0<br>0.0<br>0.0<br>0.0<br>0.0<br>0.0<br>0.0<br>0.0<br>0.0<br>0  | 1%<br>0%<br>0%<br>0%<br>0%<br>7%<br>22%<br>0%<br>0%<br>0%<br>0%<br>0%<br>0%<br>0%<br>0% |

## Table 9. Development Impacts on Presettlement Cover Types for Study Area and Keetac Expansion Project

| Presettlement       |  | Study   | Keetac  | Keetac<br>Contributio   |
|---------------------|--|---|---|---|
| Landcover           | Data   | (acres)   | (acres)   | (%)   |
|                     | High Impact  |   |   |   |
|                     | 2007 DNR Mine Feature Shapefile - Moderate Impact  | 14,122.9  | 3,472.9   | 25%   |
|                     | 2007 DNR Mine Feature Shapefile - High Impact  | 4,061.1   | 200.0   | 5%  |
|                     | USGS NLCD 2001 - Developed Low Intensity   | 2,362.1   | 3.7   | 0%  |
|                     | USGS NLCD 2001 - Developed Medium Intensity  | 1,069.6   | 1.2   | 0%  |
|                     | Count of USGS NLCD 2001 - Developed High Intensity   | 403.0   |   | 0%  |
| Oswitten Dama and   | Total  | : 22,018.8  | 3,677.7   | 179   |
| Conifer Bogs and    | Moderate Impact  | 1 450 0   | 00.0  | 00  |
| Swamps              | USGS NLCD 2001 - Barren Land (Rock/Sand/Clay)  | 1,453.2   | 33.0  | 29  |
|                     | USGS NLCD 2001 - Cultivated Crops<br>USGS NLCD 2001 - Developed Open Space   | 5,764.1<br>5.207.9  | 0.1<br>23.6   | 0°<br>0°  |
|                     | USGS NLCD 2001 - Developed Open Space  | 5,207.9   | 23.6  | 04  |
|                     | 20' buffer of MnDOT Railroads - Moderate Impact  | 271.0   | 0.4   | 0   |
|                     | Total  |   | 0.4<br>116.6  | 0   |
|                     | Total  | . 20,220.7  | 110.0   | 0   |
|                     | Grand Total  | : 50,247.5  | 3,794.3   | 89  |
|                     | High Impact 2007 DNR Mine Feature Shapefile - Moderate Impact  | 11,234.1  | 192.5   | 29  |
|                     | 2007 DNR Mine Feature Shapefile - Moderate Impact<br>2007 DNR Mine Feature Shapefile - High Impact   | 9,508.1   | 489.8   | 5   |
|                     | USGS NLCD 2001 - Developed Low Intensity   | 1.047.2   | 469.6   | 09  |
|                     | USGS NLCD 2001 - Developed Low Intensity   | 689.9   | 0.0   | 0   |
|                     | Count of USGS NLCD 2001 - Developed High Intensity   | 195.0   | 0.2   | 09  |
| Mixed Hardwood      | Total  |   | 682.5   | 39  |
| and Pine            | Moderate Impact  | . 22,074.5  | 002.5   | 5   |
| (Maple, White Pine, | USGS NLCD 2001 - Barren Land (Rock/Sand/Clay)  | 2,006.1   | 80.6  | 49  |
| Basswood, etc)      | USGS NLCD 2001 - Cultivated Crops  | 652.0   | 0.0   | 00  |
| Bucchioca, oto,     | USGS NLCD 2001 - Developed Open Space  | 1,740.3   | 19.6  | 19  |
|                     | USGS NLCD 2001 - Developed Grassland   | 3,095.5   | 4.5   | 09  |
|                     | 20' buffer of MnDOT Railroads - Moderate Impact  | 72.8  | 1.1   | 19  |
|                     | Total  |   | 105.8   | 1   |
|                     | Grand Total  | : 30,241.1  | 788.2   | 39  |
|                     | High Impact  | · · · ·   |   |   |
|                     | 2007 DNR Mine Feature Shapefile - Moderate Impact  | 350.4   | 96.1  | 279   |
|                     | 2007 DNR Mine Feature Shapefile - High Impact  | 377.3   | 339.2   | 909   |
|                     | USGS NLCD 2001 - Developed Low Intensity   | 201.2   | 0.8   | 0   |
|                     | USGS NLCD 2001 - Developed Medium Intensity  | 100.4   | 0.1   | 09  |
|                     | Count of USGS NLCD 2001 - Developed High Intensity   | 102.3   |   | 0   |
|                     | Total<br>Moderate Impact   | : 1,131.7   | 436.2   | 39  |
| Wet Prairie         | USGS NLCD 2001 - Barren Land (Rock/Sand/Clay)  | 46.6  | 10.8  | 239   |
|                     |  | +0.0  | 10.0  | 20  |
|                     | LISGS NI CD 2001 - Cultivated Crops  | 506.0   | 0.0   | 00  |
|                     | USGS NLCD 2001 - Cultivated Crops  | 506.0<br>376.1  | 0.0   | 00  |
|                     | USGS NLCD 2001 - Developed Open Space  | 376.1   | 0.2   | 04  |
|                     | USGS NLCD 2001 - Developed Open Space<br>USGS NLCD 2001 - Developed Grassland  | 376.1<br>351.6  | 0.2<br>0.0  | 00  |
|                     | USGS NLCD 2001 - Developed Open Space  | 376.1<br>351.6<br>6.2   | 0.2   | 00  |
|                     | USGS NLCD 2001 - Developed Open Space<br>USGS NLCD 2001 - Developed Grassland<br>20' buffer of MnDOT Railroads - Moderate Impact   | 376.1<br>351.6<br>6.2<br>: <b>1,286.3</b>   | 0.2<br>0.0<br>0.0   | 0°<br>0°<br>0°<br>1'  |
|                     | USGS NLCD 2001 - Developed Open Space<br>USGS NLCD 2001 - Developed Grassland<br>20' buffer of MnDOT Railroads - Moderate Impact<br>Total  | 376.1<br>351.6<br>6.2<br>: <b>1,286.3</b>   | 0.2<br>0.0<br>0.0<br><b>11.0</b>  | 0°<br>0°<br>0°<br>1'  |
|                     | USGS NLCD 2001 - Developed Open Space<br>USGS NLCD 2001 - Developed Grassland<br>20' buffer of MnDOT Railroads - Moderate Impact<br>Total<br>Grand Total   | 376.1<br>351.6<br>6.2<br>: <b>1,286.3</b>   | 0.2<br>0.0<br>0.0<br><b>11.0</b>  | 00<br>00<br>11<br>18  |
|                     | USGS NLCD 2001 - Developed Open Space<br>USGS NLCD 2001 - Developed Grassland<br>20' buffer of MnDOT Railroads - Moderate Impact<br>Total<br>Grand Total   | 376.1<br>351.6<br>6.2<br>: <b>1,286.3</b><br>: <b>2,418.0</b>   | 0.2<br>0.0<br>11.0<br>447.2   | 00<br>00<br>11<br>18  |
|                     | USGS NLCD 2001 - Developed Open Space<br>USGS NLCD 2001 - Developed Grassland<br>20' buffer of MnDOT Railroads - Moderate Impact<br>Total<br>Grand Total<br>High Impact<br>2007 DNR Mine Feature Shapefile - Moderate Impact   | 376.1<br>351.6<br>6.2<br>: <b>1,286.3</b><br>: <b>2,418.0</b><br>788.2  | 0.2<br>0.0<br>11.0<br>447.2<br>58.5   |   |
|                     | USGS NLCD 2001 - Developed Open Space<br>USGS NLCD 2001 - Developed Grassland<br>20' buffer of MnDOT Railroads - Moderate Impact<br>Total<br>Grand Total<br>High Impact<br>2007 DNR Mine Feature Shapefile - Moderate Impact<br>2007 DNR Mine Feature Shapefile - High Impact  | 376.1<br>351.6<br>6.2<br><b>1,286.3</b><br>: <b>2,418.0</b><br>788.2<br>652.4   | 0.2<br>0.0<br>11.0<br>447.2<br>58.5<br>580.8  | 0°<br>0°<br>1'<br>18<br>7'<br>89  |
|                     | USGS NLCD 2001 - Developed Open Space<br>USGS NLCD 2001 - Developed Grassland<br>20' buffer of MnDOT Railroads - Moderate Impact<br>Total<br><i>High Impact</i><br>2007 DNR Mine Feature Shapefile - Moderate Impact<br>2007 DNR Mine Feature Shapefile - High Impact<br>USGS NLCD 2001 - Developed Low Intensity  | 376.1<br>351.6<br>6.2<br><b>1,286.3</b><br><b>2,418.0</b><br>788.2<br>652.4<br>106.7  | 0.2<br>0.0<br>11.0<br>447.2<br>58.5<br>580.8<br>1.3   | 0<br>0<br>0<br>1<br>18<br>7<br>89<br>89   |
|                     | USGS NLCD 2001 - Developed Open Space<br>USGS NLCD 2001 - Developed Grassland<br>20' buffer of MnDOT Railroads - Moderate Impact<br><b>Total</b><br><b>High Impact</b><br>2007 DNR Mine Feature Shapefile - Moderate Impact<br>2007 DNR Mine Feature Shapefile - High Impact<br>USGS NLCD 2001 - Developed Low Intensity<br>USGS NLCD 2001 - Developed Medium Intensity<br>Count of USGS NLCD 2001 - Developed High Intensity<br><b>Total</b>  | 376.1<br>351.6<br>6.2<br><b>1,286.3</b><br><b>2,418.0</b><br>788.2<br>652.4<br>106.7<br>35.7<br>0.0   | 0.2<br>0.0<br>11.0<br>447.2<br>58.5<br>580.8<br>1.3   | 0°<br>0°<br>1'<br>18<br>7′<br>89<br>11  |
| White Pine          | USGS NLCD 2001 - Developed Open Space<br>USGS NLCD 2001 - Developed Grassland<br>20' buffer of MnDOT Railroads - Moderate Impact<br><b>Total</b><br><b>High Impact</b><br>2007 DNR Mine Feature Shapefile - Moderate Impact<br>2007 DNR Mine Feature Shapefile - High Impact<br>USGS NLCD 2001 - Developed Low Intensity<br>USGS NLCD 2001 - Developed Medium Intensity<br>Count of USGS NLCD 2001 - Developed High Intensity<br><b>Total</b><br><b>Moderate Impact</b>  | 376.1<br>351.6<br>6.2<br><b>1,286.3</b><br><b>2,418.0</b><br>788.2<br>652.4<br>106.7<br>35.7<br>0.0<br><b>1,583.0</b>   | 0.2<br>0.0<br>11.0<br>447.2<br>58.5<br>580.8<br>1.3<br>0.0<br>640.6   | 0<br>0<br>1<br>1<br>18<br>7<br>89<br>1<br>1<br>0<br>0<br>40                     |
| White Pine          | USGS NLCD 2001 - Developed Open Space<br>USGS NLCD 2001 - Developed Grassland<br>20' buffer of MnDOT Railroads - Moderate Impact<br><b>Total</b><br><b>High Impact</b><br>2007 DNR Mine Feature Shapefile - Moderate Impact<br>2007 DNR Mine Feature Shapefile - High Impact<br>USGS NLCD 2001 - Developed Low Intensity<br>USGS NLCD 2001 - Developed Medium Intensity<br>Count of USGS NLCD 2001 - Developed High Intensity<br><b>Total</b><br><b>Moderate Impact</b><br>USGS NLCD 2001 - Barren Land (Rock/Sand/Clay)   | 376.1<br>351.6<br>6.2<br><b>1,286.3</b><br><b>2,418.0</b><br>788.2<br>652.4<br>106.7<br>35.7<br>0.0<br><b>1,583.0</b><br>54.6                                   | 0.2<br>0.0<br>11.0<br>447.2<br>58.5<br>580.8<br>1.3<br>0.0<br>640.6<br>5.3                                      | 0<br>0<br>0<br>1<br>18<br>7<br>18<br>7<br>1<br>1<br>0<br>1<br>0<br>40<br>40     |
| White Pine          | USGS NLCD 2001 - Developed Open Space<br>USGS NLCD 2001 - Developed Grassland<br>20' buffer of MnDOT Railroads - Moderate Impact<br><b>Total</b><br><b>High Impact</b><br>2007 DNR Mine Feature Shapefile - Moderate Impact<br>2007 DNR Mine Feature Shapefile - High Impact<br>USGS NLCD 2001 - Developed Low Intensity<br>USGS NLCD 2001 - Developed Medium Intensity<br>Count of USGS NLCD 2001 - Developed High Intensity<br><b>Total</b><br><b>Moderate Impact</b><br>USGS NLCD 2001 - Barren Land (Rock/Sand/Clay)<br>USGS NLCD 2001 - Cultivated Crops  | 376.1<br>351.6<br>6.2<br><b>1,286.3</b><br><b>2,418.0</b><br>788.2<br>652.4<br>106.7<br>35.7<br>0.0<br><b>1,583.0</b><br>54.6<br>125.6                          | 0.2<br>0.0<br>11.0<br>447.2<br>58.5<br>580.8<br>1.3<br>0.0<br>640.6<br>5.3<br>0.0                               | 0<br>0<br>0<br>1<br>18<br>7<br>89<br>1<br>1<br>0<br>0<br>40<br>40               |
| White Pine          | USGS NLCD 2001 - Developed Open Space<br>USGS NLCD 2001 - Developed Grassland<br>20' buffer of MnDOT Railroads - Moderate Impact<br><b>Total</b><br><b>High Impact</b><br>2007 DNR Mine Feature Shapefile - Moderate Impact<br>2007 DNR Mine Feature Shapefile - High Impact<br>USGS NLCD 2001 - Developed Low Intensity<br>USGS NLCD 2001 - Developed Medium Intensity<br>Count of USGS NLCD 2001 - Developed High Intensity<br><b>Total</b><br><b>Moderate Impact</b><br>USGS NLCD 2001 - Barren Land (Rock/Sand/Clay)<br>USGS NLCD 2001 - Cultivated Crops<br>USGS NLCD 2001 - Developed Open Space   | 376.1<br>351.6<br>6.2<br><b>1,286.3</b><br><b>2,418.0</b><br>788.2<br>652.4<br>106.7<br>35.7<br>0.0<br><b>1,583.0</b><br>54.6<br>125.6<br>295.2                 | 0.2<br>0.0<br>11.0<br>447.2<br>58.5<br>580.8<br>1.3<br>0.0<br>640.6<br>5.3<br>0.0<br>6.3                        | 0<br>0<br>0<br>1<br>18<br>7<br>89<br>1<br>1<br>0<br>0<br>40<br>40               |
| White Pine          | USGS NLCD 2001 - Developed Open Space<br>USGS NLCD 2001 - Developed Grassland<br>20' buffer of MnDOT Railroads - Moderate Impact<br><b>Total</b><br><b>High Impact</b><br>2007 DNR Mine Feature Shapefile - Moderate Impact<br>2007 DNR Mine Feature Shapefile - High Impact<br>USGS NLCD 2001 - Developed Low Intensity<br>USGS NLCD 2001 - Developed Medium Intensity<br>Count of USGS NLCD 2001 - Developed High Intensity<br><b>Total</b><br><b>Moderate Impact</b><br>USGS NLCD 2001 - Barren Land (Rock/Sand/Clay)<br>USGS NLCD 2001 - Developed Open Space<br>USGS NLCD 2001 - Developed Grassland  | 376.1<br>351.6<br>6.2<br><b>1,286.3</b><br><b>2,418.0</b><br>788.2<br>652.4<br>106.7<br>35.7<br>0.0<br><b>1,583.0</b><br>54.6<br>125.6<br>295.2<br>438.6        | 0.2<br>0.0<br>11.0<br>447.2<br>58.5<br>580.8<br>1.3<br>0.0<br>640.6<br>5.3<br>0.0<br>6.3<br>0.0                 | 0<br>0<br>0<br>1<br>1<br>89<br>1<br>1<br>0<br>0<br>40<br>40<br>0<br>0<br>0<br>0 |
| White Pine          | USGS NLCD 2001 - Developed Open Space<br>USGS NLCD 2001 - Developed Grassland<br>20' buffer of MnDOT Railroads - Moderate Impact<br><b>Total</b><br><b>High Impact</b><br>2007 DNR Mine Feature Shapefile - Moderate Impact<br>2007 DNR Mine Feature Shapefile - High Impact<br>USGS NLCD 2001 - Developed Low Intensity<br>USGS NLCD 2001 - Developed Medium Intensity<br>Count of USGS NLCD 2001 - Developed High Intensity<br><b>Total</b><br><b>Moderate Impact</b><br>USGS NLCD 2001 - Barren Land (Rock/Sand/Clay)<br>USGS NLCD 2001 - Developed Open Space<br>USGS NLCD 2001 - Developed Grassland<br>20' buffer of MnDOT Railroads - Moderate Impact | 376.1<br>351.6<br>6.2<br><b>1,286.3</b><br><b>2,418.0</b><br>788.2<br>652.4<br>106.7<br>35.7<br>0.0<br><b>1,583.0</b><br>54.6<br>125.6<br>295.2<br>438.6<br>7.8 | 0.2<br>0.0<br>11.0<br>447.2<br>58.5<br>580.8<br>1.3<br>0.0<br>640.6<br>5.3<br>0.0<br>640.6<br>5.3<br>0.0<br>0.0 | 00<br>00<br>11<br>18<br>77<br>899<br>11<br>00<br>40<br>40<br>00<br>22<br>00     |
| White Pine          | USGS NLCD 2001 - Developed Open Space<br>USGS NLCD 2001 - Developed Grassland<br>20' buffer of MnDOT Railroads - Moderate Impact<br><b>Total</b><br><b>High Impact</b><br>2007 DNR Mine Feature Shapefile - Moderate Impact<br>2007 DNR Mine Feature Shapefile - High Impact<br>USGS NLCD 2001 - Developed Low Intensity<br>USGS NLCD 2001 - Developed Medium Intensity<br>Count of USGS NLCD 2001 - Developed High Intensity<br><b>Total</b><br><b>Moderate Impact</b><br>USGS NLCD 2001 - Barren Land (Rock/Sand/Clay)<br>USGS NLCD 2001 - Developed Open Space<br>USGS NLCD 2001 - Developed Grassland  | 376.1<br>351.6<br>6.2<br><b>1,286.3</b><br><b>2,418.0</b><br>788.2<br>652.4<br>106.7<br>35.7<br>0.0<br><b>1,583.0</b><br>54.6<br>125.6<br>295.2<br>438.6<br>7.8 | 0.2<br>0.0<br>11.0<br>447.2<br>58.5<br>580.8<br>1.3<br>0.0<br>640.6<br>5.3<br>0.0<br>6.3<br>0.0                 | 0<br>0<br>0<br>1<br>1<br>89<br>1<br>1<br>0<br>0<br>40<br>40<br>0<br>0<br>0<br>0 |

|   | -  |         |          |        |  |  | -   | Curren                     | t Condi | tions La | ndcover                     | Types <sup>1</sup> (a | acres)                   | -                          |                 |       |        |        | _                            | -                           |                  |       |         |
|---|--|---------|----------|--------|--|--|---|----------------------------|---------|----------|-----------------------------|-----------------------|--------------------------|----------------------------|-----------------|-------|--------|--------|------------------------------|-----------------------------|------------------|-------|---------|
| Project   | 20'<br>buffer of<br>MnDOT<br>RRs -<br>Mod.<br>Impact | Aquatic | Non-Veg. | Pine   | USGS<br>NLCD<br>2001 -<br>Barren<br>Land | USGS<br>NLCD<br>2001 -<br>Cult.<br>Crops | USGS<br>NLCD<br>2001 -<br>Dev.<br>High<br>Intensity | NLCD<br>2001 -<br>Dev. Low |         |          | Upland<br>Conifer<br>Forest | Conner-               | Aspen/<br>White<br>Birch | Upland<br>Decid.<br>Forest | Upland<br>Shrub | Crops | Devel. | Grass  | Lowland<br>Conifer<br>Forest | Lowland<br>Decid.<br>Forest | Lowland<br>Shrub |       | TOTAL   |
| Cliffs Erie Pellet Transfer                             |  |         |          |        |  |  |   |                            |         |          |                             |                       |                          |                            |                 |       |        |        |                              |                             |                  |       | TOTAL   |
| Facility - Moderate                                     | 0.0  | 0.0     | 0.0      | 0.0    | 69.5                                     | 0.0                                      | 0.0   | 0.0                        | 0.0     | 0.0      | 0.0                         | 0.0                   | 0.0                      | 0.0                        | 0.0             | 0.0   | 0.8    | 0.0    | 0.0                          | 0.0                         | 0.0              | 0.0   | 70.4    |
|   |  |         |          |        |  |  |   |                            |         |          |                             |                       |                          |                            |                 |       |        |        |                              |                             |                  |       |         |
| Essar Steel (MSI) - High                                | 0.0  | 6.0     | 0.0      | 0.0    | 0.0                                      | 0.0                                      | 0.0   | 0.0                        | 0.0     | ) 6.4    | 0.0                         | 0.0                   | 162.6                    | 63.1                       | 133.4           | 0.1   | 5.8    | 2.6    | 6 0.0                        | 0.6                         | 2.3              | 0.0   | 382.9   |
| Essar Steel (MSI) - Moderate                            | 0.1  | 71.3    | 0.0      | 3.9    | 0.1                                      | 0.0                                      | 0.0   | 0.0                        | 0.0     | 38.8     | 5.0                         | 0.0                   | 459.5                    | 148.3                      | 298.6           | 0.7   | 7.8    | 43.9   | 12.6                         | 12.5                        | 60.4             | 1.2   | 1164.9  |
|   | 0.1  | 71.0    | 0.0      | 0.0    | 0.1                                      | 0.0                                      | 0.0   | 0.0                        | 0.0     | , 00.0   | 0.0                         | 0.0                   | 10010                    | 1 1010                     | 200.0           | 0.7   |        | 10.0   | 12.0                         | 12.0                        | 00.1             |       | 110110  |
| HibbTac - High  | 0.0  | 7.3     | 0.0      | 9.3    | 3 289.3                                  | 0.0                                      | 0.9   | 32.7                       | 5.5     | 5 85.3   | 9.2                         | 0.0                   | 634.0                    | 360.8                      | 260.5           | 0.7   | 40.1   | 128.6  | 5 12.1                       | 17.6                        | 99.3             | 5.6   | 1999.0  |
| HibbTac - Moderate                                      | 0.0  | 43.5    | 0.0      | 6.6    | 100 E                                    | 5.9                                      | 0.0   | 9.7                        | 0.3     | 110      | 1045                        | 0.0                   | 1522.3                   | 50.8                       | 440.0           | 6.3   | 17.2   | 110    | 8 87.5                       | 71.0                        | 232.6            | 3.5   | 0145.6  |
| Hoyt Lakes to Babbitt                                   | 0.0  | 43.5    | 0.0      | 6.6    | 8 480.5                                  | 5.9                                      | 0.0   | 9.7                        | 0.3     | 3 11.6   | 6 134.5                     | 0.0                   | 1522.3                   | 50.8                       | 449.3           | 0.3   | 17.2   | 2 11.8 | o 07.5                       | 71.8                        | 232.0            | 3.5   | 3145.6  |
| Connection Hwy - High                                   | 0.0  | 0.0     | 0.0      | 0.0    | 0.0                                      | 0.0                                      | 0.0   | 0.0                        | 0.0     | 0.0      | 0.0                         | 0.0                   | 1.2                      | 0.0                        | 1.0             | 0.0   | 0.3    | 0.0    | 0.0                          | 0.0                         | 0.0              | 0.0   | 2.5     |
| Hoyt Lakes to Babbitt                                   |  |         |          |        |  |  |   |                            |         |          |                             |                       |                          |                            |                 |       |        |        |                              |                             |                  |       |         |
| Connection Hwy - Moderate                               | 2.8  | 4.3     | 3.2      | 58.3   | 3 2.1                                    | 0.0                                      | 1.7   | 29.0                       | 2.2     | 2 29.1   | 5.0                         | 4.2                   | 177.4                    | 3.1                        | 25.9            | 0.0   | 19.6   | 5 11.3 | 3 58.1                       | 4.9                         | 66.7             | 3.2   | 511.9   |
| Keetac Facility Boundary - High                         | 1.9  | 72.0    | 0.0      | 0.9    | 115.0                                    | 0.0                                      | 0.0   | 3.9                        | 0.1     | 12.6     | 3.9                         | 0.0                   | 432.3                    | 28.9                       | 234.8           | 0.6   | 41.2   | 0.6    | 6 1.4                        | 0.8                         | 89.6             | 0.0   | 1040.7  |
| Keetac Facility Boundary -                              |  |         | 0.0      | 0.0    |  | 0.0                                      | 0.0   | 0.0                        |         |          |                             | 0.0                   |                          |                            |                 | 0.0   |        | 0.0    |                              | 0.0                         |                  | 0.0   |         |
| Moderate  | 0.4  | 215.2   | 11.8     | 11.2   | 2 245.3                                  | 0.0                                      | 0.0   | 4.3                        | 1.3     | 3 17.1   | 8.2                         | 0.0                   | 676.2                    | 24.2                       | 431.5           | 9.8   | 38.1   | 131.8  | 12.7                         | 2.4                         | 172.5            | 23.5  | 2037.4  |
| Mesabi Nugget - High                                    | 0.0  | 5.1     | 0.0      | 4.8    | 8 88.2                                   | 0.0                                      | 0.0   | 0.0                        | 0.0     | 0.3      | 3 10.2                      | 0.0                   | 133.2                    | 0.4                        | 63.0            | 0.0   | 24.5   | 5 11.2 | 2 13.0                       | 20.5                        | 22.0             | 0.0   | 396.4   |
| Mesabi Nugget - High                                    | 0.0  | 5.1     | 0.0      | 4.0    | 00.2                                     | 0.0                                      | 0.0   | 0.0                        | 0.0     | 0.3      | 0 10.2                      | 0.0                   | 133.2                    | 0.4                        | 03.0            | 0.0   | 24.0   | 0 11.2 | 13.0                         | 20.5                        | 22.0             | 0.0   | 390.4   |
| Mesabi Nugget - Moderate                                | 5.0  | 21.3    | 0.0      | 4.8    | 195.0                                    | 0.0                                      | 0.0   | 0.8                        | 0.0     | 1.0      | 28.0                        | 0.0                   | 218.6                    | 0.0                        | 223.4           | 0.0   | 186.7  | 10.5   | 65.9                         | 0.9                         | 56.7             | 4.9   | 1023.5  |
|   |  |         |          |        |  |  |   |                            |         |          |                             |                       |                          |                            |                 |       |        |        |                              |                             |                  |       |         |
| Minntac - High  | 1.8  | 10.3    | 0.0      | 1.1    | 4.2                                      | 11.0                                     | 0.0   | 0.6                        | 0.0     | ) 27.1   | 1.1                         | 0.0                   | 416.9                    | 302.1                      | 191.9           | 5.0   | 35.1   | 46.4   | 3.4                          | 1.3                         | 0.0              | 0.0   | 1059.4  |
| Minntac - Moderate                                      | 34.2   | 1402.8  | 35.9     | 713.6  | 667.3                                    | 7.7                                      | 2.0   | 64.3                       | 4.4     | 206.4    | 963.3                       | 44.8                  | 7239.4                   | 801.4                      | 3811.2          | 87.6  | 296.2  | 1294.5 | 816.3                        | 390.6                       | 1532.2           | 120.2 | 20536.4 |
| Mittal Minorca East Reserve,                            |  |         |          |        |  |  |   |                            |         |          |                             |                       |                          |                            |                 |       |        |        |                              |                             |                  |       |         |
| Ispat Inland - High                                     | 0.0  | 0.1     | 0.0      | 0.6    | 6 0.0                                    | 0.0                                      | 0.0   | 0.0                        | 0.0     | 28.0     | 0.0                         | 0.0                   | 231.2                    | 5.5                        | 11.1            | 6.4   | 0.0    | 97.1   | 0.0                          | 13.0                        | 4.0              | 0.0   | 396.8   |
| Mittal Minorca East Reserve,<br>Ispat Inland - Moderate | 0.0  | 6.4     | 0.0      | 2.6    | 6 0.7                                    | 0.0                                      | 0.0   | 0.1                        | 0.0     | 0.1      | 0.0                         | 0.0                   | 141.1                    | 7.6                        | 52.5            | 0.0   | 1.7    | 34.9   | 3.7                          | 7.1                         | 5.2              | 0.0   | 264.8   |
| MN Power's Syl Laskin Energy                            | 0.0  | 0.4     | 0.0      | 3.6    | 0.7                                      | 0.0                                      | 0.0   | 0.1                        | 0.0     | 0.1      | 0.0                         | 0.0                   | 141.1                    | 7.0                        | 52.5            | 0.0   | 1.7    | 34.8   | 5 3.7                        | 7.1                         | J.Z              | 0.0   | 204.0   |
| Center - Moderate                                       | 0.0  | 0.5     | 0.0      | 5.2    | 6.4                                      | 0.0                                      | 0.0   | 0.0                        | 0.0     | 7.9      | 0.0                         | 3.0                   | 171.4                    | 2.6                        | 11.7            | 0.0   | 0.0    | 50.7   | 3.4                          | 20.0                        | 2.7              | 0.0   | 285.4   |
|   |  |         |          |        |  |  |   |                            |         |          |                             |                       |                          |                            |                 |       |        |        |                              |                             |                  |       |         |
| North Shore Mining - High                               | 1.2  | 10.7    | 202.7    | 16.5   | 5 85.1                                   | 0.0                                      | 0.0   | 1.6                        | 2.0     | 0.5      | 5 31.8                      | 1.1                   | 690.4                    | 26.3                       | 91.1            | 0.0   | 53.6   | 5 15.0 | 143.6                        | 0.0                         | 134.4            | 50.5  | 1558.2  |
| PolyMet Mining Project<br>Boundary - High               | 0.0  | 0.8     | 0.0      | 145.3  | 0.0                                      | 0.0                                      | 0.0   | 0.0                        | 0.0     | 0.0      | 65.5                        | 0.0                   | 77.6                     | 3.4                        | 23.9            | 0.0   | 3.8    | 0.0    | 85.5                         | 0.0                         | 42.6             | 2.2   | 450.7   |
| PolyMet Mining Project                                  | 0.0  | 0.0     | 0.0      | 110.0  | 0.0                                      | 0.0                                      | 0.0   | 0.0                        | 0.0     | 0.0      |                             | 0.0                   | ,,                       | 0.4                        | 20.0            | 0.0   | 0.0    | 0.0    | 00.0                         | 0.0                         | 12.0             |       | 100.7   |
| Boundary - Moderate                                     | 22.3   |         |          | 743.9  |  |  |   | 0.0                        |         |          |                             |                       |                          |                            |                 |       |        |        |                              |                             | 160.7            | 13.5  |         |
| TOTAL   | 69.7   | 1888.4  | 253.9    | 1729.5 | 5 2469.6                                 | 24.6                                     | 4.6   | 147.2                      | 16.0    | ) 472.2  | 2 1516.7                    | 55.3                  | 14051.4                  | 1848.1                     | 6375.1          | 117.2 | 933.1  | 1895.3 | 3 2023.1                     | 564.7                       | 2683.7           | 228.3 | 39367.5 |

<sup>1</sup> Current Condition Cover Types derived from GAP and NLCD 2001 data (see Methods)

|                         |  |  | Pre-               | Current            |                      | Percent lost  |
|-------------------------|--|--|--------------------|--------------------|----------------------|---------------|
|                         |  |  | development        | Condition          | Acres Lost           | (Percent      |
| Species Scientific Name | Predevelopment Landcover   | Current Conditions Landcover                     | Acres              | Acres              | (acres gained)       | gained)       |
| Amphibians              | 6 habitats   | 6 habitats                                       | 1,134,757          | 945,636            | 189,121              | 17%           |
| Hemidactylium scutatum  | 6 habitats   | 6 habitats                                       | 628,106            | 571,315            | 56,791               | 9%            |
|                         | Aspen-Birch (trending to Conifers)<br>Big Woods - Hardwoods (oak, maple, basswood, | Aspen/White Birch<br>Upland Deciduous Forest     | 261,391<br>18,830  | 277,692<br>23,387  | (16,300)<br>(4,557)  | (6%)<br>(24%) |
|                         | hickory)   | opiand Deciduous Porest                          | 10,030             | 23,307             | (4,557)              | (2470)        |
|                         | Circ39 = 6   | Lowland Shrub                                    | 64,872             | 95,535             | (30,663)             | (47%)         |
|                         | Jack Pine Barrens and Openings   | Upland Shrub                                     | 56,583             | 101,459            | (44,876)             | (79%)         |
|                         | Mixed Hardwood and Pine (Maple, White Pine,  | Upland Conifer-Deciduous mix                     | 59,860             | 5,293              | 54,567               | 91%           |
|                         | Basswood, etc)   |  | 100 570            | 07.050             |                      | 500/          |
| Plethodon cinereus      | White Pine, Mixed White Pine and Red Pine<br>4 habitats                            | Upland Conifer Forest, Pine<br>4 habitats        | 166,570<br>506,651 | 67,950<br>374,321  | 98,620<br>132,330    | 59%<br>26%    |
| rielliouoli cinereus    | Aspen-Birch (trending to Conifers)   | Aspen/White Birch                                | 261,391            | 277,692            | (16,300)             | (6%)          |
|                         | Big Woods - Hardwoods (oak, maple, basswood,                                       | Upland Deciduous Forest                          | 18,830             | 23,387             | (4,557)              | (24%)         |
|                         | hickory)   | •  |                    |                    | ,                    | . ,           |
|                         | Mixed Hardwood and Pine (Maple, White Pine,  | Upland Conifer-Deciduous mix                     | 59,860             | 5,293              | 54,567               | 91%           |
|                         | Basswood, etc)<br>White Pine. Mixed White Pine and Red Pine                        | Helend Oreifer French Bing                       | 400 570            | 07.050             | 00.000               | 500/          |
| Birds                   | 11 habitats  | Upland Conifer Forest, Pine<br>13 habitats       | 166,570            | 67,950<br>0        | 98,620               | 59%<br>NA     |
| Accipiter gentilis      | 4 habitats   | 4 habitats                                       | 506,651            | 374,321            | 132,330              | 26%           |
|                         | Aspen-Birch (trending to Conifers)   | Aspen/White Birch                                | 261,391            | 277,692            | (16,300)             | (6%)          |
|                         | Big Woods - Hardwoods (oak, maple, basswood,                                       | Upland Deciduous Forest                          | 18,830             | 23,387             | (4,557)              | (24%)         |
|                         | hickory)   |  |                    |                    |                      |               |
|                         | Mixed Hardwood and Pine (Maple, White Pine,  | Upland Conifer-Deciduous mix                     | 59,860             | 5,293              | 54,567               | 91%           |
|                         | Basswood, etc)<br>White Pine, Mixed White Pine and Red Pine                        | Lipland Capifor Forget Bing                      | 166,570            | 67,950             | 98,620               | 59%           |
| Aegolius funereus       | 5 habitats   | Upland Conifer Forest, Pine<br>5 habitats        | 812,710            | 538,797            | 273,912              | 34%           |
|                         | Aspen-Birch (trending to Conifers)   | Aspen/White Birch                                | 261,391            | 277,692            | (16,300)             | (6%)          |
|                         | Circ39 = 6   | Lowland Shrub                                    | 64,872             | 95,535             | (30,663)             | (47%)         |
|                         | Circ39 = 8, Conifer Bogs and Swamps  | Lowland Conifer Forest                           | 260,017            | 92,329             | 167,689              | 64%           |
|                         | Mixed Hardwood and Pine (Maple, White Pine,  | Upland Conifer-Deciduous mix                     | 59,860             | 5,293              | 54,567               | 91%           |
|                         | Basswood, etc)<br>White Pine, Mixed White Pine and Red Pine                        | Upland Conifer Forest. Pine                      | 166,570            | 67,950             | 98,620               | 59%           |
| Ammodramus leconteii    | 3 habitats   | 3 habitats                                       | 88,529             | 167,950<br>167,197 | 98,620<br>(78,668)   | (89%)         |
|                         | Circ39 = 1-4, Wet Prairie  | Marsh  | 23,657             | 6,731              | 16,926               | 72%           |
|                         | Circ39 = 6   | Lowland Shrub                                    | 64,872             | 95,535             | (30,663)             | (47%)         |
|                         | No Similar Presettlement Cover Class   | Grassland  | 0                  | 64,931             | (64,931)             |               |
| Ammodramus nelsoni      | 4 habitats   | 4 habitats                                       | 348,546            | 259,525            | 89,021               | 26%           |
|                         | Circ39 = 1-4, Wet Prairie<br>Circ39 = 6  | Marsh<br>Lowland Shrub                           | 23,657<br>64,872   | 6,731<br>95,535    | 16,926<br>(30,663)   | 72%<br>(47%)  |
|                         | Circ39 = 8, Conifer Bogs and Swamps  | Lowland Conifer Forest                           | 260,017            | 92,329             | 167,689              | 64%           |
|                         | No Similar Presettlement Cover Class   | Grassland  | 0                  | 64,931             | (64,931)             | 01/0          |
| Anas rubripes           | 10 habitats  | 10 habitats                                      | 938,306            | 714,025            | 224,281              | 24%           |
|                         | Aspen-Birch (trending to Conifers)   | Aspen/White Birch                                | 261,391            | 277,692            | (16,300)             | (6%)          |
|                         | Big Woods - Hardwoods (oak, maple, basswood,                                       | Upland Deciduous Forest                          | 18,830             | 23,387             | (4,557)              | (24%)         |
|                         | hickory)<br>Circ39 = 1-4, Wet Prairie  | Marsh  | 23,657             | 6,731              | 16,926               | 72%           |
|                         | Circ39 = 5, $Circ39 = 90$ , Lakes  | Aquatic  | 52,293             | 56,604             | (4,311)              | (8%)          |
|                         | Circ39 = 7, River Bottom Forest  | Lowland Conifer-Deciduous mix, Lowland Deciduous | 39,105             | 17,651             | 21,454               | 55%           |
|                         |  | Forest   |                    |                    |                      |               |
|                         | Circ39 = 8, Conifer Bogs and Swamps  | Lowland Conifer Forest                           | 260,017            | 92,329             | 167,689              | 64%           |
|                         | Jack Pine Barrens and Openings   | Upland Shrub                                     | 56,583             | 101,459            | (44,876)             | (79%)         |
|                         | Mixed Hardwood and Pine (Maple, White Pine,<br>Basswood, etc)                      | Upland Conifer-Deciduous mix                     | 59,860             | 5,293              | 54,567               | 91%           |
|                         | No Similar Presettlement Cover Class   | Grassland  | 0                  | 64,931             | (64,931)             |               |
|                         | White Pine, Mixed White Pine and Red Pine  | Upland Conifer Forest, Pine                      | 166,570            | 67,950             | 98,620               | 59%           |
| Arenaria interpres      | 1 habitat  | 1 habitat  | 23,657             | 6,731              | 16,926               | 72%           |
|                         | Circ39 = 1-4, Wet Prairie  | Marsh  | 23,657             | 6,731              | 16,926               | 72%           |
| Asio flammeus           | 4 habitats   | 4 habitats                                       | 348,546            | 259,525            | 89,021               | 26%           |
|                         | Circ39 = 1-4, Wet Prairie<br>Circ39 = 6  | Marsh<br>Lowland Shrub                           | 23,657<br>64,872   | 6,731<br>95,535    | 16,926<br>(30,663)   | 72% (47%)     |
|                         | Circ39 = 8, Conifer Bogs and Swamps  | Lowland Conifer Forest                           | 260,017            | 92,329             | 167,689              | 64%           |
|                         | No Similar Presettlement Cover Class   | Grassland  | 0                  | 64,931             | (64,931)             | 01/0          |
| Bartramia longicauda    | 4 habitats   | 5 habitats                                       | 145,112            | 290,570            | (145,458)            | (100%)        |
|                         | Circ39 = 1-4, Wet Prairie  | Marsh  | 23,657             | 6,731              | 16,926               | 72%           |
|                         | Circ39 = 6   | Lowland Shrub                                    | 64,872             | 95,535             | (30,663)             | (47%)         |
|                         | Jack Pine Barrens and Openings   | Upland Shrub                                     | 56,583             | 101,459            | (44,876)             | (79%)         |
|                         | No Similar Presettlement Cover Class   | Cropland<br>Grassland                            | 0                  | 21,914<br>64,931   | (21,914)<br>(64,931) |               |
| Botaurus lentiginosus   | 4 habitats   | 4 habitats                                       | 348,546            | 259,525            | 89,021               | 26%           |
| • • • • •               | Circ39 = 1-4, Wet Prairie  | Marsh  | 23,657             | 6,731              | 16,926               | 72%           |
|                         | Circ39 = 6   | Lowland Shrub                                    | 64,872             | 95,535             | (30,663)             | (47%)         |
|                         | Circ39 = 8, Conifer Bogs and Swamps  | Lowland Conifer Forest                           | 260,017            | 92,329             | 167,689              | 64%           |
| Rutaa linaatua          | No Similar Presettlement Cover Class   | Grassland  | 0                  | 64,931             | (64,931)             | 150/          |
| Buteo lineatus          | 4 habitats<br>Aspen-Birch (trending to Conifers)                                   | 4 habitats<br>Aspen/White Birch                  | 379,186<br>261,391 | 324,022<br>277,692 | 55,164<br>(16,300)   | 15%<br>(6%)   |
|                         | Big Woods - Hardwoods (oak, maple, basswood,                                       | Upland Deciduous Forest                          | 18,830             | 23,387             | (4,557)              | (24%)         |
|                         | hickory)   |  | 2,250              |                    | (.,)                 | (=            |
|                         | Circ39 = 7, River Bottom Forest  | Lowland Conifer-Deciduous mix, Lowland Deciduous | 39,105             | 17,651             | 21,454               | 55%           |
|                         |  | Forest   |                    |                    |                      |               |
|                         | Mixed Hardwood and Pine (Maple, White Pine,  | Upland Conifer-Deciduous mix                     | 59,860             | 5,293              | 54,567               | 91%           |
| Calidris alpina         | Basswood, etc) 1 habitat   | 1 habitat  | 23,657             | 6,731              | 16,926               | 72%           |
|                         | Circ39 = 1-4, Wet Prairie  | Marsh  | 23,657             | 6,731              | 16,926               | 72%           |
| Calidris fuscicollis    | 1 habitat  | 1 habitat  | 23,657             | 6,731              | 16,926               | 72%           |
|                         | Circ39 = 1-4, Wet Prairie  | Marsh  | 23,657             | 6,731              | 16,926               | 72%           |
| Calidris pusilla        | 1 habitat  | 1 habitat  | 23,657             | 6,731              | 16,926               | 72%           |
|                         | Circ39 = 1-4, Wet Prairie  | Marsh  | 23,657             | 6,731              | 16,926               | 72%           |
| Caprimulgus vociferus   | 3 habitats   | 3 habitats                                       | 245,260            | 96,629             | 148,630              | 61%           |
|                         | Big Woods - Hardwoods (oak, maple, basswood,                                       | Upland Deciduous Forest                          | 18,830             | 23,387             | (4,557)              | (24%)         |
|                         | hickory)<br>Mixed Hardwood and Pine (Maple, White Pine,                            | Upland Conifer-Deciduous mix                     | 59,860             | 5,293              | 54,567               | 91%           |
|                         |  | opiand Conner-Deciduous IIIX                     | 33,000             | 3,283              | 34,307               | 3170          |
|                         | Basswood, etc)   |  |                    |                    |                      |               |

| Catharus fuscescens         6 habitats           Aspen-Bitch (trending to Confiers)         Big Woods - Hardwoods (oak, maple, bass hickory)           Circ39 = 0, Confier Bogs and Swamps         Mixed Hardwood and Pine (Maple, White Fine and Red Pine Circ39 = 0, Confier Bogs and Swamps - Circ39 = -5, Circ39 = -9, Lakes           Childonias niger         2 habitats         Circ39 = -5, Circ39 = -9, Lakes           Circ39 = -5, Circ39 = -9, Lakes         Circ39 = -1-4, Wet Prairie           Circ39 = -1-4, Wet Prairie         Circ39 = -1-4, Wet Prairie           Circ39 = -1-4, Wet Prairie         Circ39 = -1-4, Wet Prairie           Circ39 = -1-4, Wet Prairie         Circ39 = -1-4, Wet Prairie           Circ39 = -1-4, Wet Prairie         Circ39 = -1-4, Wet Prairie           Circ39 = -1-4, Wet Prairie         Circ39 = -1-4, Wet Prairie           Circ39 = -1-4, Wet Prairie         Circ39 = -1-4, Wet Prairie           Circ39 = -1-4, Wet Prairie         Circ39 = -1-4, Wet Prairie           Circ39 = -1-4, Wet Prairie         Circ39 = -1-4, Wet Prairie           Circ39 = -1-4, Wet Prairie         Circ39 = -1-4, Wet Prairie           Circ39 = -1-4, Wet Prairie         Circ39 = -1-4, Wet Prairie           Circ39 = 0         Circ39 = -1-4, Wet Prairie           Circ39 = 0         Circ39 = -1-4, Wet Prairie           Circ39 = 0         Circ39 = -1-4, Wet Prairie           Ci   | Current Conditions Landcover                               | Pre-<br>development<br>Acres | Current<br>Condition<br>Acres | Acres Lost<br>(acres gained) | Percent los<br>(Percent<br>gained) |
|--|--|------------------------------|-------------------------------|------------------------------|------------------------------------|
| Big Woods - Hardwoods (cak, maple, bass<br>hickory)         Circ39 = 7, River Bottom Forest         Circ39 = 7, River Bottom Forest         Circ39 = 5, Circ39 = 00, Lakes         Childonias niger       2 habitats         Circ39 = 5, Circ39 = 90, Lakes         Circ39 = -14, Wet Prairie  | 6 habitats   | 805,773                      | 484,300                       | 321,473                      | 40%                                |
| hickory).         Circ39 = 7, River Bottom Forest           Circ39 = 7, Confer Bogs and Swamps         Mixed Hardwood and Pine (Maple, White Fibeswood, etc)           White Pine, Mixed White Pine and Red Pir         Circ39 = 5, Circ39 = 90, Lakes           Chordelies minor         1 habitats           Circ39 = 5, Circ39 = 90, Lakes         Circ39 = 6, Circ39 = 90, Lakes           Circ39 = -14, Wet Prairie         Circ39 = -6, Circ39 = 90, Lakes           Circ39 = -6, Circ39 = -0, Lakes           Circ39 = -6, Circ39 = -14, Wet Prairie         Circ39 = -14, Wet Prairie           Circ39 = -6, Circ39 = -0, Lakes         Circ39 = -6, Confer Bogs and Swamps           Circ39 = -6, Confer Bogs and Swamps         No Similar Presettlement Cover Class           Circ39 = -6, Confer Bogs and Swamps         No Similar Presettlement Cover Class           Circ39 = -7, River Bottom Forest         Jack Pine Barrens and Openings           Mixed Hardwood and Pine (Maple, White Fine Anded Pir         Circ39 = -7, River Bottom Forest           Jack Pine Barrens and Openings         Mixed Hardwood and Pine (Maple, White Fine Basewood, etc)           White Pine, Mixed White Pine and Red Pir         F habitats   | Aspen/White Birch<br>vood, Upland Deciduous Forest         | 261,391<br>18,830            | 277,692<br>23,387             | (16,300)<br>(4,557)          | (6%)<br>(24%)                      |
| Circ39 = 7, River Bottom Forest Circ39 = 8, Conter Bogs and Swamps Mixed Hardwood and Prine (Maple, White File Basewood, etc) White Prine, Mixed White Prine and Red Pir Childonias niger 2 habitats Circ39 = 1-4, Wet Prairie Circ39 = 0, Circ39 = 0, Lakes Chordelies minor 1 habitat Circ39 = 6, Circ39 = 0, Lakes Circ39 = 0, Carlier Bogs and Swamps Jack Prine Barrens and Openings No Similar Presettlement Cover Class Circ39 = 0, Circ39 = 0, Lakes Circ39 = 6, Circ39 = 0, Lakes Circ39 = 7, River Bottom Forest Sack Pine Barens and Openings No Similar Presettement Cover Class Phosen Hardwood and Pine (Maple, White File Circ39 = 6, Circ39 = 0, Cale Pine Circ39 = 6, Circ39 = 0, Cale Pine Circ39 = 0, Fardwoods (cak, maple, bass No Circ39 = 0, Circ39 = 0   | vood, Opiand Deciduous Porest                              | 10,030                       | 23,367                        | (4,557)                      | (24 %)                             |
| Muked Hardwood and Pine (Maple, White F<br>Basswood, etc)<br>White Pine, Mixed White Pine and Red Pir<br>2 habitats<br>Circ39 = 1-4, Wat Prainte<br>Circ39 = 5, Circ39 = 80, Lakes<br>2 hordelies minor<br>1 habitats<br>Circ39 = 5, Circ39 = 80, Lakes<br>Circ39 = 6, Circ39 = 6, Conifer Bogs and Swamps<br>Jack Pine Barres and Openings<br>No Similar Presettement Cover Class<br>Circ39 = 6, Conifer Bogs and Swamps<br>Circ39 = 7, River Bottom Forest<br>Circ39 = 7, River Bottom Forest<br>Used Hardwood and Pine (Maple, White F<br>Basswood, etc)<br>White Pine, Mixed White Pine and Red Pir<br>Circ39 = 6, Conifer Bogs and Openings<br>Mixed Hardwood and Pine (Maple, White F<br>Basswood, etc)<br>White Pine, Mixed White Pine and Red Pir<br>Circ39 = 6, Circ39 = 7, River Bottom Forest<br>Mixed Hardwood and Pine (Maple, White F<br>Basswood, etc)<br>White Pine, Mixed White Pine and Red Pir<br>Coturnicops noveboracensis<br>S habitats<br>Circ39 = 7, River Bottom Forest<br>Circ39 = 8, Confer Bogs and Swamps<br>Mixed Hardwood and Pine (Maple, White F<br>Basswood, etc)<br>White Pine, Mixed White Pine and Red Pir<br>Dendroica castanea   | Lowland Conifer-Deciduous mix, Lowland Deciduous<br>Forest | 39,105                       | 17,651                        | 21,454                       | 55%                                |
| White Pine, Mixed White Pine and Red Pir         Phidonias niger       2 habitats         Circ39 = 5, Circ39 = 50, Lakes         Photodelies minor       1 habitat         Circ39 = 5, Circ39 = 50, Lakes         Circ39 = 5, Circ39 = 50, Lakes         Circ39 = 5, Confer Bogs and Swamps         Circ39 = 5, Confer Bogs and Swamps         Jack Pine Barrens and Openings         No Similar Presettlement Cover Class         Zistothorus palustris       4 habitats         Circ39 = 6       Circ39 = 90, Lakes         Circ39 = 6       Circ39 = 6         Circ39 = 7, Niver Battens and Openings         Mixed Hardwood and Pine (Maple, White Pine and Red Pir         Circ39 = 6       Circ39 = 6         Circ39 = 6       Circ39 = 6         Circ39 = 7, Niver Bottom Forest       Jack Pine Barrens and Openings <td< td=""><td>Lowland Conifer Forest<br/>ne, Upland Conifer-Deciduous mix</td><td>260,017<br/>59,860</td><td>92,329<br/>5,293</td><td>167,689<br/>54,567</td><td>64%<br/>91%</td></td<>  | Lowland Conifer Forest<br>ne, Upland Conifer-Deciduous mix | 260,017<br>59,860            | 92,329<br>5,293               | 167,689<br>54,567            | 64%<br>91%                         |
| 2 habitats       Circ39 = 1.4. Wel Prairie         Circ39 = 5, Circ39 = 90, Lakes       2         2 hrodelies minor       1 habitat         Circ39 = 6, Circ39 = 90, Lakes       2         2 hrodelies minor       1 habitat         Circ39 = 1.4. Wel Prairie       Circ39 = 6         Circ39 = 8, Conifer Bogs and Swamps       Jack Pine Barrens and Openings         No Similar Presettlement Cover Class       4 habitats         Circ39 = 1.4. Wel Prairie       Circ39 = 1.4. Wel Prairie         Circ39 = 1.4. Wel Prairie       Circ39 = 1.4. Wel Prairie         Circ39 = 3, Conifer Bogs and Swamps       4 habitats         Circ39 = 3, Conifer Bogs and Swamps       No Similar Presettlement Cover Class         2/stothorus platensis       4 habitats         Circ39 = 3, Conifer Bogs and Swamps       No Similar Presettlement Cover Class         2/stothorus platensis       7 habitats         Aspen-Birch (trending to Conifers)       Big Woods - Hardwoods (cak, maple, bass hickory)         Circ39 = 6, Circ39 = 3, Conifer Bogs and Swamps       Jack Pine Barrens and Openings         Mixed Hardwood and Pine (Maple, White Fine Basswood, etc)       White Pine, Mixed White Pine and Red Pir         Circ39 = 6, Circ39 = 3, Conifer Bogs and Swamps       Jack Pine Barrens and Openings         Mixed Hardwood and Pine (Maple, White Fine Basswood, etc)   | Upland Conifer Forest, Pine                                | 166,570                      | 67,950                        | 98,620                       | 59%                                |
| Circ39 = 1-4. Wet Prairie           Circ39 = 9, Circ39 = 90, Lakes           Pircus cyaneus         5 habitat           Circ39 = 6         Circ39 = 6           Circ39 = 8, Confler Bogs and Swamps         Circ39 = 8, Confler Bogs and Openings           No Similar Presettlement Cover Class         1 habitat           Circ39 = 9, Confler Bogs and Swamps         Circ39 = 6, Circ39 = 90, Lakes           Circ39 = 6, Circ39 = 90, Lakes         Circ39 = 6, Circ39 = 90, Lakes           Circ39 = 6, Circ39 = 90, Lakes         Circ39 = 6, Circ39 = 90, Lakes           Circ39 = 6, Circ39 = 90, Lakes         Circ39 = 6, Circ39 = 90, Lakes           Circ39 = 6, Circ39 = 90, Lakes         Circ39 = 6, Circ39 = 90, Lakes           Circ39 = 6         Circ39 = 6, Circ39 = 90, Lakes           Circ39 = 6         Circ39 = 6, Circ39 = 90, Lakes           Circ39 = 6         Circ39 = 6, Circ39 = 90, Lakes           Circ39 = 6         Circ39 = 6, Circ39 = 90, Lakes           Circ39 = 7, River Battom Cover Class         T habitats           Circ39 = 7, River Bottom Forest         Jack Pine Barrens and Openings           Mixed Hardwood and Pine (Maple, White Fine and Red Pir         Circ39 = 6, Circ39 = 6, Circ39 = 6, Circ39 = 6, Circ39 = 7, River Bottom Forest           Dack Pine Barrens and Openings         Mixed Hardwood and Pine (Maple, White Fine and Red Pir           Circ39 = 1   | 2 habitats   | 75,950                       | 63,335                        | 12,616                       | 17%                                |
| Circ39 = 5, Circ39 = 90, Lakes         Chordelies minor       1 habitat         No Similar Presettlement Cover Class         Circ39 = 1-4, Wet Prairie         Circ39 = 8, Conifer Bogs and Swamps         Jack Pine Barrens and Openings         No Similar Presettlement Cover Class         Circ39 = 1-4, Wet Prairie         Circ39 = 1-4, Wet Prairie         Circ39 = 1-4, Wet Prairie         Circ39 = 3, Conifer Bogs and Swamps         Circ39 = 4, Conifer Bogs and Swamps         Circ39 = 6, Conifer Bogs and Swamps         Circ39 = 6, Conifer Bogs and Swamps         No Similar Presettlement Cover Class         Vactors = 8, Conifer Bogs and Swamps         No Similar Presettlement Cover Class         Dig Woods - Hardwoods (oak, maple, bass         No Circ39 = 6         Circ39 = 7, River Bottom Forest         Jack Pine Barrens and Openings         Mixed Hardwood and Pine (Maple, White Fine Basewood, etc)         White Pine, Mixed White Pine and Red Pine         Circ39 = 6, Conifer Bogs and Swamps         Circ39 = 7, River Bottom Forest         Mixed Hardwood and Pine (Maple, White Fine Basewood, etc)         Wh   | Marsh  | 23,657                       | 6,731                         | 16,926                       | 72%                                |
| No Similar Presettlement Cover Class           Chrcus cyaneus         5 habitats           Circ39 = 4, Wet Prairie         Circ39 = 6           Circ39 = 8, Conifer Bogs and Swamps         Jack Pine Barrens and Openings           No Similar Presettlement Cover Class         4 habitats           Circ39 = 9, Conifer Bogs and Swamps         Circ39 = 6, Circ39 = 9, Chales           Circ39 = 1-4, Wet Prairie         Circ39 = 6, Conifer Bogs and Swamps           Circ39 = 8, Conifer Bogs and Swamps         No Similar Presettlement Cover Class           Vacation State         A habitats           Circ39 = 8, Conifer Bogs and Swamps         No Similar Presettlement Cover Class           No Similar Presettlement Cover Class         No Similar Presettlement Cover Class           Corc39 = 8, Conifer Bogs and Swamps         No Similar Presettlement Cover Class           Dig Woods - Hardwoods (oak, maple, bass thickory)         Circ39 = 6           Circ39 = 7, River Bottom Forest         Jack Pine Barrens and Openings           Mixed Hardwood and Pine (Maple, White F         Baswood, etc)           White Pine, Mixed White Pine and Red Pir         Circ39 = 6           Circ39 = 7, River Bottom Forest         Mixed Hardwood and Pine (Maple, White F           Baswood, etc)         White Pine, Mixed White Pine and Red Pir           Corc39 = 7, River Bottom Forest         Mixed Hardwood and   | Aquatic  | 52,293                       | 56,604                        | (4,311)                      | (8%)                               |
| Circus cyaneus       5 habitats         Circ39 = 6       Circ39 = 6         Circ39 = 6       Circ39 = 6         Circ39 = 6       Circ39 = 6         Distribution       4 habitats         Circ39 = 5       Circ39 = 7.4, Wet Prairie         Circ39 = 6       Circ39 = 0. Lakes         Circ39 = 6       Circ39 = 6         Circ39 = 6       Circ39 = 6         Circ39 = 8       Confer Bogs and Swamps         No Similar Presettlement Cover Class       A habitats         Circ39 = 8       Confer Bogs and Swamps         Circ39 = 8       Confer Bogs and Swamps         Circ39 = 6       Circ39 = 6         Circ39 = 7, River Bottom Forest       Jack Pine Barrens and Openings         Mixed Hardwood and Pine (Maple, White Fine Andwoods (oak, maple, bass hickory)         Circ39 = 8       Confer Bogs and Swamps         Jack Pine, Mixed White Pine and Red Pir  | 1 habitat  | 0                            | 162,528                       | (162,528)                    |                                    |
| Circ39 = 1.4. Wet Prairie         Circ39 = 6. Conifer Bogs and Swamps         Jack Pine Barrens and Openings         No Similar Presettlement Cover Class         Circ39 = 1.4. Wet Prairie         Circ39 = 6. Circ39 = 90, Lakes         Circ39 = 6. Circ39 = 90, Lakes         Circ39 = 6. Circ39 = 90, Lakes         Circ39 = 6. Conifer Bogs and Swamps         No Similar Presettlement Cover Class         Circ39 = 8. Conifer Bogs and Swamps         No Similar Presettlement Cover Class         Circ39 = 9. Conifer Bogs and Swamps         No Similar Presettlement Cover Class         Circ39 = 7, River Bottom Forest         Circ39 = 6.         Circ39 = 6         Circ39 = 7, River Bottom Forest         Dicr39 = 6         Circ39 = 7, River Bottom Forest         Dicr39 = 6         Circ39 = 7, River Bottom Forest         Dicr39 = 6         Circ39 = 7, River Bottom Forest         Dicr39 = 6         Circ39 = 7, River Bottom Forest         Dicr39 = 6         Circ39 = 7, River Bottom Forest         Dicr39 = 6         Circ39 = 7, River Bottom Forest         Mixed Hardwood and Pine (Maple, White F         Basswood, etc)         White Pine, Mixed White Pine and Red Pin   | Developed<br>5 habitats                                    | 0<br>405,129                 | 162,528<br>360,984            | (162,528)<br>44,145          | 11%                                |
| Circ39 = 6         Circ39 = 3, Conifer Bogs and Swamps         Jack Pine Barrens and Openings         No Similar Presettiement Cover Class         4 habitats         Circ39 = 1-4, Wet Prairie         Circ39 = 6, Circ39 = 9, Lakes         Circ39 = 8, Conifer Bogs and Swamps         Circ39 = 6         Circ39 = 7, River Bottom Forest         Jack Pine Barrens and Openings         Mixed Hardwood and Pine (Maple, White Pine and Red Pine Maple, Basswood, etc)         White Pine, Mixed White Vine and Red Pine Maple, White Pine, Marked White Pine, Marked Pine   | Marsh  | 23,657                       | 6,731                         | 16,926                       | 72%                                |
| Jack Pine Barrens and Openings         Circ39 = 1-4, Wet Prairie         Circ39 = 6         Circ39 = 6         Circ39 = 6         Circ39 = 8. Conifer Bogs and Swamps         Circ39 = 6         Circ39 = 6         Circ39 = 8. Conifer Bogs and Swamps         Circ39 = 7. River Bottom Forest         Nixed Hardwoods (oak, maple, bass hickory)         Circ39 = 6         Circ39 = 6         Circ39 = 6         Circ39 = 8. Conifer Bogs and Swamps         Jack Pine Barrens and Openings         Mixed Hardwood and Pine (Maple, White F         Basswood, etc)         White Pine, Mixed White Pine and Red Pir         Circ39 = 8. Conifer Bogs and Swamps         Jack Pine Barrens and Openings         Mixed Hardwood and Pine (Maple, White F         Basswood, etc)         White Pine, Mixed White Pine and Red Pir         Circ39 = 7. River Bottom Forest         Mixed Hardwood and Pine (Maple, White F         Basswood, etc)         White Pine, Mixed White Pine and Red Pir </td <td>Lowland Shrub</td> <td>64,872</td> <td>95,535</td> <td>(30,663)</td> <td>(47%)</td>   | Lowland Shrub  | 64,872                       | 95,535                        | (30,663)                     | (47%)                              |
| No Similar Presettiement Cover Class           21stothorus palustris         4 habitats           Circ39 = 1-4, Wet Prairie         Circ39 = 90, Lakes           Circ39 = 6         Circ39 = 8, Conifer Bogs and Swamps           21stothorus platensis         4 habitats           Circ39 = 8, Conifer Bogs and Swamps         No Similar Presettlement Cover Class           20ccyzus erythropthalmus         7 habitats           20ccyzus erythropthalmus         Agen-Birch (trending to Conifers)           Big Woods - Hardwood and Pine (Maple, White Flasswood, etc)         White Pine, Mixed White Pine and Red Pin           20ntopus virens         5 habitats         Appen-Birch (trending to Conifers)           Big Woods - Hardwood (cak, maple, bass hickory)         Circ39 = 1.4, Wet Prairie           20cr39 = 1.4, Wet Prairie  | Lowland Conifer Forest                                     | 260,017                      | 92,329                        | 167,689                      | 64%                                |
| Zistothorus palustris       4 habitats         Circ39 = 1.4, Wet Prairie         Circ39 = 6, Circ39 = 90, Lakes         Circ39 = 8, Conifer Bogs and Swamps         2 habitats         Circ39 = 6, Conifer Bogs and Swamps         Circ39 = 7, River Bottom Forest         Aspen-Birch (trending to Conifers)         Big Woods - Hardwoods (oak, maple, bass hickory)         Circ39 = 7, River Bottom Forest         Jack Pine Barrens and Openings         Mixed Hardwood and Pine (Maple, White F         Basswood, etc)         White Pine, Mixed White Pine and Red Pir         Circ39 = 8, Conifer Bogs and Swamps         Jack Pine Barrens and Openings         Mixed Hardwood and Pine (Maple, White F         Basswood, etc)         White Pine, Mixed White Pine and Red Pir         Circ39 = 7, River Bottom Forest         Mixed Hardwood and Pine (Maple, White F         Basswood, etc)         White Pine, Mixed White Pine and Red Pir         Circ39 = 7, River Bottom Forest         Mixed Hardwood and Pine (Maple, White F         Basswood, etc)         White Pine   | Upland Shrub   | 56,583                       | 101,459                       | (44,876)                     | (79%)                              |
| Circ39 = 1.4, Wet Prairie         Circ39 = 8, Conifer Bogs and Swamps         No Similar Presettlement Cover Class         Prabibitats         Circ39 = 8, Conifer Bogs and Swamps         No Similar Presettlement Cover Class         Prabibitats         Circ39 = 6         Circ39 = 7, River Bottom Forest         Uack Pine Barrens and Openings         Mixed Hardwood and Pine (Maple, White F         Basswood, etc)         White Pine, Mixed White Pine and Red Pir         Circ39 = 6         Circ39 = 7, River Bottom Forest         Mixed Hardwood and Pine (Maple,  | Grassland<br>4 habitats                                    | 0<br>400,839                 | 64,931<br>251,198             | (64,931)<br>149,642          | 37%                                |
| Circ39 = 6, Circ39 = 90, Lakes         Circ39 = 8, Conifer Bogs and Swamps         Circ39 = 8, Conifer Bogs and Swamps         Circ39 = 6         Circ39 = 8, Conifer Bogs and Swamps         No Similar Presettlement Cover Class         Coccyzus erythropthalmus       7 habitats         Appen-Birch (frending to Conifers)         Big Woods - Hardwoods (oak, maple, bass hickory)         Circ39 = 6         Circ39 = 7, River Bottom Forest         Jack Pine Barrens and Openings         Mixed Hardwood and Pine (Maple, White F         Basswood, etc)         White Pine, Mixed White Pine and Red Pir         Circ39 = 8, Conifer Bogs and Swamps         Jack Pine Barrens and Openings         Mixed Hardwood and Pine (Maple, White F         Basswood, etc)         White Pine, Mixed White Pine and Red Pir         White Pine, Mixed White Pine and Red Pir         Circ39 = 7, River Bottom Forest         Mixed Hardwood and Pine (Maple, White F         Basswood, etc)         White Pine, Mixed White Pine and Red Pir         Circ39 = 1, Wet Prairie   | Marsh  | 23,657                       | 6,731                         | 16,926                       | 72%                                |
| Circ39 = 6         Circ39 = 1, 4, Wet Prairie         Circ39 = 1, 4, Wet Prairie         Circ39 = 6, Conifer Bogs and Swamps         No Similar Presettlement Cover Class         Corc39 = 8, Conifer Bogs and Swamps         No Similar Presettlement Cover Class         Corc39 = 6         Circ39 = 7, River Bottom Forest         Jack Pine Barrens and Openings         Mixed Hardwood and Pine (Maple, White F         Baswood, etc)         White Pine, Mixed White Pine and Red Pin         Circ39 = 7, River Bottom Forest         Jack Pine Barrens and Openings         Mixed Hardwood and Pine (Maple, White F         Baswood, etc)         White Pine, Mixed White Pine and Red Pin         Circ39 = 6, Circ39 = 8, Conifer Bogs and Swamps         Jack Pine Barrens and Openings         Mixed Hardwood and Pine (Maple, White F         Basswood, etc)         White Pine, Mixed White Pine and Red Pin         Mixed Hardwood and Pine (Maple, White F         Basswood, etc)         White Pine, Mixed White Pine and Red Pin         Circ39 = 7, River Bottom Forest         Mixed Hardwood and Pine (Maple, White F         Basswood, etc)         White Pine, Mixed White Pine and Red Pin         Circ39 = 1, 4, Wet Prairie         <  | Aquatic  | 52,293                       | 56,604                        | (4,311)                      | (8%)                               |
| Clistothorus platensis       4 habitats         Circ39 = 1-4, Wet Prairie         Circ39 = 6         Circ39 = 8, Conifer Bogs and Swamps         No Similar Presettlement Cover Class         Zoccyzus erythropthalmus         7 habitats         Aspen-Birch (trending to Conifers)         Big Woods - Hardwoods (oak, maple, bass<br>hickory)         Circ39 = 7, River Bottom Forest         Jack Pine Barrens and Openings         Mixed Hardwood and Pine (Maple, White F<br>Basswood, etc)         White Pine, Mixed White Pine and Red Pir         Circ39 = 8, Conifer Bogs and Swamps         Jack Pine Barrens and Openings         Mixed Hardwood and Pine (Maple, White F         Basswood, etc)         White Pine, Mixed White Pine and Red Pir         Stabitats         Circ39 = 5, Conifer Bogs and Swamps         Jack Pine Barrens and Openings         Mixed Hardwood and Pine (Maple, White F         Basswood, etc)         White Pine, Mixed White Pine and Red Pir         Circ39 = 7, River Bottom Forest         Mixed Hardwood and Pine (Maple, White F         Basswood, etc)         White Pine, Mixed White Pine and Red Pir         Circ39 = 1, 4, Wet Prairie         Circ39 = 1, 4, Wet Prairie         Circ39 = 1, 4, Wet Prairie <td>Lowland Shrub</td> <td>64,872</td> <td>95,535</td> <td>(30,663)</td> <td>(47%)</td>  | Lowland Shrub  | 64,872                       | 95,535                        | (30,663)                     | (47%)                              |
| Circ39 = 1-4, Wet Prairie         Circ39 = 6         Circ39 = 8, Conifer Bogs and Swamps         No Similar Presettlement Cover Class         7 habitats         Aspen-Birch (trending to Conifers)         Big Woods - Hardwoods (oak, maple, bass<br>hickory)         Circ39 = 6         Circ39 = 7, River Bottom Forest         Jack Pine Barrens and Openings         Mixed Hardwood and Pine (Maple, White F         Basswood, etc)         White Pine, Mixed White Pine and Red Pir         Circ39 = 8, Conifer Bogs and Swamps         Mixed Hardwood and Pine (Maple, White F         Basswood, etc)         White Pine, Mixed White Pine and Red Pir         Circ39 = 7, River Bottom Forest         Dickory         Circ39 = 6, Conifer Bogs and Swamps         Circ39 = 6, Conifer Bogs and Swamps         Dickory = 0, Lakes         Circ39 = 1,4, Wet Prairie         Circ39 = 6, Conifer Bogs and Swamps         Dickory = 0, Lakes         Circ39 = 5, Conifer Bogs and Swamps         Circ39 = 6, Conifer Bogs a   | Lowland Conifer Forest                                     | 260,017                      | 92,329                        | 167,689                      | 64%                                |
| Circ39 = 6.         Circ39 = 8. Conifer Bogs and Swamps         No Similar Presettlement Cover Class         Aspen-Birch (trending to Conifers)         Big Woods - Hardwoods (oak, maple, bass hickory)         Circ39 = 6.         Circ39 = 7. River Bottom Forest         Jack Pine Barrens and Openings         Mixed Hardwood and Pine (Maple, White Fines and Swamps)         Jack Pine Barrens and Openings         Mixed Hardwood and Pine (Maple, White Fines and Openings)         Jack Pine Barrens and Openings         Mixed Hardwood and Pine (Maple, White Fines and Openings)         Jack Pine Barrens and Openings         Mixed Hardwood and Pine (Maple, White Fines and Openings)         Jack Pine Barrens and Openings         Mixed Hardwood and Pine (Maple, White Fines and Red Pines)         Si habitats         Circ39 = 8. Conifer Bogs and Swamps         Cantopus virens       5 habitats         Circ39 = 7. River Bottom Forest         Mixed Hardwood and Pine (Maple, White Fines and Red Pines Mixed White Pine Mixed White Pine and Red Pines Circ39 = 1.4, Wet Prairie         Circ39 = 1.4, Wet Prairie       Circ39 = 1.4, Wet Prairie         Circ39 = 3. Conifer Bogs and Swamps       Aspen-Birch (trending to Conifers)         Big Woods - Hardwoods (oak, maple, bass hi   | 4 habitats   | 348,546                      | 259,525                       | 89,021                       | 26%                                |
| Circ39 = 8, Conifer Bogs and Swamps<br>No Similar Presettlement Cover Class         2000000000000000000000000000000000000  | Marsh<br>Lowland Shrub                                     | 23,657<br>64,872             | 6,731<br>95,535               | 16,926<br>(30,663)           | 72%<br>(47%)                       |
| No Similar Presettlement Cover Class           Zoccyzus erythropthalmus         7 habitats           Aspen-Birch (trending to Conifers)         Big Woods - Hardwoods (oak, maple, bass hickory)           Circ39 = 6         Circ39 = 6           Circ39 = 7, River Bottom Forest         Jack Pine Barrens and Openings           Mixed Hardwood and Pine (Maple, White Fine, Mixed White Pine, Mixed Vhite P  | Lowland Conifer Forest                                     | 260,017                      | 95,535                        | 167,689                      | 64%                                |
| Coccyzus erythropthalmus         7 habitats           Aspen-Birch (trending to Conifers)<br>Big Woods - Hardwoods (oak, maple, bass<br>hickory)         Big Woods - Hardwoods (oak, maple, bass<br>hickory)           Circ39 = 6         Circ39 = 7, River Bottom Forest           Jack Pine Barrens and Openings         Mixed Hardwood and Pine (Maple, White F<br>Basswood, etc)           White Pine, Mixed White Pine and Red Pir         6           Circ39 = 6         Circ39 = 6           Circ39 = 6         Circ39 = 6           Circ39 = 8         Conifer Bogs and Swamps           Jack Pine Barrens and Openings         Mixed Hardwood and Pine (Maple, White F<br>Basswood, etc)           White Pine, Mixed White Pine and Red Pir         Big Woods - Hardwoods (oak, maple, bass<br>hickory)           Circ39 = 7, River Bottom Forest         Big Woods - Hardwoods (oak, maple, bass<br>hickory)           Circ39 = 7, River Bottom Forest         Mixed Hardwood and Pine (Maple, White F<br>Basswood, etc)           White Pine, Mixed White Pine and Red Pir         Basswood, etc)           White Pine, Mixed White Pine and Red Pir         Circ39 = 1.4, Wet Prairie           Circ39 = 1.4, Wet Prairie         Circ39 = 6           Circ39 = 1.4, Wet Prairie         Circ39 = 0, Lakes           Dendroica caerulescens         4 habitats           Circ39 = 5, Circ39 = 90, Lakes         4           Dendroica castanea <t< td=""><td>Grassland</td><td>0</td><td>64,931</td><td>(64,931)</td><td></td></t<>   | Grassland  | 0                            | 64,931                        | (64,931)                     |                                    |
| Big Woods - Hardwoods (oak, maple, bass<br>hickory)         Circ39 = 6         Circ39 = 7, River Bottom Forest         Jack Pine Barrens and Openings         Mixed Hardwood and Pine (Maple, White F<br>Basswood, etc)         White Pine, Mixed White Pine and Red Pir         Circ39 = 6         Circ39 = 6         Circ39 = 6         Circ39 = 8, Conifer Bogs and Swamps         Jack Pine Barrens and Openings         Mixed Hardwood and Pine (Maple, White F         Basswood, etc)         White Pine, Mixed White Pine and Red Pir         Contopus virens       5 habitats         Circ39 = 7, River Bottom Forest         Big Woods - Hardwoods (oak, maple, bass<br>hickory)         Circ39 = 7, River Bottom Forest         White Pine, Mixed White Pine and Red Pir         Datatas         Circ39 = 6, Circ39 = 1-4, Wet Prairie         Circ39 = 6, Circ39 = 0, Lakes         Circ39 = 1-4, Wet Prairie   | 7 habitats   | 667,211                      | 588,966                       | 78,245                       | 12%                                |
| hickory)         Circ39 = 6         Circ39 = 7, River Bottom Forest         Jack Pine Barrens and Openings         Mixed Hardwood and Pine (Maple, White F         Basswood, etc)         White Pine, Mixed White Pine and Red Pir         Contopus cooperi       5 habitats         Circ39 = 6         Circ39 = 7, River Bottom Forest         Mixed Hardwood and Pine (Maple, White F         Basswood, etc)         White Pine, Mixed White Pine and Red Pir         Circ39 = 1.4, Wet Prairie         Circ39 = 1.4, Wet Prairie         Circ39 = 5, Circ39 = 90, Lakes         4 habitats         Circ39 = 5, Circ39 = 90, Lakes  | Aspen/White Birch  | 261,391                      | 277,692                       | (16,300)                     | (6%)                               |
| Circ39 = 6         Circ39 = 7, River Bottom Forest         Jack Pine Barrens and Openings         Mixed Hardwood and Pine (Maple, White Fine Basswood, etc)         White Pine, Mixed White Pine and Red Pir         Contopus cooperi       5 habitats         Circ39 = 8, Conifer Bogs and Swamps         Jack Pine Barrens and Openings         Mixed Hardwood and Pine (Maple, White Fine Basswood, etc)         White Pine, Mixed White Pine and Red Pir         Contopus virens       5 habitats         Stasswood, etc)         White Pine, Mixed White Pine and Red Pir         Contopus virens       5 habitats         Circ39 = 7, River Bottom Forest         Mixed Hardwood and Pine (Maple, White Fines Saswood, etc)         White Pine, Mixed White Pine and Red Pir         Circ39 = 7, River Bottom Forest         Mixed Hardwood and Pine (Maple, White Fines Saswood, etc)         White Pine, Mixed White Pine and Red Pir         Circ39 = 6         Circ39 = 6         Circ39 = 6         Circ39 = 6         Circ39 = 5, Circ39 = 90, Lakes         Opendroica caerulescens         4 habitats         Circ39 = 5, Conifer Bogs and Swamps         Dig Woods - Hardwood and Pine (Maple, White Fines Saswood, etc)         White Pine, Mixed White Pine and R   | vood, Upland Deciduous Forest                              | 18,830                       | 23,387                        | (4,557)                      | (24%)                              |
| Circ39 = 7, River Bottom Forest         Jack Pine Barrens and Openings         Mixed Hardwood and Pine (Maple, White Flasswood, etc)         White Pine, Mixed White Pine and Red Pir         Circ39 = 8, Conifer Bogs and Swamps         Jack Pine Barrens and Openings         Mixed Hardwood and Pine (Maple, White Fine, Mixed White Pine, Maple, White Fine, Mixed White Pine and Red Pir         Contopus virens       5 habitats         Circ39 = 7, River Bottom Forest         Mixed Hardwood and Pine (Maple, White Fine, Mixed White Pine, Mixed Vine Pine, Mixed Pir         Coturnicops noveboracensis       3 habitats         Circ39 = 7, River Bottom Forest       Mixed Hardwood and Pine (Maple, White Flasswood, etc)         White Pine, Mixed White Pine and Red Pir       Circ39 = 1-4, Wet Prairie         Circ39 = 1-4, Wet Prairie       Circ39 = 6, Conifer Bogs and Swamps         Cygnus buccinator       2 habitats         Circ39 = 1-4, Wet Prairie       Circ39 = 6, Conifer Bogs and Swamps         Cygnus buccinator       2 habitats         Circ39 = 5, Circ39 = 90, Lakes       4 habitats         Dendroica caerulescens       4 habitats         Circ39 = 6, Conifer Bogs and Swamps       Mixed Hardwood and Pine (Maple, White Flassw   | Lowland Shrub  | 64,872                       | 95,535                        | (30,663)                     | (47%)                              |
| Jack Pine Barrens and Openings         Mixed Hardwood and Pine (Maple, White F         Basswood, etc)         White Pine, Mixed White Pine and Red Pir         Contopus cooperi       5 habitats         Circ39 = 6         Circ39 = 8, Conifer Bogs and Swamps         Jack Pine Barrens and Openings         Mixed Hardwood and Pine (Maple, White F         Basswood, etc)         White Pine, Mixed White Pine and Red Pir         Contopus virens       5 habitats         Spen-Birch (trending to Conifers)         Big Woods - Hardwoods (oak, maple, bass hickory)         Circ39 = 7, River Bottom Forest         Mixed Hardwood and Pine (Maple, White F         Basswood, etc)         White Pine, Mixed White Pine and Red Pir         Circ39 = 1.4, Wet Prairie         Circ39 = 6         Circ39 = 6.         Circ39 = 6.         Circ39 = 1.4, Wet Prairie         Circ39 = 1.4, Wet Prairie         Circ39 = 5. Circ39 = 9.0, Lakes         Dendroica caerulescens       4 habitats         Aspen-Birch (trending to Conifers)         Big Woods - Hardwood (oak, maple, bass hickory)         Mixed Hardwood and Pine (Maple, White F         Basswood, etc)       White Pine, Mixed White Pine and Red Pir         Dendroica   | Lowland Conifer-Deciduous mix, Lowland Deciduous           | 39,105                       | 17,651                        | 21,454                       | 55%                                |
| Mixed Hardwood and Pine (Maple, White F<br>Basswood, etc)<br>White Pine, Mixed White Pine and Red Pir<br>Cros9 = 6<br>Circ39 = 8, Conifer Bogs and Swamps<br>Jack Pine Barrens and Openings<br>Mixed Hardwood and Pine (Maple, White F<br>Basswood, etc)<br>White Pine, Mixed White Pine and Red Pir<br>Shabitats<br>Contopus virens<br>Shabitats<br>Circ39 = 7, River Bottom Forest<br>Mixed Hardwood and Pine (Maple, White F<br>Basswood, etc)<br>White Pine, Mixed White Pine and Red Pir<br>Coturnicops noveboracensis<br>Shabitats<br>Circ39 = 7, River Bottom Forest<br>Circ39 = 7, River Bottom Forest<br>Circ39 = 7, River Bottom Forest<br>Circ39 = 1-4, Wet Prairie<br>Circ39 = 6<br>Circ39 = 1-4, Wet Prairie<br>Circ39 = 0, Lakes<br>Circ39 = 1-4, Wet Prairie<br>Circ39 = 5, Circ39 = 0, Lakes<br>Dendroica caerulescens<br>Aspen-Birch (trending to Conifers)<br>Big Woods - Hardwoods (oak, maple, bass<br>hickory)<br>Mixed Hardwood and Pine (Maple, White F<br>Basswood, etc)<br>White Pine, Mixed White Pine and Red Pir<br>Dendroica caerulescens<br>Ababitats<br>Circ39 = 5, Circ39 = 90, Lakes<br>Dendroica caerulescens<br>Ababitats<br>Circ39 = 1-4, Wet Prairie<br>Circ39 = 5, Circ39 = 90, Lakes<br>Dendroica caerulescens<br>Ababitats<br>Circ39 = 1, Albitats<br>Circ39 = 1, Albitats<br>Circ39 = 1, Albitats<br>Circ39 = 1, Albitats<br>Circ39 = 1, Conifer Bogs and Swamps<br>Circ39 = 0, Conifer Bogs and Swamps<br>Circ39 = 6, Conifer Bogs and Swamps<br>Circ39 = 6, Conifer Bogs and Swamps<br>Circ39 = 8, Conifer Bogs and Swamps<br>Mixed Hardwood and Pine (Maple, White F<br>Basswood, etc)<br>White Pine, Mixed White Pine and Red Pir<br>Dendroica tigrina<br>3 habitats<br>Circ39 = 6, Conifer Bogs and Swamps<br>Mixed Hardwood and Pine (Maple, White F<br>Basswood, etc)<br>White Pine, Mixed White Pine and Red Pir<br>Dendroica tigrina<br>3 habitats<br>Circ39 = 6, Conifer Bogs and Swamps<br>Mixed Hardwood and Pine (Maple, White F<br>Basswood, etc)<br>White Pine, Mixed White Pine and Red Pir<br>Ahabitats<br>Circ39 = 6, Conifer Bogs and Swamps<br>Mixed Hardwood and Pine (Maple, White F<br>Basswood, etc)<br>White Pine, Mixed Hardwood and Pine (Maple, White F<br>Basswood, etc)<br>White Pine, Mixed White Pine and Red Pir<br>Ahabitats<br>Circ39 = 6, Conifer Bogs and Swamps<br>Mixed Hardwood a | Forest   |                              |                               |                              |                                    |
| Basswood, etc)           White Pine, Mixed White Pine and Red Pir           Contopus cooperi         5 habitats           Circ39 = 6         Circ39 = 6           Circ39 = 8, Conifer Bogs and Swamps         Jack Pine Barrens and Openings           Mixed Hardwood and Pine (Maple, White Fines, Mixed White Pine, and Red Pir           White Pine, Mixed White Pine and Red Pir           Contopus virens         5 habitats           Aspen-Birch (trending to Conifers)           Big Woods - Hardwoods (oak, maple, bass hickory)           Circ39 = 7, River Bottom Forest           Mixed Hardwood and Pine (Maple, White Fines, Mixed White Pine, Mixed White Pine and Red Pir           Coturnicops noveboracensis         3 habitats           Circ39 = 1.4, Wet Prairie         Circ39 = 6           Circ39 = 6         Circ39 = 1.4, Wet Prairie           Circ39 = 6, Circ39 = 1.4, Wet Prairie         Circ39 = 1.4, Wet Prairie           Circ39 = 1.4, Wet Prairie         Circ39 = 1.4, Wet Prairie           Circ39 = 1.4, Wet Prairie         Circ39 = 5, Circ39 = 9, Lakes           Dendroica caerulescens         4 habitats           Aspen-Birch (trending to Conifers)         Big Woods - Hardwood and Pine (Maple, White Fines and Red Pir           Dendroica castanea         3 habitats         Circ39 = 8, Conifer Bogs and Swamps           Mixed Hardwood and Pine   | Upland Shrub   | 56,583                       | 101,459                       | (44,876)                     | (79%)                              |
| White Pine, Mixed White Pine and Red Pir           Sontopus cooperi         5 habitats           Circ39 = 6         Circ39 = 6           Circ39 = 8, Conifer Bogs and Swamps<br>Jack Pine Barrens and Openings         Mixed Hardwood and Pine (Maple, White F<br>Basswood, etc)           White Pine, Mixed White Pine and Red Pir         5 habitats           Contopus virens         5 habitats           Aspen-Birch (trending to Conifers)         Big Woods - Hardwoods (oak, maple, bass<br>hickory)           Circ39 = 7, River Bottom Forest         White Pine, Mixed White Pine and Red Pir           Circ39 = 7, River Bottom Forest         Circ39 = 14, Wet Prairie           Circ39 = 6         Circ39 = 6           Circ39 = 6         Circ39 = 6           Circ39 = 5, Circ39 = 0, Lakes         Circ39 = 5, Circ39 = 0, Lakes           Dendroica caerulescens         4 habitats           Circ39 = 5, Circ39 = 0, Lakes         Aspen-Birch (trending to Conifers)           Big Woods - Hardwoods (oak, maple, bass<br>hickory)         Mixed Hardwood and Pine (Maple, White F<br>Basswood, etc)           White Pine, Mixed White Pine and Red Pir         Basswood, etc)           White Pine, Mixed White Pine and Red Pir         Basswood, etc)           White Pine, Mixed White Pine and Red Pir         Basswood, etc)           White Pine, Mixed White Pine and Red Pir         Basswood, etc)  | ne, Upland Conifer-Deciduous mix                           | 59,860                       | 5,293                         | 54,567                       | 91%                                |
| Contopus cooperi         5 habitats           Circ39 = 6         Circ39 = 8. Conifer Bogs and Swamps           Circ39 = 8. Conifer Bogs and Swamps         Mixed Hardwood and Pine (Maple, White Flasswood, etc)           White Pine, Mixed White Pine and Red Pir         Basswood, etc)           White Pine, Mixed White Pine and Red Pir         Big Woods - Hardwoods (oak, maple, bass hickory)           Circ39 = 7, River Bottom Forest         Mixed Hardwood and Pine (Maple, White Flasswood, etc)           White Pine, Mixed White Pine and Red Pir         Big Woods - Hardwoods (oak, maple, bass hickory)           Circ39 = 7, River Bottom Forest         Mixed Hardwood and Pine (Maple, White Flasswood, etc)           White Pine, Mixed White Pine and Red Pir         Circ39 = 6           Circ39 = 14. Wet Prairie         Circ39 = 6           Circ39 = 6         Circ39 = 6           Circ39 = 14. Wet Prairie         Circ39 = 6           Circ39 = 5, Circ39 = 90, Lakes         2           Dendroica caerulescens         4 habitats           Circ39 = 5, Circ39 = 90, Lakes         4           Abstitats         Aspen-Birch (trending to Conifers)           Big Woods - Hardwood and Pine (Maple, White Flasswood, etc)         White Pine, Mixed White Pine and Red Pir           Dendroica castanea         3 habitats         Circ39 = 8, Conifer Bogs and Swamps           Mixed Hardwood and Pi   | Upland Conifer Forest, Pine                                | 166,570                      | 67,950                        | 98,620                       | 59%                                |
| Circ39 = 6         Circ39 = 8, Conifer Bogs and Swamps         Jack Pine Barrens and Openings         Mixed Hardwood and Pine (Maple, White Flasswood, etc)         White Pine, Mixed White Pine and Red Pir         Shabitats         Aspen-Birch (trending to Conifers)         Big Woods - Hardwoods (oak, maple, bass hickory)         Circ39 = 7, River Bottom Forest         Mixed Hardwood and Pine (Maple, White Flasswood, etc)         White Pine, Mixed White Pine and Red Pir         Circ39 = 1, 4, Wet Prairie         Circ39 = 6         Circ39 = 6         Circ39 = 6, Conifer Bogs and Swamps         Circ39 = 6, Conifer Bogs and Swamps         Circ39 = 1,4, Wet Prairie         Circ39 = 5, Circ39 = 9, Lakes         Pendroica caerulescens         4 habitats         Circ39 = 1,4, Wet Prairie         Circ39 = 5, Circ39 = 9, Lakes         Pendroica caerulescens         4 habitats         Circ39 = 8, Conifer Bogs and Swamps         Dig Woods - Hardwood and Pine (Maple, White Flasswood, etc)         White Pine, Mixed White Pine and Red Pir         Dendroica castanea       3 habitats         Circ39   | 5 habitats   | 607,901                      | 362,565                       | 245,336                      | 40%                                |
| Jack Pine Barrens and Openings<br>Mixed Hardwood and Pine (Maple, White F<br>Basswood, etc)<br>White Pine, Mixed White Pine and Red Pir<br>Shabitats<br>Aspen-Birch (trending to Conifers)<br>Big Woods - Hardwoods (oak, maple, bass<br>hickory)<br>Circ39 = 7, River Bottom Forest<br>Mixed Hardwood and Pine (Maple, White F<br>Basswood, etc)<br>White Pine, Mixed White Pine and Red Pir<br>Coturnicops noveboracensis<br>3 habitats<br>Circ39 = 1-4, Wet Prairie<br>Circ39 = 6<br>Circ39 = 8, Conifer Bogs and Swamps<br>Cygnus buccinator<br>Circ39 = 1-4, Wet Prairie<br>Circ39 = 5, Circ39 = 90, Lakes<br>Dendroica caerulescens<br>4 habitats<br>Circ39 = 5, Circ39 = 90, Lakes<br>Dendroica castanea<br>3 habitats<br>Circ39 = 5, Circ39 = 90, Lakes<br>Dendroica castanea<br>3 habitats<br>Circ39 = 8, Conifer Bogs and Swamps<br>Big Woods - Hardwoods (oak, maple, bass<br>hickory)<br>Mixed Hardwood and Pine (Maple, White F<br>Basswood, etc)<br>White Pine, Mixed White Pine and Red Pir<br>Dendroica castanea<br>3 habitats<br>Circ39 = 8, Conifer Bogs and Swamps<br>Mixed Hardwood and Pine (Maple, White F<br>Basswood, etc)<br>White Pine, Mixed White Pine and Red Pir<br>Dendroica tigrina<br>3 habitats<br>Circ39 = 8, Conifer Bogs and Swamps<br>Mixed Hardwood and Pine (Maple, White F<br>Basswood, etc)<br>White Pine, Mixed White Pine and Red Pir<br>Dendroica tigrina<br>3 habitats<br>Circ39 = 1-4, Wet Prairie<br>Circ39 = 6<br>Jack Pine Barrens and Openings<br>No Similar Presettlement Cover Class<br>Empidonax minimus<br>5 habitats<br>Aspen-Birch (trending to Conifers)<br>Big Woods - Hardwoods (oak, maple, bass<br>Discondar Pine (Maple, White Pine,  | Lowland Shrub  | 64,872                       | 95,535                        | (30,663)                     | (47%)                              |
| Mixed Hardwood and Pine (Maple, White Flasswood, etc)         White Pine, Mixed White Pine and Red Pin         Stabilities         Aspen-Birch (trending to Conifers)         Big Woods - Hardwoods (oak, maple, bass<br>hickory)         Circ39 = 7, River Bottom Forest         Mixed Hardwood and Pine (Maple, White Flasswood, etc)         White Pine, Mixed White Pine and Red Pin         Chrc39 = 1-4, Wet Prairie         Circ39 = 6         Circ39 = 6         Circ39 = 5, Conifer Bogs and Swamps         Circ39 = 1-4, Wet Prairie         Circ39 = 1-4, Wet Prairie         Circ39 = 1-4, Wet Prairie         Circ39 = 5, Circ39 = 90, Lakes         Dendroica caerulescens       4 habitats         Circ39 = 5, Circ39 = 90, Lakes         Dendroica caerulescens       4 habitats         Circ39 = 5, Conifer Bogs and Swamps         Dig Woods - Hardwood and Pine (Maple, White Flasswood, etc)         White Pine, Mixed White Pine and Red Pin         White Pine, Mixed White Pine and Red Pin         Dendroica castanea       3 habitats         Circ39 = 8, Conifer Bogs and Swamps         Circ39 = 8, Conifer Bogs and Swamps         Mixed Hardwood and Pine (Maple, White Flasswood, etc)         White Pine, Mixed White Pine and Red Pin         Dendroica tigrina  | Lowland Conifer Forest                                     | 260,017                      | 92,329                        | 167,689                      | 64%                                |
| Basswood, etc)           White Pine, Mixed White Pine and Red Pir           Contopus virens         5 habitats           Aspen-Birch (frending to Conifers)           Big Woods - Hardwoods (oak, maple, bass<br>hickory)           Circ39 = 7, River Bottom Forest           Mixed Hardwood and Pine (Maple, White F<br>Basswood, etc)           White Pine, Mixed White Pine and Red Pir           Coturnicops noveboracensis         3 habitats           Circ39 = 1-4, Wet Prairie           Circ39 = 6, Conifer Bogs and Swamps           Cygnus buccinator         2 habitats           Circ39 = 5, Circ39 = 9, Lakes           Circ39 = 5, Circ39 = 9, Lakes           Dendroica caerulescens         4 habitats           Aspen-Birch (trending to Conifers)           Big Woods - Hardwoods (oak, maple, bass<br>hickory)           Mixed Hardwood and Pine (Maple, White F<br>Basswood, etc)           White Pine, Mixed White Pine and Red Pir           Dendroica castanea         3 habitats           Circ39 = 8, Conifer Bogs and Swamps           Mixed Hardwood and Pine (Maple, White F<br>Basswood, etc)           White Pine, Mixed White Pine and Red Pir           Dendroica tigrina         3 habitats           Circ39 = 8, Conifer Bogs and Swamps           Mixed Hardwood and Pine (Maple, White F<br>Basswood, etc)           White  | Upland Shrub   | 56,583                       | 101,459                       | (44,876)                     | (79%)                              |
| White Pine, Mixed White Pine and Red Pir           Contopus virens         5 habitats           Aspen-Birch (trending to Conifers)         Big Woods - Hardwoods (oak, maple, bass hickory)           Circ39 = 7, River Bottom Forest         Mixed Hardwood and Pine (Maple, White Fine and Red Pir           Mixed Hardwood and Pine (Maple, White Fine And Red Pir         Stabitats           Circ39 = 1.4, Wet Prairie         Circ39 = 6.           Circ39 = 5.         Circ39 = 6.           Circ39 = 5.         Circ39 = 5.           Circ39 = 5.         Circ39 = 9.           Dendroica caerulescens         4 habitats           Aspen-Birch (trending to Conifers)         Big Woods - Hardwoods (oak, maple, bass hickory)           Mixed Hardwood and Pine (Maple, White Fine and Red Pir         Babitats           Circ39 = 5.         Conifer Bogs and Swamps           Dendroica castanea         3 habitats           Circ39 = 8.         Conifer Bogs and Swamps           Dist         White Pine, Mixed White Pine and Red Pir           Dendroica castanea         3 habitats           Circ39 = 8.         Conifer Bogs and Swamps           Circ39 =   | ne, Upland Conifer-Deciduous mix                           | 59,860                       | 5,293                         | 54,567                       | 91%                                |
| Contopus virens         5 habitats           Aspen-Birch (trending to Conifers)<br>Big Woods - Hardwoods (oak, maple, bass<br>hickory)         Sig Woods - Hardwoods (oak, maple, bass<br>hickory)           Circ39 = 7, River Bottom Forest         Mixed Hardwood and Pine (Maple, White F<br>Basswood, etc)           White Pine, Mixed White Pine and Red Pir         Circ39 = 1.4, Wet Prairie           Circ39 = 6         Circ39 = 6.           Circ39 = 6         Circ39 = 6.           Circ39 = 5, Circ39 = 9.0, Lakes         Circ39 = 5, Circ39 = 9.0, Lakes           Dendroica caerulescens         4 habitats           Circ39 = 5, Circ39 = 90, Lakes         Eig Woods - Hardwoods (oak, maple, bass<br>hickory)           Mixed Hardwood and Pine (Maple, White F<br>Basswood, etc)         White Pine, Mixed White Pine and Red Pir           Dendroica castanea         3 habitats         Circ39 = 8, Conifer Bogs and Swamps           Circ39 = 8, Conifer Bogs and Swamps         Circ39 = 8, Conifer Bogs and Swamps           Mixed Hardwood and Pine (Maple, White F<br>Basswood, etc)         White Pine, Mixed White Pine and Red Pir           Dendroica tigrina         3 habitats         Circ39 = 8, Conifer Bogs and Swamps           Mixed Hardwood and Pine (Maple, White F<br>Basswood, etc)         White Pine, Mixed White Pine and Red Pir           Dendroica tigrina         3 habitats         Circ39 = 8, Conifer Bogs and Swamps           Mixed Hardwood and Pine (Maple   | Upland Conifer Forest, Pine                                | 166,570                      | 67,950                        | 98,620                       | 59%                                |
| Aspen-Birch (trending to Conifers)         Big Woods - Hardwoods (oak, maple, bass<br>hickory)         Circ39 = 7, River Bottom Forest         Mixed Hardwood and Pine (Maple, White F<br>Basswood, etc)         White Pine, Mixed White Pine and Red Pir         Coturnicops noveboracensis       3 habitats         Circ39 = 1-4, Wet Prairie         Circ39 = 1-4, Wet Prairie         Circ39 = 1-4, Wet Prairie         Circ39 = 5, Circ39 = 0, Lakes         Dendroica caerulescens         4 habitats         Dendroica caerulescens         4 habitats         Circ39 = 5, Circ39 = 90, Lakes         Dendroica caerulescens         4 habitats         Circ39 = 5, Conifer Bogs and Swamps         Nixed Hardwood and Pine (Maple, White F<br>Basswood, etc)         White Pine, Mixed White Pine and Red Pir         Dendroica castanea       3 habitats         Circ39 = 8, Conifer Bogs and Swamps         Mixed Hardwood and Pine (Maple, White F<br>Basswood, etc)         White Pine, Mixed White Pine and Red Pir         Dendroica tigrina       3 habitats         Circ39 = 8, Conifer Bogs and Swamps         Mixed Hardwood and Pine (Maple, White F<br>Basswood, etc)         White Pine, Mixed White Pine and Red Pir         Dendroica tigrina       3 habitats  | 5 habitats   | 545,756                      | 391,972                       | 153,784                      | 28%                                |
| hickory)         Circ39 = 7, River Bottom Forest         Mixed Hardwood and Pine (Maple, White Flasswood, etc)         White Pine, Mixed White Pine and Red Pir         Circ39 = 1.4, Wet Prairie         Circ39 = 8, Conifer Bogs and Swamps         Zygnus buccinator         2 habitats         Circ39 = 5, Circ39 = 0, Lakes         2 habitats         Circ39 = 5, Circ39 = 0, Lakes         2 habitats         Circ39 = 5, Circ39 = 0, Lakes         2 habitats         Circ39 = 5, Circ39 = 0, Lakes         2 habitats         Circ39 = 5, Circ39 = 0, Lakes         2 habitats         Circ39 = 5, Circ39 = 0, Lakes         2 habitats         Circ39 = 5, Conifer Bogs and Swamps         Dendroica castanea         3 habitats         Circ39 = 8, Conifer Bogs and Swamps         Circ39 = 8, Conifer Bogs and Swamps         Circ39 = 8, Conifer Bogs and Swamps         Mixed Hardwood and Pine (Maple, White Flasswood, etc)         White Pine, Mixed White Pine and Red Pir         Dendroica tigrina       3 habitats         Circ39 = 8, Conifer Bogs and Swamps         Mixed Hardwood and Pine (Maple, White Flasswood, etc)         White Pine, Mixed White Pine and Red Pir         Dendroica  | Aspen/White Birch  | 261,391                      | 277,692                       | (16,300)                     | (6%)                               |
| Mixed Hardwood and Pine (Maple, White File<br>Basswood, etc)           White Pine, Mixed White Pine and Red Pir           Coturnicops noveboracensis         3 habitats           Circ39 = 1.4, Wet Prairie           Circ39 = 6.           Circ39 = 6.           Circ39 = 1.4, Wet Prairie           Circ39 = 1.4, Wet Prairie           Circ39 = 5.           Circ39 = 1.4, Wet Prairie           Circ39 = 5.           Circ39 = 5.           Dendroica caerulescens           4 habitats           Aspen-Birch (trending to Conifers)           Big Woods - Hardwood and Pine (Maple, White File           Basswood, etc)           White Pine, Mixed White Pine and Red Pir           Dendroica castanea         3 habitats           Circ39 = 8.         Conifer Bogs and Swamps           Circ39 = 8.         Conifer Bogs and Swamps           Mixed Hardwood and Pine (Maple, White File           Basswood, etc)         White Pine, Mixed White Pine and Red Pir           White Pine, Mixed White Pine and Red Pir           Dendroica tigrina         3 habitats           Circ39 = 8.         Conifer Bogs and Swamps           Mixed Hardwood and Pine (Maple, White File           Basswood, etc)         White Pine, Mixed White Pine and Red Pir <t< td=""><td></td><td>18,830</td><td>23,387</td><td>(4,557)</td><td>(24%)</td></t<>   |  | 18,830                       | 23,387                        | (4,557)                      | (24%)                              |
| Basswood, etc)           White Pine, Mixed White Pine and Red Pir           Coturnicops noveboracensis         3 habitats           Circ39 = 1-4, Wet Prairie         Circ39 = 6           Circ39 = 5, Conifer Bogs and Swamps         Circ39 = 1-4, Wet Prairie           Circ39 = 1-4, Wet Prairie         Circ39 = 1-4, Wet Prairie           Circ39 = 5, Circ39 = 90, Lakes         Circ39 = 5, Circ39 = 90, Lakes           Dendroica caerulescens         4 habitats           Aspen-Birch (trending to Conifers)         Big Woods - Hardwoods (oak, maple, bass hickory)           Mixed Hardwood and Pine (Maple, White F Basswood, etc)         White Pine, Mixed White Pine and Red Pir           Dendroica castanea         3 habitats         Circ39 = 8, Conifer Bogs and Swamps           Mixed Hardwood and Pine (Maple, White F Basswood, etc)         White Pine, Mixed White Pine and Red Pir           Dendroica tigrina         3 habitats         Circ39 = 8, Conifer Bogs and Swamps           Mixed Hardwood and Pine (Maple, White F Basswood, etc)         White Pine, Mixed White Pine and Red Pir           Delichonyx oryzivorus         4 habitats         Circ39 = 8, Conifer Bogs and Swamps           Mixed Hardwood and Pine (Maple, White F Basswood, etc)         White Pine, Mixed White Pine and Red Pir           Dolichonyx oryzivorus         4 habitats         Circ39 = 6           Olichonyx oryzivorus         <  | Lowland Conifer-Deciduous mix, Lowland Deciduous<br>Forest | 39,105                       | 17,651                        | 21,454                       | 55%                                |
| Coturnicops noveboracensis         3 habitats           Circ39 = 1-4, Wet Prairie         Circ39 = 6           Circ39 = 8, Conifer Bogs and Swamps         2 habitats           Circ39 = 5, Circ39 = 90, Lakes         Circ39 = 5, Circ39 = 90, Lakes           Circ39 = 5, Circ39 = 90, Lakes         Circ39 = 5, Circ39 = 90, Lakes           Dendroica caerulescens         4 habitats           Aspen-Birch (trending to Conifers)         Big Woods - Hardwoods (oak, maple, bass hickory)           Mixed Hardwood and Pine (Maple, White F Basswood, etc)         White Pine, Mixed White Pine and Red Pir           Dendroica castanea         3 habitats         Circ39 = 8, Conifer Bogs and Swamps           Circ39 = 8, Conifer Bogs and Swamps         Circ39 = 8, Conifer Bogs and Swamps           Mixed Hardwood and Pine (Maple, White F Basswood, etc)         White Pine, Mixed White Pine and Red Pir           Dendroica tigrina         3 habitats         Circ39 = 8, Conifer Bogs and Swamps           Mixed Hardwood and Pine (Maple, White F Basswood, etc)         White Pine, Mixed White Pine and Red Pir           Dendroica tigrina         3 habitats         Circ39 = 1.4, Wet Prairie           Circ39 = 1.4, Wet Prairie         Circ39 = 6         Circ39 = 6           Dolichonyx oryzivorus         4 habitats         Circ39 = 6         Jack Pine Barrens and Openings           No Similar Presettlement Cover Class <td></td> <td>59,860</td> <td>5,293</td> <td>54,567</td> <td>91%</td>  |  | 59,860                       | 5,293                         | 54,567                       | 91%                                |
| Circ39 = 1-4, Wet Prairie         Circ39 = 6         Circ39 = 8, Conifer Bogs and Swamps         Circ39 = 1-4, Wet Prairie         Circ39 = 5, Corifs9 = 90, Lakes         Dendroica caerulescens         4 habitats         Aspen-Birch (trending to Conifers)         Big Woods - Hardwoods (oak, maple, bass<br>hickory)         Mixed Hardwood and Pine (Maple, White F<br>Basswood, etc)         White Pine, Mixed White Pine and Red Pir<br>Basswood, etc)         White Pine, Mixed White Pine and Red Pir<br>Basswood, etc)         White Pine, Mixed White Pine and Red Pir<br>Basswood, etc)         White Pine, Mixed White Pine and Red Pir<br>Basswood, etc)         White Pine, Mixed White Pine and Red Pir<br>Basswood, etc)         White Pine, Mixed White Pine and Red Pir<br>Basswood, etc)         White Pine, Mixed White Pine and Red Pir<br>Basswood, etc)         White Pine, Mixed White Pine and Red Pir<br>Basswood, etc)         White Pine, Mixed White Pine and Red Pir<br>Basswood, etc)         White Pine, Mixed White Pine and Red Pir<br>Basswood, etc)         White Pine, Mixed White Pine and Red Pir<br>Basswood, etc)         White Pine, Mixed White Pine and Red Pir<br>Basswood, etc)         White Pine, Mixed White Pine and Red Pir<br>Basswood, etc)         White Pine, Mixed White Pine and Red Pir<br>Basswood, etc)         White Pine, Mixed Hardwood and Pine (Maple, White F<br>Basswod, etc)         White Pine,   |  | 166,570                      | 67,950                        | 98,620                       | 59%                                |
| Circ39 = 6.           Circ39 = 8. Conifer Bogs and Swamps           2 habitats           Circ39 = 1.4. Wet Prairie           Circ39 = 5. Circ39 = 90. Lakes           2 habitats           Dendroica caerulescens           4 habitats           Aspen-Birch (trending to Conifers)           Big Woods - Hardwoods (oak, maple, bass<br>hickory)           Mixed Hardwood and Pine (Maple, White F<br>Basswood, etc)           White Pine, Mixed White Pine and Red Pir<br>White Pine, Mixed White Pine and Red Pir<br>Basswood, etc)           Dendroica tigrina         3 habitats           Circ39 = 8. Conifer Bogs and Swamps           Mixed Hardwood and Pine (Maple, White F<br>Basswood, etc)           White Pine, Mixed White Pine and Red Pir<br>White Pine, Mixed White Pine and Red Pir<br>Basswood, etc)           Dendroica tigrina         3 habitats           Circ39 = 8. Conifer Bogs and Swamps           Mixed Hardwood and Pine (Maple, White F<br>Basswood, etc)           White Pine, Mixed White Pine and Red Pir<br>Basswood, etc)           White Pine, Mixed White Pine and Red Pir<br>Basswood, etc)           White Pine, Mixed White Pine and Red Pir<br>Circ39 = 1-4. Wet Prairie<br>Circ39 = 6<br>Jack Pine Barrens and Openings<br>No Similar Presettlement Cover Class           Dolichonyx oryzivorus         4 habitats           Circ39 = 6         Jack Pine Barrens and Openings<br>No Similar Presettlement Cover Class   | 3 habitats   | 348,546                      | 194,594                       | 153,952                      | 44%                                |
| Circ39 = 8, Conifer Bogs and Swamps           Cygnus buccinator         2 habitats           Circ39 = 1-4, Wet Prairie         Circ39 = 5, Circ39 = 90, Lakes           Dendroica caerulescens         4 habitats           Aspen-Birch (trending to Conifers)         Big Woods - Hardwoods (oak, maple, bass hickory)           Mixed Hardwood and Pine (Maple, White Fine, Mixed White Pine, Mixed Hardwood and Pine (Maple, White Fine, Mixed White Pine and Red Pir           Dendroica castanea         3 habitats           Circ39 = 8, Conifer Bogs and Swamps           Mixed Hardwood and Pine (Maple, White Fine, Mixed White Pine and Red Pir           Dendroica castanea         3 habitats           Circ39 = 8, Conifer Bogs and Swamps           Mixed Hardwood and Pine (Maple, White Fine, Mixed White Pine and Red Pir           Dendroica tigrina         3 habitats           Circ39 = 8, Conifer Bogs and Swamps           Mixed Hardwood and Pine (Maple, White Fine, Mixed White Pine and Red Pir           Dendroica tigrina         3 habitats           Circ39 = 8, Conifer Bogs and Swamps           Mixed Hardwood and Pine (Maple, White Fine, Mixed White Pine and Red Pir           Delichonyx oryzivorus         4 habitats           Circ39 = 1-4, Wet Prairie         Circ39 = 1-4, Wet Prairie           Circ39 = 1-4, Wet Prairie         Circ39 = 1-4, Wet Prairie           Circ39 = 6 <td>Marsh<br/>Lowland Shrub</td> <td>23,657<br/>64,872</td> <td>6,731<br/>95,535</td> <td>16,926<br/>(30,663)</td> <td>72%</td>   | Marsh<br>Lowland Shrub                                     | 23,657<br>64,872             | 6,731<br>95,535               | 16,926<br>(30,663)           | 72%                                |
| Cygnus buccinator         2 habitats           Circ39 = 1-4, Wet Prairie         Circ39 = 5, Circ39 = 90, Lakes           Dendroica caerulescens         4 habitats           Aspen-Birch (trending to Conifers)         Big Woods - Hardwoods (oak, maple, bass hickory)           Mixed Hardwood and Pine (Maple, White File Basswood, etc)         White Pine, Mixed White Pine and Red Pir           Dendroica castanea         3 habitats         Circ39 = 8, Conifer Bogs and Swamps           Circ39 = 8, Conifer Bogs and Swamps         Circ39 = 8, Conifer Bogs and Swamps           Mixed Hardwood and Pine (Maple, White File, Mixed White Pine, Mixed White Pine and Red Pir         Basswood, etc)           White Pine, Mixed White Pine and Red Pir         Basswood, etc)           White Pine, Mixed White Pine and Red Pir         Basswood, etc)           White Pine, Mixed White Pine and Red Pir         Basswood, etc)           White Pine, Mixed White Pine and Red Pir         Basswood, etc)           Oblichonyx oryzivorus         4 habitats           Circ39 = 6, Conifer Bogs and Openings         Circ39 = 6, Conifer Bogs and Swamps           Olichonyx oryzivorus         4 habitats           Circ39 = 6, Jack Pine Barrens and Openings         No Similar Presettlement Cover Class           Mo Similar Presettlement Cover Class         5 habitats           Aspen-Birch (trending to Conifers)         Big Woods - Har   | Lowland Conifer Forest                                     | 260,017                      | 92,329                        | 167,689                      | 64%                                |
| Circ39 = 5, Circ39 = 90, Lakes         4 habitats         Aspen-Birch (trending to Conifers)         Big Woods - Hardwoods (oak, maple, bass<br>hickory)         Mixed Hardwood and Pine (Maple, White F<br>Basswood, etc)         White Pine, Mixed White Pine and Red Pir         Dendroica castanea         Circ39 = 8, Conifer Bogs and Swamps         Mixed Hardwood and Pine (Maple, White F<br>Basswood, etc)         White Pine, Mixed White Pine and Red Pir         Dendroica tigrina       3 habitats         Circ39 = 8, Conifer Bogs and Swamps         Mixed Hardwood and Pine (Maple, White F<br>Basswood, etc)         White Pine, Mixed White Pine and Red Pir         Dendroica tigrina       3 habitats         Circ39 = 8, Conifer Bogs and Swamps         Mixed Hardwood and Pine (Maple, White F<br>Basswood, etc)         White Pine, Mixed White Pine and Red Pir         Dolichonyx oryzivorus       4 habitats         Circ39 = 1-4, Wet Prairie         Circ39 = 6         Jack Pine Barrens and Openings         No Similar Presettlement Cover Class         S habitats         Sig Woods - Hardwoods (oak, maple, bass         Big Woods - Hardwoods (oak, maple, bass   | 2 habitats   | 75,950                       | 63,335                        | 12,616                       | 17%                                |
| Dendroica caerulescens         4 habitats           Aspen-Birch (trending to Conifers)         Big Woods - Hardwoods (oak, maple, bass hickory)           Mixed Hardwood and Pine (Maple, White Filesswood, etc)         White Pine, Mixed White Pine and Red Pir           Dendroica castanea         3 habitats         Circ39 = 8, Conifer Bogs and Swamps           Circ39 = 8, Conifer Bogs and Swamps         White Pine, Mixed White Pine and Red Pir           Dendroica tigrina         3 habitats           Circ39 = 8, Conifer Bogs and Swamps         Circ39 = 8, Conifer Bogs and Swamps           Mixed Hardwood and Pine (Maple, White Filesswood, etc)         White Pine, Mixed White Pine and Red Pir           Dendroica tigrina         3 habitats         Circ39 = 8, Conifer Bogs and Swamps           Circ39 = 8, Conifer Bogs and Swamps         Circ39 = 6, Conifer Bogs and Swamps           Dictonryx oryzivorus         4 habitats         Circ39 = 6, Conifer Bogs and Swamps           Dolichonyx oryzivorus         4 habitats         Circ39 = 6, Sonifer Bogs and Swamps           Dolichonyx oryzivorus         4 habitats         Circ39 = 6, Sonifer Bogs and Swamps           No Similar Presettlement Cover Class         No Similar Presettlement Cover Class           Filedonax minimus         5 habitats         Aspen-Birch (trending to Conifers)           Big Woods - Hardwoods (oak, maple, bass         Big Woods - Hardwoods (oak, maple,  | Marsh  | 23,657                       | 6,731                         | 16,926                       | 72%                                |
| Aspen-Birch (trending to Conifers)         Big Woods - Hardwoods (oak, maple, bass hickory)         Mixed Hardwood and Pine (Maple, White Flasswood, etc)         White Pine, Mixed White Pine and Red Pir         Basswood, etc)         White Pine, Mixed White Pine and Red Pir         Circ39 = 8, Conifer Bogs and Swamps         Mixed Hardwood and Pine (Maple, White Flasswood, etc)         White Pine, Mixed White Pine and Red Pir         Dendroica tigrina       3 habitats         Circ39 = 8, Conifer Bogs and Swamps         Mixed Hardwood and Pine (Maple, White Flasswood, etc)         White Pine, Mixed White Pine and Red Pir         Dendroica tigrina       3 habitats         Circ39 = 6, Conifer Bogs and Swamps         Mixed Hardwood and Pine (Maple, White Flasswood, etc)         White Pine, Mixed White Pine and Red Pir         A habitats         Circ39 = 1-4, Wet Prairie         Circ39 = 6         Jack Pine Barrens and Openings         No Similar Presettlement Cover Class         Empidonax minimus       5 habitats         Aspen-Birch (trending to Conifers)         Big Woods - Hardwoods (oak, maple, bass  | Aquatic  | 52,293                       | 56,604                        | (4,311)                      | (8%)                               |
| Big Woods - Hardwoods (oak, maple, bass<br>hickory)         Mixed Hardwood and Pine (Maple, White F<br>Basswood, etc)         White Pine, Mixed White Pine and Red Pir         Dendroica castanea       3 habitats         Circ39 = 8, Conifer Bogs and Swamps<br>Mixed Hardwood and Pine (Maple, White F<br>Basswood, etc)         White Pine, Mixed White Pine and Red Pir         Dendroica tigrina       3 habitats         Circ39 = 8, Conifer Bogs and Swamps         Mixed Hardwood and Pine (Maple, White F<br>Basswood, etc)         White Pine, Mixed White Pine and Red Pir         Dendroica tigrina       3 habitats         Circ39 = 8, Conifer Bogs and Swamps         Mixed Hardwood and Pine (Maple, White F<br>Basswood, etc)         White Pine, Mixed White Pine and Red Pir         Dolichonyx oryzivorus       4 habitats         Circ39 = 1-4, Wet Prairie         Circ39 = 6         Jack Pine Barrens and Openings<br>No Similar Presettlement Cover Class         Finpidonax minimus       5 habitats         Aspen-Birch (trending to Conifers)<br>Big Woods - Hardwoods (oak, maple, bass  | 4 habitats<br>Aspen/White Birch                            | 506,651<br>261,391           | 374,321<br>277,692            | 132,330<br>(16,300)          | 26%<br>(6%)                        |
| hickory)           Mixed Hardwood and Pine (Maple, White Files Basswood, etc)           White Pine, Mixed White Pine and Red Pir           Dendroica castanea         3 habitats           Circ39 = 8, Conifer Bogs and Swamps           Mixed Hardwood and Pine (Maple, White Files Basswood, etc)           White Pine, Mixed White Pine and Red Pir           Dendroica tigrina         3 habitats           Circ39 = 8, Conifer Bogs and Swamps           Mixed Hardwood and Pine (Maple, White Files Mixed White Pine, Mixed White Pine and Red Pir           Dolichonyx oryzivorus         4 habitats           Circ39 = 1-4, Wet Prairie         Circ39 = 6, Conifer Bogs and Openings           Jack Pine Barrens and Openings         Jack Pine Barrens and Openings           No Similar Presettlement Cover Class         5 habitats           Empidonax minimus         5 habitats           Big Woods - Hardwoods (oak, maple, bass   |  | 18,830                       | 23,387                        | (4,557)                      | (24%)                              |
| Basswood, etc)           White Pine, Mixed White Pine and Red Pir           Opendroica castanea         3 habitats           Circ33 = 8, Conifer Bogs and Swamps           Mixed Hardwood and Pine (Maple, White Pine<br>Basswood, etc)           White Pine, Mixed White Pine and Red Pir           Opendroica tigrina         3 habitats           Circ39 = 8, Conifer Bogs and Swamps           Mixed Hardwood and Pine (Maple, White Pine<br>Basswood, etc)           White Pine, Mixed White Pine and Red Pir           Dolichonyx oryzivorus         4 habitats           Circ39 = 1-4, Wet Prairie           Circ39 = 1-4, Wet Prairie           Circ39 = 1-4, Wet Prairie           Circ39 = 6           Jack Pine Barrens and Openings           No Similar Presettlement Cover Class           Shabitats           Aspen-Birch (trending to Conifers)<br>Big Woods - Hardwoods (oak, maple, bass   |  | 59,860                       | 5,293                         | 54,567                       | 91%                                |
| Dendroica castanea         3 habitats           Circ39 = 8, Conifer Bogs and Swamps           Mixed Hardwood and Pine (Maple, White Flasswood, etc)           White Pine, Mixed White Pine and Red Pir           3 habitats           Circ39 = 8, Conifer Bogs and Swamps           Mixed Hardwood and Pine (Maple, White Fine, Mixed White Pine, Mixed White Pine, Mixed Habitats           Circ39 = 1.4, Wet Prairie           Circ39 = 6           Jack Pine Barrens and Openings           No Similar Presettlement Cover Class           Shabitats           Sig Woods - Hardwoods (oak, maple, bass           Big Woods - Hardwoods (oak, maple, bass  |  |                              |                               |                              |                                    |
| Circ39 = 8, Conifer Bogs and Swamps           Mixed Hardwood and Pine (Maple, White F           Basswood, etc)           White Pine, Mixed Hardwood and Pine (Maple, White F           Basswood, etc)           White Pine, Mixed White Pine and Red Pir           Basswood, etc)           White Pine, Mixed White Pine and Red Pir           Dolichonyx oryzivorus         4 habitats           Circ39 = 1-4, Wet Prairie           Circ39 = 6           Jack Pine Barrens and Openings           No Similar Presettlement Cover Class           Shabitats           Sig Woods - Hardwoods (oak, maple, bass   |  | 166,570                      | 67,950                        | 98,620                       | 59%                                |
| Mixed Hardwood and Pine (Maple, White F<br>Basswood, etc)<br>White Pine, Mixed White Pine and Red Pir<br>3 habitats<br>Circ39 = 8, Conifer Bogs and Swamps<br>Mixed Hardwood and Pine (Maple, White F<br>Basswood, etc)<br>White Pine, Mixed White Pine and Red Pir<br>4 habitats<br>Circ39 = 6<br>Jack Pine Barrens and Openings<br>Jack Pine Barrens and Openings<br>No Similar Presettlement Cover Class<br>fnabitats<br>Sapen-Birch (trending to Conifers)<br>Big Woods - Hardwoods (oak, maple, bass  | 3 habitats   | 486,446<br>260,017           | 165,571                       | 320,876<br>167,689           | 66%                                |
| Basswood, etc)           White Pine, Mixed White Pine and Red Pir           3 habitats           Circ39 = 8, Conifer Bogs and Swamps           Mixed Hardwood and Pine (Maple, White Fiberswood, etc)           White Pine, Mixed White Pine and Red Pir           Circ39 = 14, Wet Prairie           Circ39 = 6           Jack Pine Barrens and Openings           No Similar Presettlement Cover Class           S habitats           Simular Presettlement Cover Class           Big Woods - Hardwoods (oak, maple, bass  | Lowland Conifer Forest<br>ne, Upland Conifer-Deciduous mix | 260,017<br>59,860            | 92,329<br>5,293               | 167,689<br>54,567            | 64%<br>91%                         |
| White Pine, Mixed White Pine and Red Pir           3 habitats           Circ39 = 8, Conifer Bogs and Swamps           Mixed Hardwood and Pine (Maple, White F<br>Basswood, etc)           White Pine, Mixed White Pine and Red Pir           Dolichonyx oryzivorus         4 habitats           Circ39 = 6         Circ39 = 6           Jack Pine Barrens and Openings<br>No Similar Presettlement Cover Class           Empidonax minimus         5 habitats           Sig Woods - Hardwoods (oak, maple, bass<br>Big Woods - Hardwoods (oak, maple, bass   |  | 20,000                       | 5,200                         | 2.,007                       | 0.70                               |
| Circ39 = 8, Conifer Bogs and Swamps           Mixed Hardwood and Pine (Maple, White F           Basswood, etc)           White Pine, Mixed White Pine and Red Pir <b>4 habitats</b> Circ39 = 1-4, Wet Prairie           Circ39 = 6           Jack Pine Barrens and Openings           No Similar Presettlement Cover Class <b>5 habitats</b> Sigen-Birch (trending to Conifers)           Big Woods - Hardwoods (oak, maple, bass  |  | 166,570                      | 67,950                        | 98,620                       | 59%                                |
| Mixed Hardwood and Pine (Maple, White Flasswood, etc)           White Pine, Mixed White Pine and Red Pin           Dolichonyx oryzivorus         4 habitats           Circ39 = 1-4, Wet Prairie           Circ39 = 6         Jack Pine Barrens and Openings           No Similar Presettlement Cover Class           Fmpidonax minimus         5 habitats           Sig Woods - Hardwoods (oak, maple, bass  | 3 habitats   | 486,446                      | 165,571                       | 320,876                      | 66%                                |
| Basswood, etc)           White Pine, Mixed White Pine and Red Pin <b>Dolichonyx oryzivorus 4 habitats</b> Circ39 = 1-4, Wet Prairie         Circ39 = 6           Jack Pine Barrens and Openings         No Similar Presettlement Cover Class           Empidonax minimus <b>5 habitats</b> Big Woods - Hardwoods (oak, maple, bass         Big Woods - Hardwoods (oak, maple, bass   | Lowland Conifer Forest<br>ne, Upland Conifer-Deciduous mix | 260,017<br>59,860            | 92,329<br>5,293               | 167,689<br>54,567            | 64%<br>91%                         |
| White Pine, Mixed White Pine and Red Pir <b>Jolichonyx oryzivorus 4 habitats</b> Circ39 = 1-4, Wet Prairie         Circ39 = 6           Jack Pine Barrens and Openings         Jack Pine Barrens and Openings           No Similar Presettlement Cover Class         Shabitats           Empidonax minimus <b>5 habitats</b> Aspen-Birch (trending to Conifers)         Big Woods - Hardwoods (oak, maple, bass  |  | 39,000                       | 3,233                         | 34,307                       | 3170                               |
| Dolichonyx oryzivorus         4 habitats           Circ39 = 1-4, Wet Prairie         Circ39 = 6           Circ39 = 6         Jack Pine Barrens and Openings           No Similar Presettlement Cover Class         No Similar Presettlement Cover Class           Empidonax minimus         5 habitats           Aspen-Birch (trending to Conifers)         Big Woods - Hardwoods (oak, maple, bass  | Upland Conifer Forest, Pine                                | 166,570                      | 67,950                        | 98,620                       | 59%                                |
| Circ39 = 6<br>Jack Pine Barrens and Openings<br>No Similar Presettlement Cover Class<br><b>5 habitats</b><br>Aspen-Birch (trending to Conifers)<br>Big Woods - Hardwoods (oak, maple, bass   | 5 habitats   | 145,112                      | 290,570                       | (145,458)                    | (100%)                             |
| Jack Pine Barrens and Openings<br>No Similar Presettlement Cover Class<br>Empidonax minimus 5 habitats<br>Aspen-Birch (trending to Conifers)<br>Big Woods - Hardwoods (oak, maple, bass  | Marsh  | 23,657                       | 6,731                         | 16,926                       | 72%                                |
| No Similar Presettlement Cover Class     Shabitats     Aspen-Birch (trending to Conifers)     Big Woods - Hardwoods (oak, maple, bass  | Lowland Shrub<br>Upland Shrub                              | 64,872<br>56,583             | 95,535<br>101,459             | (30,663)<br>(44,876)         | (47%)<br>(79%)                     |
| Empidonax minimus 5 habitats<br>Aspen-Birch (trending to Conifers)<br>Big Woods - Hardwoods (oak, maple, bass  | Cropland   | 0                            | 21,914                        | (21,914)                     | (13%)                              |
| Aspen-Birch (trending to Conifers)<br>Big Woods - Hardwoods (oak, maple, base  | Grassland  | 0                            | 64,931                        | (64,931)                     |                                    |
| Big Woods - Hardwoods (oak, maple, base  | 5 habitats   | 545,756                      | 391,972                       | 153,784                      | 28%                                |
|  | Aspen/White Birch  | 261,391                      | 277,692                       | (16,300)                     | (6%)                               |
| Later A State Stat   | vood, Upland Deciduous Forest                              | 18,830                       | 23,387                        | (4,557)                      | (24%)                              |
| hickory)<br>Circ39 = 7, River Bottom Forest  | Lowland Conifer-Deciduous mix, Lowland Deciduous           | 39,105                       | 17,651                        | 21,454                       | 55%                                |
| Mixed Hardwood and Pine (Maple, White F  | Forest<br>ne, Upland Conifer-Deciduous mix                 | 59,860                       | 5,293                         | 54,567                       | 91%                                |
| Basswood, etc)<br>White Pine, Mixed White Pine and Red Pin   | Upland Conifer Forest, Pine                                | 166,570                      | 67,950                        | 98,620                       | 59%                                |

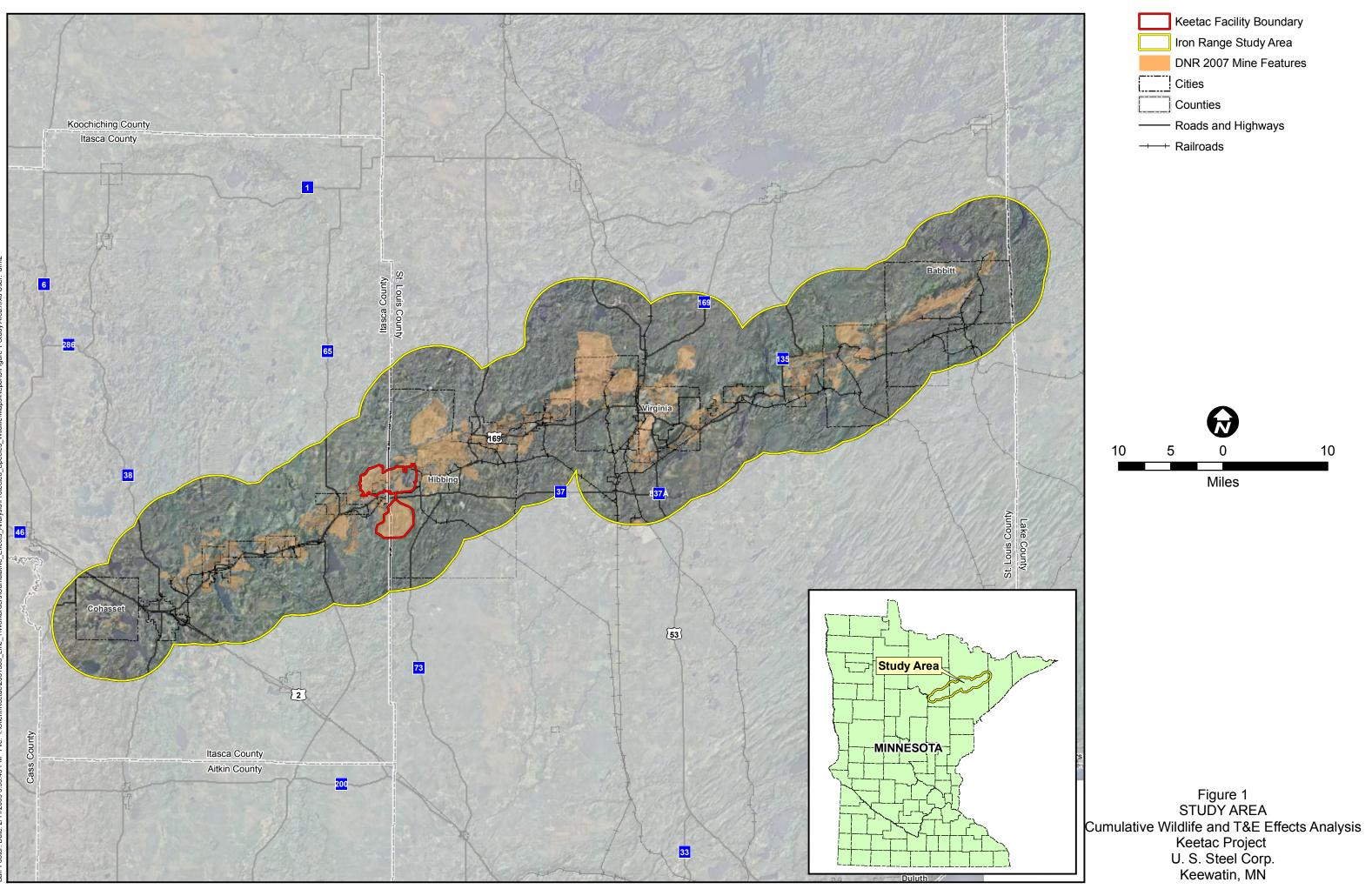
|  |   |  | Pre-<br>development        | Current<br>Condition | Acres Lost   | Percent lost<br>(Percent |
|--|---|--|----------------------------|----------------------|--|--------------------------|
| Species Scientific Name                  | Predevelopment Landcover                                      | Current Conditions Landcover                               | Acres                      | Acres                | (acres gained)   | gained)                  |
| Euphagus carolinus                       | 1 habitat   | 1 habitat  | 64,872                     | 95,535               | (30,663)   | (47%)                    |
|  | Circ39 = 6  | Lowland Shrub  | 64,872                     | 95,535               | (30,663)   | (47%)                    |
| Falcipennis canadensis                   | 5 habitats  | 5 habitats   | 607,901                    | 362,565              | 245,336  | 40%                      |
|  | Circ39 = 6  | Lowland Shrub  | 64,872                     | 95,535               | (30,663)   | (47%)                    |
|  | Circ39 = 8, Conifer Bogs and Swamps                           | Lowland Conifer Forest                                     | 260,017                    | 92,329               | 167,689  | 64%                      |
|  | Jack Pine Barrens and Openings                                | Upland Shrub   | 56,583                     | 101,459              | (44,876)   | (79%)                    |
|  | Mixed Hardwood and Pine (Maple, White Pine,<br>Basswood, etc) | Upland Conifer-Deciduous mix                               | 59,860                     | 5,293                | 54,567   | 91%                      |
| Falco peregrinus                         | White Pine, Mixed White Pine and Red Pine<br>6 habitats       | Upland Conifer Forest, Pine<br>7 habitats                  | 166,570<br>457,422         | 67,950<br>580,117    | 98,620<br>(122,694)  | 59%<br>(27%)             |
|  | Circ39 = 1-4, Wet Prairie                                     | Marsh  | 23,657                     | 6,731                |  | 72%                      |
|  | Circ39 = 5, Circ39 = 90, Lakes                                | Aquatic  | 52,293                     | 56,604               |  | (8%)                     |
|  | Circ39 = 6  | Lowland Shrub  | 64,872                     | 95,535               |  | (47%)                    |
|  | Circ39 = 8, Conifer Bogs and Swamps                           | Lowland Conifer Forest                                     | 260,017                    | 92,329               | 167,689  | 64%                      |
|  | Jack Pine Barrens and Openings                                | Upland Shrub   | 56,583                     | 101,459              | (44,876)   | (79%)                    |
|  | No Similar Presettlement Cover Class                          | Developed  | 0                          | 162,528              | (162,528)  | <b>X X</b>               |
|  |   | Grassland  | 0                          | 64,931               | (64,931)   |                          |
| Gavia immer                              | 1 habitat   | 1 habitat  | 52,293                     | 56,604               | (4,311)  | (8%)                     |
|  | Circ39 = 5, Circ39 = 90, Lakes                                | Aquatic  | 52,293                     | 56,604               | (4,311)  | (8%)                     |
| Haliaeetus leucocephalus                 | 7 habitats  | 7 habitats   | 654,632                    | 550,035              | 104,597  | 16%                      |
|  | Aspen-Birch (trending to Conifers)                            | Aspen/White Birch  | 261,391                    | 277,692              | (16,300)   | (6%)                     |
|  | Big Woods - Hardwoods (oak, maple, basswood,                  | Upland Deciduous Forest                                    | 18,830                     | 23,387               | (4,557)  | (24%)                    |
|  | hickory)  |  |                            |                      |  |                          |
|  | Circ39 = 5, Circ39 = 90, Lakes                                | Aquatic  | 52,293                     | 56,604               | (4,311)  | (8%)                     |
|  | Circ39 = 7, River Bottom Forest                               | Lowland Conifer-Deciduous mix, Lowland Deciduous<br>Forest | 39,105                     | 17,651               | 21,454   | 55%                      |
|  | Jack Pine Barrens and Openings                                | Upland Shrub   | 56,583                     | 101,459              | (44,876)   | (79%)                    |
|  | Mixed Hardwood and Pine (Maple, White Pine,                   | Upland Conifer-Deciduous mix                               | 59,860                     | 5,293                |  | 91%                      |
|  | Basswood, etc)  |  |                            | ., .=                |  |                          |
|  | White Pine, Mixed White Pine and Red Pine                     | Upland Conifer Forest, Pine                                | 166,570                    | 67,950               | 98,620   | 59%                      |
| Hylocichla mustelina                     | 4 habitats  | 4 habitats   | 506,651                    | 374,321              | 132,330  | 26%                      |
|  | Aspen-Birch (trending to Conifers)                            | Aspen/White Birch  | 261,391                    | 277,692              |  | (6%)                     |
|  | Big Woods - Hardwoods (oak, maple, basswood,                  | Upland Deciduous Forest                                    | 18,830                     | 23,387               |  | (24%)                    |
|  | hickory)<br>Mixed Hardwood and Pine (Maple, White Pine,       | Upland Conifer-Deciduous mix                               | 59,860                     | 5,293                |  | 91%                      |
|  | Basswood, etc)  |  |                            |                      |  |                          |
| xobrychus exilis                         | White Pine, Mixed White Pine and Red Pine 3 habitats          | Upland Conifer Forest, Pine                                | 166,570                    | 67,950               |  | 59%                      |
| xobrycnus exilis                         | Circ39 = 1-4. Wet Prairie                                     | 3 habitats   | 140,822                    | 158,869              |  | (13%)                    |
|  |   | Marsh  | 23,657                     | 6,731                |  | 72%                      |
|  | Circ39 = 5, Circ39 = 90, Lakes                                | Aquatic  | 52,293<br>64,872           | 56,604               | (162,528)<br>(64,931)<br>(4,311)<br>(4,311)<br>104,597<br>(16,300)<br>(4,557)<br>(4,557)<br>(4,311)<br>21,454<br>(44,876)<br>54,567<br>98,620<br>(16,300)<br>(4,557)<br>54,567<br>98,620<br>(18,047)<br>16,926<br>(4,311)<br>(30,663)<br>16,926<br>(48,005)<br>16,926<br>(48,005)<br>16,926<br>(48,005)<br>16,926<br>(48,005)<br>16,926<br>(48,005)<br>16,926<br>(48,005)<br>16,926<br>(48,005)<br>16,926<br>(48,005)<br>16,926<br>(48,005)<br>16,926<br>(48,005)<br>(16,300)<br>(4,557)<br>21,454<br>(44,876)<br>54,567   | (8%)                     |
| Limnodromus griseus                      | Circ39 = 6<br>1 habitat                                       | Lowland Shrub<br>1 habitat                                 | 23,657                     | 95,535<br>6,731      |  | (47%)<br>72%             |
| Linnoaromus griseus                      |   | Marsh  | 23,657                     | 6,731                |  | 72%                      |
| Limosa fedoa                             | Circ39 = 1-4, Wet Prairie<br>2 habitats                       | 2 habitats   | 23,657                     | 71,662               |  | (203%)                   |
| Liniosa leuda                            | Circ39 = 1-4, Wet Prairie                                     | Marsh  | 23,657                     | 6,731                |  | 72%                      |
|  | No Similar Presettlement Cover Class                          | Grassland  | 0                          | 64,931               |  | 1270                     |
| Limosa haemastica                        | 1 habitat   | 1 habitat  | 23,657                     | 6,731                |  | 72%                      |
| Linesu nacinastica                       | Circ39 = 1-4, Wet Prairie                                     | Marsh  | 23,657                     | 6,731                |  | 72%                      |
| Melanerpes erythrocephalus               | 6 habitats  | 8 habitats   | 435,769                    | 674,855              |  | (55%)                    |
| inclainer pee er y in eeep nalae         | Aspen-Birch (trending to Conifers)                            | Aspen/White Birch  | 261,391                    | 277,692              |  | (6%)                     |
|  | Big Woods - Hardwoods (oak, maple, basswood,                  | Upland Deciduous Forest                                    | 18,830                     | 23,387               |  | (24%)                    |
|  | hickory)<br>Circ39 = 7, River Bottom Forest                   | Lowland Conifer-Deciduous mix, Lowland Deciduous           | 39,105                     | 17,651               |  | 55%                      |
|  |   | Forest   |                            |                      |  |                          |
|  | Jack Pine Barrens and Openings                                | Upland Shrub   | 56,583                     | 101,459              |  | (79%)                    |
|  | Mixed Hardwood and Pine (Maple, White Pine,                   | Upland Conifer-Deciduous mix                               | 59,860                     | 5,293                | 54,567   | 91%                      |
|  | Basswood, etc)  | Overland   | 0                          | 01.014               | (01.01.1)  |                          |
|  | No Similar Presettlement Cover Class                          | Cropland   | 0                          | 21,914               |  |                          |
|  |   | Developed  | 0                          | 162,528<br>64,931    |  |                          |
| Melospiza georgiana                      | 3 habitate  | Grassland<br>3 habitate                                    |                            |                      |  | 44%                      |
| neiospiza geoi giàlia                    | 3 habitats  | 3 habitats   | 348,546                    | 194,594<br>6 721     |  | 44%<br>72%               |
|  | Circ39 = 1-4, Wet Prairie<br>Circ39 = 6                       | Marsh<br>Lowland Shrub                                     | 23,657<br>64,872           | 6,731<br>95,535      |  | (47%)                    |
|  | Circ39 = 6<br>Circ39 = 8, Conifer Bogs and Swamps             | Lowland Conifer Forest                                     | 260,017                    | 95,535               |  | (47/0)                   |
| Dporornis agilis                         | 3 habitats  | 3 habitats   | 486,446                    | 165,571              |  | 66%                      |
|  | Circ39 = 8, Conifer Bogs and Swamps                           | Lowland Conifer Forest                                     | 260,017                    | 92,329               |  | 64%                      |
|  | Mixed Hardwood and Pine (Maple, White Pine,                   | Upland Conifer-Deciduous mix                               | 59,860                     | 5,293                |  | 91%                      |
|  | Basswood, etc)  |  | 20,000                     | 3,200                | ,,   | 0.70                     |
|  | White Pine, Mixed White Pine and Red Pine                     | Upland Conifer Forest, Pine                                | 166,570                    | 67,950               | 98,620   | 59%                      |
| Phalaropus tricolor                      | 2 habitats  | 2 habitats   | 75,950                     | 63,335               | 12,616   | 17%                      |
| •  | Circ39 = 1-4, Wet Prairie                                     | Marsh  | 23,657                     | 6,731                | 16,926   | 72%                      |
|  | Circ39 = 5, Circ39 = 90, Lakes                                | Aquatic  | 52,293                     | 56,604               | (18,047)<br>16,926<br>16,926<br>16,926<br>16,926<br>16,926<br>16,926<br>16,926<br>16,926<br>16,926<br>16,926<br>16,926<br>16,926<br>(239,086)<br>(16,301)<br>(4,557)<br>(4,557)<br>(4,557)<br>(4,876)<br>54,567<br>(21,914)<br>(162,528)<br>(64,931)<br>153,952<br>(30,663)<br>167,689<br>54,567<br>98,620<br>16,689<br>167,689<br>54,567<br>98,620<br>12,616<br>16,926<br>16,926<br>16,926<br>16,926<br>16,926<br>16,926<br>16,926<br>16,926<br>16,926<br>16,926<br>16,926<br>16,926<br>16,926<br>16,926<br>16,926<br>16,926<br>16,926<br>16,926<br>16,926<br>16,926<br>16,926<br>16,926<br>16,926<br>16,926<br>16,926<br>16,926<br>16,926<br>16,926<br>16,926<br>16,926<br>16,926<br>16,926<br>16,926<br>16,926<br>16,926<br>16,926<br>16,926<br>16,926<br>16,926<br>16,926<br>16,926<br>16,926<br>16,926<br>16,926<br>16,926<br>16,926<br>16,926<br>16,926<br>16,926<br>16,926<br>16,926<br>16,926<br>16,926<br>16,926<br>16,926<br>16,926<br>16,926<br>16,926<br>16,926<br>16,926<br>16,926<br>16,926<br>16,926<br>16,926<br>16,926<br>16,926<br>16,926<br>16,926<br>16,926<br>16,926<br>16,926<br>16,926<br>16,926<br>16,926<br>16,926<br>16,926<br>16,931<br>16,926<br>16,926<br>16,926<br>16,926<br>16,926<br>16,926<br>16,926<br>16,926<br>16,926<br>16,926<br>16,926<br>16,926<br>16,926<br>16,926<br>16,926<br>16,926<br>16,926<br>16,926<br>16,926<br>16,926<br>16,926<br>16,926<br>16,926<br>16,926<br>16,926<br>16,926<br>16,926<br>16,926<br>16,926<br>16,926<br>16,926<br>16,926<br>16,926<br>16,926<br>16,926<br>16,926<br>16,926<br>16,926<br>16,926<br>16,926<br>16,926<br>16,926<br>16,926<br>16,926<br>16,926<br>16,926<br>16,926<br>16,926<br>16,926<br>16,926<br>16,926<br>16,926<br>16,926<br>16,926<br>16,926<br>16,926<br>16,926<br>16,926<br>16,926<br>16,926<br>16,926<br>16,926<br>16,926<br>16,926<br>16,926<br>16,926<br>16,926<br>16,926<br>16,926<br>16,926<br>16,926<br>16,926<br>16,926<br>16,926<br>16,926<br>16,926<br>16,926<br>16,926<br>16,926<br>16,926<br>16,926<br>16,926<br>16,926<br>16,926<br>16,926<br>16,926<br>16,926<br>16,926<br>16,926<br>16,926<br>16,926<br>16,926<br>16,926<br>16,926<br>16,926<br>16,926<br>16,926<br>16,926<br>16,926<br>16,926<br>16,926<br>16,926<br>16,926<br>16,926<br>16,930<br>16,930<br>16,926<br>16,926<br>16,926<br>16,926<br>16,926<br>16,926<br>16,930<br>16,930<br>16,930<br>16,930<br>16,930<br>16,930<br>16,930<br>16,930<br>16,930<br>16,930<br>16,930<br>16,930<br>16,930<br>16,930<br>16,930<br>16,930<br>16,930<br>16,930<br>16,930<br>16,930<br>16,930<br>16,930<br>16,930<br>16,930<br>16,930<br>16,930<br>16,930<br>16,930<br>16,930<br>16,930<br>16,930  | (8%)                     |
| Pheucticus Iudovicianus                  | 5 habitats  | 5 habitats   | 545,756                    | 391,972              | 54,567<br>98,620<br>(18,047)<br>16,926<br>(4,311)<br>(30,663)<br>16,926<br>16,926<br>(44,005)<br>16,926<br>(44,005)<br>16,926<br>(64,931)<br>16,926<br>(16,300)<br>(4,557)<br>21,454<br>(44,876)<br>54,567<br>(21,914)<br>(162,528)<br>(64,931)<br>(162,528)<br>(64,931)<br>16,926<br>16,926<br>16,926<br>(21,914)<br>(162,528)<br>(64,931)<br>16,926<br>16,926<br>16,926<br>16,926<br>(21,914)<br>(162,528)<br>(64,931)<br>16,926<br>16,926<br>16,926<br>16,926<br>(4,315)<br>16,926<br>16,926<br>16,926<br>16,926<br>16,926<br>16,926<br>16,926<br>16,926<br>16,926<br>16,926<br>16,926<br>16,926<br>16,926<br>16,926<br>16,926<br>16,926<br>16,926<br>16,926<br>16,926<br>16,926<br>16,926<br>16,926<br>16,926<br>16,926<br>16,926<br>16,926<br>16,926<br>16,926<br>16,926<br>16,926<br>16,926<br>16,926<br>16,926<br>16,926<br>16,926<br>16,926<br>16,926<br>16,926<br>16,926<br>16,926<br>16,926<br>16,926<br>16,926<br>16,926<br>16,926<br>16,926<br>16,926<br>16,926<br>16,926<br>16,926<br>16,926<br>16,926<br>16,926<br>16,926<br>16,926<br>16,926<br>16,926<br>16,926<br>16,926<br>16,926<br>16,926<br>16,926<br>16,926<br>16,926<br>16,926<br>16,926<br>16,926<br>16,926<br>16,926<br>16,926<br>16,926<br>16,926<br>16,926<br>16,926<br>16,926<br>16,926<br>16,926<br>16,926<br>16,926<br>16,926<br>16,926<br>16,926<br>16,926<br>16,926<br>16,926<br>16,926<br>16,926<br>16,926<br>16,927<br>16,927<br>16,927<br>16,927<br>16,927<br>16,926<br>16,926<br>16,926<br>16,926<br>16,927<br>16,927<br>16,927<br>16,927<br>16,927<br>16,927<br>16,927<br>16,927<br>16,927<br>16,927<br>16,927<br>16,927<br>16,927<br>16,927<br>16,927<br>16,927<br>16,927<br>16,927<br>16,927<br>16,927<br>16,927<br>16,927<br>16,927<br>16,927<br>16,927<br>16,927<br>16,927<br>16,927<br>16,927<br>16,927<br>16,927<br>16,927<br>16,927<br>16,927<br>16,927<br>16,927<br>16,927<br>16,927<br>16,927<br>16,927<br>16,927<br>16,927<br>16,927<br>16,927<br>16,927<br>16,927<br>16,927<br>16,927<br>16,927<br>16,927<br>16,927<br>16,927<br>16,927<br>16,927<br>16,927<br>16,927<br>16,927<br>16,927<br>16,927<br>16,927<br>16,927<br>16,927<br>16,927<br>16,927<br>16,927<br>16,927<br>16,927<br>16,927<br>16,927<br>16,927<br>16,927<br>16,927<br>16,927<br>16,927<br>16,927<br>16,927<br>16,927<br>16,927<br>16,927<br>16,927<br>16,927<br>16,927<br>16,927<br>16,927<br>16,927<br>16,927<br>16,927<br>16,927<br>16,927<br>16,927<br>16,927<br>16,927<br>16,927<br>16,927<br>16,927<br>16,927<br>16,927<br>16,927<br>16,927<br>16,927<br>16,927<br>16,927<br>16,927<br>16,927<br>16,927<br>16,927<br>16,927<br>16,927<br>16,927<br>16,927<br>16,927<br>16,   | 28%                      |
|  | Aspen-Birch (trending to Conifers)                            | Aspen/White Birch  | 261,391                    | 277,692              | (4,311)<br>21,454<br>(44,876)<br>54,567<br>98,620<br>132,330<br>(16,300)<br>(4,557)<br>54,567<br>98,620<br>98,620<br>(4,300)<br>(4,557)<br>16,926<br>(4,311)<br>16,926<br>(44,931)<br>16,926<br>(64,931)<br>16,926<br>(16,300)<br>(4,557)<br>21,454<br>(44,876)<br>54,567<br>(21,914)<br>(162,528)<br>(64,931)<br>16,926<br>(30,663)<br>16,768<br>(30,663)<br>16,768<br>(30,663)<br>16,768<br>(30,663)<br>16,768<br>(30,663)<br>16,768<br>(30,663)<br>16,768<br>(30,663)<br>16,768<br>(30,663)<br>16,768<br>(30,663)<br>16,768<br>(30,663)<br>16,768<br>(30,663)<br>16,768<br>(30,663)<br>16,768<br>(30,663)<br>16,768<br>(30,663)<br>16,768<br>(30,663)<br>16,768<br>(30,663)<br>16,768<br>(30,663)<br>16,768<br>(30,663)<br>16,768<br>(30,663)<br>16,768<br>(30,663)<br>16,768<br>(30,663)<br>16,768<br>(30,663)<br>16,768<br>(30,663)<br>16,768<br>(30,663)<br>16,768<br>(30,663)<br>16,768<br>(30,663)<br>16,768<br>(30,663)<br>16,768<br>(30,663)<br>16,768<br>(30,663)<br>16,768<br>(30,663)<br>16,768<br>(30,663)<br>16,768<br>(30,663)<br>16,768<br>(30,663)<br>16,768<br>(30,663)<br>16,768<br>(30,663)<br>16,768<br>(30,663)<br>16,768<br>(30,663)<br>16,768<br>(30,663)<br>16,768<br>(30,663)<br>16,768<br>(30,663)<br>16,768<br>(30,663)<br>16,768<br>(30,663)<br>16,768<br>(30,663)<br>16,768<br>(30,663)<br>16,768<br>(30,663)<br>16,768<br>(30,663)<br>16,768<br>(30,663)<br>16,768<br>(30,663)<br>16,768<br>(30,663)<br>16,768<br>(30,663)<br>16,768<br>(30,663)<br>16,768<br>(30,663)<br>16,768<br>(30,663)<br>16,768<br>(30,663)<br>16,768<br>(30,663)<br>16,768<br>(30,663)<br>16,768<br>(30,663)<br>16,768<br>(30,768)<br>(30,663)<br>16,768<br>(30,663)<br>16,768<br>(30,663)<br>16,768<br>(30,768)<br>(30,663)<br>16,768<br>(30,768)<br>(30,768)<br>(30,768)<br>(30,768)<br>(30,768)<br>(30,768)<br>(30,768)<br>(30,768)<br>(30,768)<br>(30,768)<br>(30,768)<br>(30,768)<br>(30,768)<br>(30,768)<br>(30,768)<br>(30,768)<br>(30,768)<br>(30,768)<br>(30,768)<br>(30,768)<br>(30,768)<br>(30,768)<br>(30,768)<br>(30,768)<br>(30,768)<br>(30,768)<br>(30,768)<br>(30,768)<br>(30,768)<br>(30,768)<br>(30,768)<br>(30,768)<br>(30,768)<br>(30,768)<br>(30,768)<br>(30,768)<br>(30,768)<br>(30,768)<br>(30,768)<br>(30,768)<br>(30,768)<br>(30,768)<br>(30,768)<br>(30,768)<br>(30,768)<br>(30,768)<br>(30,768)<br>(30,768)<br>(30,768)<br>(30,768)<br>(30,768)<br>(30,768)<br>(30,768)<br>(30,768)<br>(30,768)<br>(30,768)<br>(30,768)<br>(30,768)<br>(30,768)<br>(30,768)<br>(30,768)<br>(30,768)<br>(30,768)<br>(30,768)<br>(30,768)<br>(30,768)<br>(30,768)<br>(30,768)<br>(30,768)<br>(30,768)<br>(30,768)<br>(30,768)<br>(30,768)<br>(30,768)<br>(30,768)<br>(30,768)<br>(30,768)<br>(30,768)<br>(30,768)<br>(30,768)<br>(30,768)<br>(30,768)<br>(30,768)<br>(30,768)<br>(30,768)<br>(30,768)<br>(30,768)<br>(30,768)<br>(30,778)<br>(30,778)<br>(30,778)<br>(30, | (6%)                     |
|  | Big Woods - Hardwoods (oak, maple, basswood,                  | Upland Deciduous Forest                                    | 18,830                     | 23,387               |  | (24%)                    |
|  | hickory)<br>Circ39 = 7, River Bottom Forest                   | Lowland Conifer-Deciduous mix, Lowland Deciduous           | 39,105                     | 17,651               | 98.620<br>(122,694)<br>(16,926<br>(4,311)<br>(30,663)<br>(162,528)<br>(64,931)<br>(44,876)<br>(162,528)<br>(64,931)<br>(4,311)<br>(4,311)<br>(4,311)<br>(4,311)<br>(4,311)<br>(4,357)<br>(4,311)<br>(4,357)<br>(4,311)<br>(4,557)<br>(4,311)<br>(4,557)<br>(4,311)<br>(4,557)<br>(16,926)<br>(16,926)<br>(16,926)<br>(16,926)<br>(16,926)<br>(16,926)<br>(16,926)<br>(16,926)<br>(16,926)<br>(16,926)<br>(16,926)<br>(16,926)<br>(16,926)<br>(16,926)<br>(16,926)<br>(16,926)<br>(16,926)<br>(16,926)<br>(16,926)<br>(16,926)<br>(16,926)<br>(16,926)<br>(16,926)<br>(16,926)<br>(16,926)<br>(16,926)<br>(16,926)<br>(16,926)<br>(16,926)<br>(16,926)<br>(16,926)<br>(16,926)<br>(16,926)<br>(16,926)<br>(16,926)<br>(16,926)<br>(16,926)<br>(16,926)<br>(16,926)<br>(16,926)<br>(16,926)<br>(16,926)<br>(16,926)<br>(16,926)<br>(16,926)<br>(16,926)<br>(16,926)<br>(16,926)<br>(16,926)<br>(16,926)<br>(16,926)<br>(16,926)<br>(16,926)<br>(16,926)<br>(16,926)<br>(16,926)<br>(16,926)<br>(16,926)<br>(16,926)<br>(16,926)<br>(16,926)<br>(16,926)<br>(16,926)<br>(16,926)<br>(16,926)<br>(16,926)<br>(16,926)<br>(16,926)<br>(16,926)<br>(16,926)<br>(16,926)<br>(16,926)<br>(16,926)<br>(16,926)<br>(16,926)<br>(16,926)<br>(16,926)<br>(16,926)<br>(16,926)<br>(16,926)<br>(16,926)<br>(16,926)<br>(16,926)<br>(16,926)<br>(16,926)<br>(16,926)<br>(16,926)<br>(16,926)<br>(16,926)<br>(16,926)<br>(16,926)<br>(16,926)<br>(16,926)<br>(16,926)<br>(16,926)<br>(16,926)<br>(16,926)<br>(16,926)<br>(16,926)<br>(16,926)<br>(16,926)<br>(16,926)<br>(16,926)<br>(16,926)<br>(16,926)<br>(16,926)<br>(16,926)<br>(16,926)<br>(16,926)<br>(16,926)<br>(16,926)<br>(16,926)<br>(16,926)<br>(16,926)<br>(16,926)<br>(16,926)<br>(16,926)<br>(16,926)<br>(16,926)<br>(16,926)<br>(16,926)<br>(16,926)<br>(16,926)<br>(16,926)<br>(16,926)<br>(16,926)<br>(16,926)<br>(16,926)<br>(16,926)<br>(16,926)<br>(16,926)<br>(16,926)<br>(16,926)<br>(16,926)<br>(16,926)<br>(16,926)<br>(16,926)<br>(16,926)<br>(16,926)<br>(16,926)<br>(16,926)<br>(16,926)<br>(16,926)<br>(16,926)<br>(16,926)<br>(16,926)<br>(16,926)<br>(16,926)<br>(16,926)<br>(16,926)<br>(16,926)<br>(16,926)<br>(16,926)<br>(16,926)<br>(16,926)<br>(16,926)<br>(16,926)<br>(16,926)<br>(16,926)<br>(16,926)<br>(16,926)<br>(16,926)<br>(16,926)<br>(16,926)<br>(16,926)<br>(16,926)<br>(16,926)<br>(16,926)<br>(16,926)<br>(16,926)<br>(16,926)<br>(16,926)<br>(16,926)<br>(16,926)<br>(16,926)<br>(16,926)<br>(16,926)<br>(16,926)<br>(16,926)<br>(16,926)<br>(16,926)<br>(16,926)<br>(16,926)<br>(16,926)<br>(16,926)<br>(16,926)<br>(16,926)<br>(16,926)<br>(16,926)<br>(16,926)<br>(16,926)<br>(16,926)<br>(16,926)<br>(16,926)<br>(16,926)<br>(16,926)<br>(16,926)<br>(16,926)<br>(16,926)<br>(16,926)<br>(16,926)<br>(16,926)<br>(16,926)<br>(16,926)<br>(16,926)  | 55%                      |
|  | Mixed Hardwood and Pine (Maple, White Pine,                   | Forest   | 59,860                     | 5,293                |  | 91%                      |
|  | Basswood, etc)  | Upland Conifer-Deciduous mix                               |                            |                      |  |                          |
| Disaidas exetiens                        | White Pine, Mixed White Pine and Red Pine                     | Upland Conifer Forest, Pine                                | 166,570                    | 67,950               |  | 59%                      |
| Picoides arcticus                        | 4 habitats  | 4 habitats   | 543,029                    | 267,030              |  | 51%                      |
|  | Circ39 = 8, Conifer Bogs and Swamps                           | Lowland Conifer Forest                                     | 260,017                    | 92,329               |  | 64%                      |
|  | Jack Pine Barrens and Openings                                | Upland Shrub   | 56,583                     | 101,459              |  | (79%)                    |
|  | Mixed Hardwood and Pine (Maple, White Pine,<br>Basswood, etc) | Upland Conifer-Deciduous mix                               | 59,860                     | 5,293                | 54,567   | 91%                      |
|  | White Pine, Mixed White Pine and Red Pine                     | Upland Conifer Forest, Pine                                | 166,570                    | 67,950               | 98,620   | 59%                      |
|  |   |  |                            |                      |  | 72%                      |
| Pluvialis dominica                       | 1 habitat   | 1 habitat  | 23,657                     | 6,731                | 16,926   |                          |
| Pluvialis dominica                       |   | 1 habitat<br>Marsh   |                            | 6,731                | 16,926   | 72%                      |
|  | 1 habitat   |  | 23,657<br>23,657<br>75,950 |                      |  |                          |
| Pluvialis dominica<br>Podiceps grisegena | 1 habitat<br>Circ39 = 1-4, Wet Prairie                        | Marsh  | 23,657                     | 6,731                | 16,926   | 72%                      |

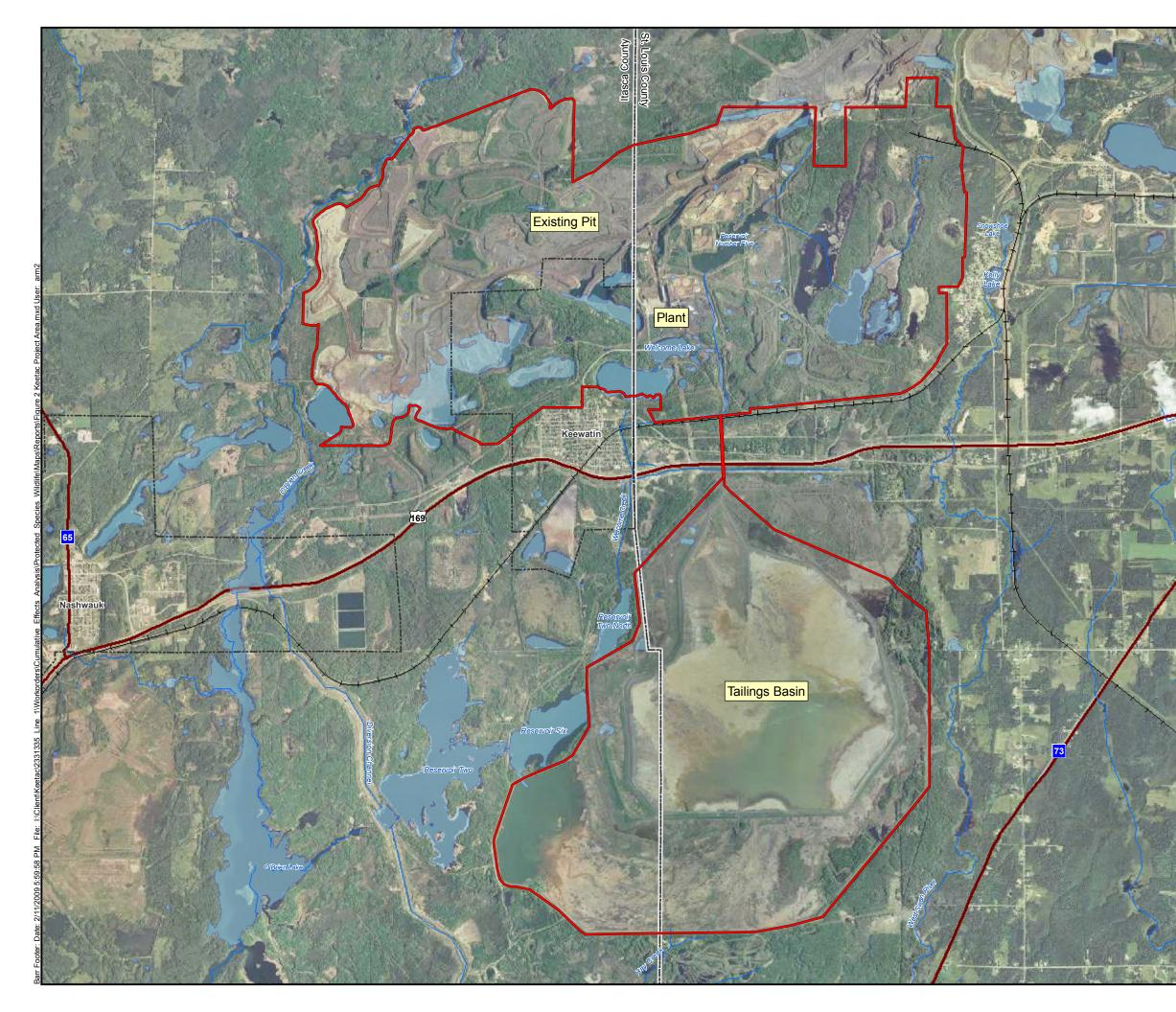
|   |  |  | Pre-   | Current  |  | Percent lost   |
|---|--|--|--|--|--|--|
| Species Scientific Name   | Predevelopment Landcover   | Current Conditions Landcover   | development<br>Acres   | Condition<br>Acres   |  | (Percent<br>gained)  |
| Poecile hudsonica   | 3 habitats   | 3 habitats   | 486,446  | 165,571  | 320,876  | 66%  |
|   | Circ39 = 8, Conifer Bogs and Swamps  | Lowland Conifer Forest   | 260,017  | 92,329   | 167,689  | 64%  |
|   | Mixed Hardwood and Pine (Maple, White Pine,<br>Basswood, etc)  | Upland Conifer-Deciduous mix   | 59,860   | 5,293  | 54,567   | 91%  |
|   | White Pine, Mixed White Pine and Red Pine  | Upland Conifer Forest, Pine  | 166,570  | 67,950   | 98,620   | 59%  |
| Rallus limicola   | 3 habitats   | 3 habitats   | 140,822  | 158,869  |  | (13%)  |
|   | <u>Circ39 = 1-4, Wet Prairie</u><br>Circ39 = 5, Circ39 = 90, Lakes   | Marsh<br>Aquatic   | 23,657<br>52,293   | 6,731<br>56,604  |  | 72%<br>(8%)  |
|   | Circ39 = 6   | Lowland Shrub  | 64,872   | 95,535   |  | (47%)  |
| Recurvirostra americana   | 1 habitat  | 1 habitat  | 23,657   | 6,731  | 16,926   | 72%  |
|   | Circ39 = 1-4, Wet Prairie  | Marsh  | 23,657   | 6,731  | 16,926   | 72%  |
| Scolopax minor  | 4 habitats   | 4 habitats   | 382,846  | 539,617  |  | (41%)  |
|   | Aspen-Birch (trending to Conifers)   | Aspen/White Birch  | 261,391  | 277,692  |  | (6%)   |
|   | Circ39 = 6<br>Jack Pine Barrens and Openings   | Lowland Shrub<br>Upland Shrub  | 64,872<br>56,583   | 95,535<br>101,459  |  | (47%)  |
|   | No Similar Presettlement Cover Class   | Grassland  | 0  | 64,931   |  | (1070)   |
| Seiurus aurocapillus  | 5 habitats   | 5 habitats   | 545,756  | 391,972  | 153,784  | 28%  |
|   | Aspen-Birch (trending to Conifers)   | Aspen/White Birch  | 261,391  | 277,692  | (16,300)   | (6%)   |
|   | Big Woods - Hardwoods (oak, maple, basswood,<br>hickory)   | Upland Deciduous Forest  | 18,830   | 23,387   | (4,557)  | (24%)  |
|   | Circ39 = 7, River Bottom Forest  | Lowland Conifer-Deciduous mix, Lowland Deciduous<br>Forest   | 39,105   | 17,651   | 21,454   | 55%  |
|   | Mixed Hardwood and Pine (Maple, White Pine,<br>Basswood, etc)  | Upland Conifer-Deciduous mix   | 59,860   | 5,293  | 54,567   | 91%  |
|   | White Pine, Mixed White Pine and Red Pine  | Upland Conifer Forest, Pine  | 166,570  | 67,950   | 98,620   | 59%  |
| Sphyrapicus varius  | 5 habitats   | 5 habitats   | 545,756  | 391,972  | 153,784  | 28%  |
|   | Aspen-Birch (trending to Conifers)   | Aspen/White Birch  | 261,391  | 277,692  | (16,300)   | (6%)   |
|   | Big Woods - Hardwoods (oak, maple, basswood,<br>hickory)   | Upland Deciduous Forest  | 18,830   | 23,387   | (4,557)  | (24%)  |
|   | Circ39 = 7, River Bottom Forest  | Lowland Conifer-Deciduous mix, Lowland Deciduous<br>Forest   | 39,105   | 17,651   | 21,454   | 55%  |
|   | Mixed Hardwood and Pine (Maple, White Pine, Basswood, etc)   | Upland Conifer-Deciduous mix   | 59,860   | 5,293  | 54,567   | 91%  |
|   | White Pine, Mixed White Pine and Red Pine  | Upland Conifer Forest, Pine  | 166,570  | 67,950   | 98.620   | 59%  |
| Stelgidopteryx serripennis  | 2 habitats   | 2 habitats   | 52,293   | 121,535  | (69,242)   | (132%)   |
|   | Circ39 = 5, Circ39 = 90, Lakes   | Aquatic  | 52,293   | 56,604   | (4,311)  | (8%)   |
|   | No Similar Presettlement Cover Class   | Grassland  | 0  | 64,931   | 54,567<br>98,620<br>(18,047)<br>16,926<br>(4,311)<br>(30,663)<br>16,926<br>16,926<br>16,926<br>16,926<br>16,926<br>16,926<br>16,926<br>16,926<br>16,926<br>16,926<br>16,926<br>16,300<br>(4,877)<br>21,454<br>54,567<br>98,620<br>98,620<br>153,784<br>(16,300)<br>(4,557)<br>21,454<br>54,567<br>98,620<br>153,784<br>(16,300)<br>(4,557)<br>21,454<br>54,567<br>98,620<br>169,242<br>(69,942)<br>(64,931)<br>12,616<br>16,926<br>16,926<br>16,926<br>16,926<br>16,926<br>16,926<br>16,926<br>16,926<br>16,926<br>16,926<br>16,926<br>16,926<br>16,926<br>16,926<br>16,926<br>16,926<br>16,926<br>16,926<br>16,926<br>16,926<br>16,926<br>16,926<br>16,926<br>16,926<br>16,926<br>16,926<br>16,926<br>16,926<br>16,926<br>16,926<br>16,926<br>16,926<br>16,926<br>16,926<br>16,926<br>16,926<br>16,926<br>16,926<br>16,926<br>16,926<br>16,926<br>16,926<br>16,926<br>16,926<br>16,926<br>16,926<br>16,926<br>16,926<br>16,926<br>16,926<br>16,926<br>16,926<br>16,926<br>16,926<br>16,926<br>16,926<br>16,926<br>16,926<br>16,926<br>16,926<br>16,926<br>16,926<br>16,926<br>16,926<br>16,926<br>16,926<br>16,926<br>16,926<br>16,926<br>16,926<br>16,926<br>16,926<br>16,926<br>16,926<br>16,926<br>16,926<br>16,926<br>16,926<br>16,926<br>16,926<br>16,926<br>16,926<br>16,926<br>16,926<br>16,926<br>16,926<br>16,926<br>16,926<br>16,926<br>16,926<br>16,926<br>16,926<br>16,926<br>16,926<br>16,926<br>16,926<br>16,926<br>16,926<br>16,926<br>16,926<br>16,926<br>16,926<br>16,926<br>16,926<br>16,926<br>16,926<br>16,926<br>16,926<br>16,926<br>16,926<br>16,926<br>16,926<br>16,926<br>16,926<br>16,926<br>16,926<br>16,926<br>16,926<br>16,926<br>16,926<br>16,926<br>16,926<br>16,926<br>16,926<br>16,926<br>16,926<br>16,926<br>16,926<br>16,926<br>16,926<br>16,926<br>16,926<br>16,926<br>16,926<br>16,926<br>16,926<br>16,926<br>16,926<br>16,926<br>16,926<br>16,926<br>16,926<br>16,926<br>16,926<br>16,926<br>16,926<br>16,926<br>16,926<br>16,926<br>16,926<br>16,926<br>16,926<br>16,926<br>16,926<br>16,926<br>16,926<br>16,926<br>16,926<br>16,926<br>16,926<br>16,926<br>16,926<br>16,926<br>16,926<br>16,926<br>16,926<br>16,926<br>16,926<br>16,926<br>16,926<br>16,926<br>16,926<br>16,926<br>16,926<br>16,926<br>16,926<br>16,926<br>16,926<br>16,926<br>16,926<br>16,926<br>16,926<br>16,926<br>16,926<br>16,926<br>16,926<br>16,926<br>16,926<br>16,926<br>16,926<br>16,926<br>16,926<br>16,926<br>16,926<br>16,926<br>16,926<br>16,926<br>16,926<br>16,926<br>16,926<br>16,926<br>16,926<br>16,926<br>16,926<br>16,926<br>16,926<br>16,926<br>16,926<br>16,926<br>16,926<br>16,926<br>16,926<br>16,926<br>16,926<br>16, |  |
| Sterna forsteri   | 2 habitats   | 2 habitats   | 75,950   | 63,335   | 167,689<br>54,567<br>98,620<br>(18,047)<br>16,926<br>(4,311)<br>(30,663)<br>16,926<br>16,926<br>16,926<br>16,926<br>16,926<br>16,926<br>16,927<br>(155,771)<br>(16,300)<br>(44,876)<br>(64,931)<br>(44,876)<br>(4,857)<br>21,454<br>54,567<br>98,620<br>153,784<br>(16,300)<br>(4,557)<br>21,454<br>54,567<br>98,620<br>153,784<br>(16,300)<br>(4,557)<br>21,454<br>54,567<br>98,620<br>153,784<br>(16,300)<br>(4,311)<br>(64,931)<br>12,616<br>16,926<br>(4,311)<br>(64,931)<br>(64,931)<br>(64,931)<br>(64,931)<br>(64,931)<br>(64,931)<br>(64,931)<br>(64,931)<br>(64,931)<br>(64,931)<br>(64,931)<br>(64,931)<br>(64,931)<br>(64,931)<br>(64,931)<br>(64,931)<br>(64,931)<br>(64,931)<br>(64,931)<br>(64,931)<br>(21,454<br>16,926<br>342,330<br>21,454<br>16,926<br>(249,374)<br>(21,914)<br>(145,458)<br>16,926<br>(30,663)<br>(44,876)<br>(52,914)<br>(21,914)<br>(21,914)<br>(21,914)<br>(21,914)<br>(21,914)<br>(21,914)<br>(21,914)<br>(21,914)<br>(21,914)<br>(21,914)<br>(21,914)<br>(21,914)<br>(21,914)<br>(21,914)<br>(21,914)<br>(21,914)<br>(21,914)<br>(21,914)<br>(21,914)<br>(21,914)<br>(21,914)<br>(21,914)<br>(21,914)<br>(21,914)<br>(21,914)<br>(21,914)<br>(21,914)<br>(21,914)<br>(21,914)<br>(21,914)<br>(21,914)<br>(21,914)<br>(21,914)<br>(21,914)<br>(21,914)<br>(21,914)<br>(21,914)<br>(21,914)<br>(21,914)<br>(21,914)<br>(21,914)<br>(21,914)<br>(21,914)<br>(21,914)<br>(21,914)<br>(21,914)<br>(21,914)<br>(21,914)<br>(21,914)<br>(21,914)<br>(21,914)<br>(21,914)<br>(21,914)<br>(21,914)<br>(21,914)<br>(21,914)<br>(21,914)<br>(21,914)<br>(21,914)<br>(21,914)<br>(21,914)<br>(21,914)<br>(21,914)<br>(21,914)<br>(21,914)<br>(21,914)<br>(21,914)<br>(21,914)<br>(21,914)<br>(21,914)<br>(21,914)<br>(21,914)<br>(21,914)<br>(21,914)<br>(21,914)<br>(21,914)<br>(21,914)<br>(21,914)<br>(21,914)<br>(21,914)<br>(21,914)<br>(21,914)<br>(21,914)<br>(21,914)<br>(21,914)<br>(21,914)<br>(21,914)<br>(21,914)<br>(21,914)<br>(21,914)<br>(21,914)<br>(21,914)<br>(21,914)<br>(21,914)<br>(21,914)<br>(21,914)<br>(21,914)<br>(21,914)<br>(21,914)<br>(21,914)<br>(21,914)<br>(21,914)<br>(21,914)<br>(21,914)<br>(21,914)<br>(21,914)<br>(21,914)<br>(21,914)<br>(21,914)<br>(21,914)<br>(21,914)<br>(21,914)<br>(21,914)<br>(21,914)<br>(21,914)<br>(21,914)<br>(21,914)<br>(21,914)<br>(21,914)<br>(21,914)<br>(21,914)<br>(21,914)<br>(21,914)<br>(21,914)<br>(21,914)<br>(21,914)<br>(21,914)<br>(21,914)<br>(21,914)<br>(21,914)<br>(21,914)<br>(21,914)<br>(21,914)<br>(21,914)<br>(21,914)<br>(21,914)<br>(21,9   | 17%  |
|   | Circ39 = 1-4, Wet Prairie<br>Circ39 = 5, Circ39 = 90, Lakes  | Marsh<br>Aquatic   | 23,657<br>52,293   | 6,731<br>56,604  |  | 72%<br>(8%)  |
| Sturnella magna   | 1 habitat  | 1 habitat  | 0  | 64,931   |  | (0 %)  |
|   | No Similar Presettlement Cover Class   | Grassland  | 0  | 64,931   |  |  |
| Foxostoma rufum   | 2 habitats   | 2 habitats   | 56,583   | 263,988  |  | (367%)   |
|   | Jack Pine Barrens and Openings   | Upland Shrub   | 56,583   | 101,459  |  | (79%)  |
| Fringe molenelause  | No Similar Presettlement Cover Class   | Developed  | 0  | 162,528  |  | 700/   |
| Tringa melanoleuca  | 1 habitat<br>Circ39 = 1-4. Wet Prairie   | 1 habitat<br>Marsh   | 23,657<br>23,657   | 6,731<br>6,731   |  | 72%  |
| Troglodytes troglodytes   | 4 habitats   | 4 habitats   | 525,551  | 183,222  |  | 65%  |
| <u>·····································</u>                            | Circ39 = 7, River Bottom Forest  | Lowland Conifer-Deciduous mix, Lowland Deciduous   | 39,105   | 17,651   |  | 55%  |
|   | Girobb = 7, Tilver Bottom Forest   |  |  |  |  |  |
|   | Circ39 = 8, Conifer Bogs and Swamps  | Forest<br>Lowland Conifer Forest   | 260,017  | 92,329   | 54,567 98,620 (18,047) 16,926 16,926 16,926 16,926 16,926 16,926 16,926 16,926 16,926 16,926 16,926 16,926 16,926 16,300 (4,876) (4,876) 21,454 54,567 98,620 153,784 (16,300) (4,557) 21,454 21,454 54,567 98,620 (69,242) (4,311) (64,931)  | 64%  |
|   | Circ39 = 8, Conifer Bogs and Swamps<br>Mixed Hardwood and Pine (Maple, White Pine,<br>Basswood, etc)   | Forest<br>Lowland Conifer Forest<br>Upland Conifer-Deciduous mix   | 59,860   | 5,293  | 54,567   | 91%  |
| Ferraitaa aukertiaallia   | Circ39 = 8, Conifer Bogs and Swamps<br>Mixed Hardwood and Pine (Maple, White Pine,<br>Basswood, etc)<br>White Pine, Mixed White Pine and Red Pine  | Forest<br>Lowland Conifer Forest<br>Upland Conifer-Deciduous mix<br>Upland Conifer Forest, Pine  | 59,860<br>166,570  | 5,293<br>67,950  | 54,567<br>98,620   |  |
| ryngites subruficollis  | Circ39 = 8, Conifer Bogs and Swamps<br>Mixed Hardwood and Pine (Maple, White Pine,<br>Basswood, etc)<br>White Pine, Mixed White Pine and Red Pine<br>11 habitat  | Forest<br>Lowland Conifer Forest<br>Upland Conifer-Deciduous mix<br>Upland Conifer Forest, Pine<br>3 habitats  | 59,860<br>166,570<br><b>0</b>  | 5,293<br>67,950<br><b>249,374</b>  | 54,567<br>98,620<br>(249,374)  | 91%  |
| Fryngites subruficollis   | Circ39 = 8, Conifer Bogs and Swamps<br>Mixed Hardwood and Pine (Maple, White Pine,<br>Basswood, etc)<br>White Pine, Mixed White Pine and Red Pine  | Forest<br>Lowland Conifer Forest<br>Upland Conifer-Deciduous mix<br>Upland Conifer Forest, Pine  | 59,860<br>166,570  | 5,293<br>67,950<br><b>249,374</b><br>21,914  | 54,567<br>98,620<br>(249,374)<br>(21,914)  | 91%  |
| Tryngites subruficoliis   | Circ39 = 8, Conifer Bogs and Swamps<br>Mixed Hardwood and Pine (Maple, White Pine,<br>Basswood, etc)<br>White Pine, Mixed White Pine and Red Pine<br>11 habitat  | Forest<br>Lowland Conifer Forest<br>Upland Conifer-Deciduous mix<br>Upland Conifer Forest, Pine<br><b>3 habitats</b><br>Cropland   | 59,860<br>166,570<br><b>0</b><br>0   | 5,293<br>67,950<br><b>249,374</b>  | 54,567<br>98,620<br>(249,374)<br>(21,914)<br>(162,528)   | 91%  |
| Tryngites subruficollis<br>Tympanuchus phasianellus                     | Circ39 = 8, Conifer Bogs and Swamps<br>Mixed Hardwood and Pine (Maple, White Pine,<br>Basswood, etc)<br>White Pine, Mixed White Pine and Red Pine<br>1 habitat<br>No Similar Presettlement Cover Class<br>4 habitats   | Forest<br>Lowland Conifer Forest<br>Upland Conifer-Deciduous mix<br>Upland Conifer Forest, Pine<br>3 habitats<br>Cropland<br>Developed<br>Grassland<br>5 habitats  | 59,860<br>166,570<br>0<br>0<br>0<br>145,112  | 5,293<br>67,950<br><b>249,374</b><br>21,914<br>162,528<br>64,931<br><b>290,570</b>   | 54,567<br>98,620<br>(249,374)<br>(21,914)<br>(162,528)<br>(64,931)<br>(145,458)  | 91%<br>59%<br>(100%)   |
|   | Circ39 = 8, Conifer Bogs and Swamps<br>Mixed Hardwood and Pine (Maple, White Pine,<br>Basswood, etc)<br>White Pine, Mixed White Pine and Red Pine<br>1 habitat<br>No Similar Presettlement Cover Class<br>4 habitats<br>Circ39 = 1-4, Wet Prairie  | Forest Lowland Conifer Forest Upland Conifer Forest Upland Conifer Forest, Pine 3 habitats Cropland Developed Grassland 5 habitats Marsh   | 59,860<br>166,570<br>0<br>0<br>0<br>145,112<br>23,657  | 5,293<br>67,950<br><b>249,374</b><br>21,914<br>162,528<br>64,931<br><b>290,570</b><br>6,731  | 54,567<br>98,620<br>(249,374)<br>(21,914)<br>(162,528)<br>(64,931)<br>(145,458)<br>16,926  | 91%<br>59%<br>(100%)<br>72%  |
|   | Circ39 = 8, Conifer Bogs and Swamps<br>Mixed Hardwood and Pine (Maple, White Pine,<br>Basswood, etc)<br>White Pine, Mixed White Pine and Red Pine<br>1 habitat<br>No Similar Presettlement Cover Class<br>4 habitats<br>Circ39 = 1-4, Wet Prairie<br>Circ39 = 6  | Forest<br>Lowland Conifer Forest<br>Upland Conifer Forest, Pine<br><b>3 habitats</b><br>Cropland<br>Developed<br>Grassland<br><b>5 habitats</b><br>Marsh<br>Marsh<br>Lowland Shrub   | 59,860<br>166,570<br>0<br>0<br>0<br>145,112<br>23,657<br>64,872  | 5,293<br>67,950<br><b>249,374</b><br>21,914<br>162,528<br>64,931<br><b>290,570</b><br>6,731<br>95,535  | 54,567<br>98,620<br>(249,374)<br>(21,914)<br>(162,528)<br>(64,931)<br>(145,458)<br>16,926<br>(30,663)  | 91%<br>59%<br>(100%)<br>72%<br>(47%)   |
|   | Circ39 = 8, Conifer Bogs and Swamps<br>Mixed Hardwood and Pine (Maple, White Pine,<br>Basswood, etc)<br>White Pine, Mixed White Pine and Red Pine<br>1 habitat<br>No Similar Presettlement Cover Class<br>4 habitats<br>Circ39 = 1-4, Wet Prairie<br>Circ39 = 6<br>Jack Pine Barrens and Openings  | Forest Lowland Conifer Forest Upland Conifer-Deciduous mix Upland Conifer Forest, Pine 3 habitats Cropland Developed Grassland 5 habitats Marsh Lowland Shrub Upland Shrub Upland Shrub  | 59,860<br>166,570<br>0<br>0<br>145,112<br>23,657<br>64,872<br>56,583   | 5,293<br>67,950<br>249,374<br>21,914<br>162,528<br>64,931<br>290,570<br>6,731<br>95,535<br>101,459   | 54,567<br>98,620<br>(249,374)<br>(21,914)<br>(162,528)<br>(64,931)<br>(145,458)<br>16,926<br>(30,663)<br>(44,876)  | 91%<br>59%<br>(100%)<br>72%  |
|   | Circ39 = 8, Conifer Bogs and Swamps<br>Mixed Hardwood and Pine (Maple, White Pine,<br>Basswood, etc)<br>White Pine, Mixed White Pine and Red Pine<br>1 habitat<br>No Similar Presettlement Cover Class<br>4 habitats<br>Circ39 = 1-4, Wet Prairie<br>Circ39 = 6  | Forest Lowland Conifer Forest Upland Conifer Forest Upland Conifer Forest, Pine 3 habitats Cropland Developed Grassland 5 habitats Marsh Lowland Shrub Upland Shrub Upland Shrub Cropland  | 59,860<br>166,570<br>0<br>0<br>0<br>145,112<br>23,657<br>64,872  | 5,293<br>67,950<br>249,374<br>21,914<br>162,528<br>64,931<br>290,570<br>6,731<br>95,535<br>101,459<br>21,914   | 54,567<br>98,620<br>(249,374)<br>(21,914)<br>(64,931)<br>(145,458)<br>16,926<br>(30,663)<br>(44,876)<br>(21,914)   | 91%<br>59%<br>(100%)<br>72%<br>(47%)   |
| ympanuchus phasianellus   | Circ39 = 8, Conifer Bogs and Swamps<br>Mixed Hardwood and Pine (Maple, White Pine,<br>Basswood, etc)<br>White Pine, Mixed White Pine and Red Pine<br>1 habitat<br>No Similar Presettlement Cover Class<br>4 habitats<br>Circ39 = 1-4, Wet Prairie<br>Circ39 = 6<br>Jack Pine Barrens and Openings<br>No Similar Presettlement Cover Class<br>3 habitats  | Forest Lowland Conifer Forest Upland Conifer Forest Upland Conifer Forest, Pine 3 habitats Cropland Developed Grassland 5 habitats Marsh Lowland Shrub Upland Shrub Cropland Grassland 3 habitats  | 59,860<br>166,570<br>0<br>0<br>145,112<br>23,657<br>64,872<br>56,583<br>0<br>0<br>586,280  | 5,293<br>67,950<br><b>249,374</b><br>21,914<br>162,528<br>64,931<br><b>290,570</b><br>6,731<br>95,535<br>101,459<br>21,914<br>64,931<br><b>465,555</b>   | 54,567<br>98,620<br>(249,374)<br>(21,914)<br>(162,528)<br>(64,331)<br>(145,458)<br>16,926<br>(30,663)<br>(44,876)<br>(21,914)<br>(64,931)<br>120,726   | 91%<br>59%<br>(100%)<br>72%<br>(47%)<br>(79%)<br>21%   |
| ympanuchus phasianelius   | Circ39 = 8, Conifer Bogs and Swamps<br>Mixed Hardwood and Pine (Maple, White Pine,<br>Basswood, etc)<br>White Pine, Mixed White Pine and Red Pine<br>1 habitat<br>No Similar Presettlement Cover Class<br>4 habitats<br>Circ39 = 1-4, Wet Prairie<br>Circ39 = 6<br>Jack Pine Barrens and Openings<br>No Similar Presettlement Cover Class<br>3 habitats<br>Aspen-Birch (trending to Conifers)  | Forest Lowland Conifer Forest Upland Conifer Forest Upland Conifer Forest, Pine 3 habitats Cropland Developed Grassland 5 habitats Marsh Lowland Shrub Upland Shrub Upland Shrub Upland Shrub Arub Cropland 3 habitats Asper/White Birch   | 59,860<br>166,570<br>0<br>0<br>145,112<br>23,657<br>64,872<br>56,583<br>0<br>0<br>586,280<br>261,391   | 5,293<br>67,950<br>249,374<br>21,914<br>162,528<br>64,931<br>290,570<br>6,731<br>95,535<br>101,459<br>21,914<br>64,931<br>465,555<br>277,692   | 54,567<br>98,620<br>(249,374)<br>(1162,528)<br>(64,931)<br>(145,458)<br>16,926<br>(30,663)<br>(44,876)<br>(21,914)<br>(64,931)<br>120,726<br>(16,300)  | 91%<br>59%<br>(100%)<br>72%<br>(47%)<br>(79%)<br>21%<br>(6%)   |
| ympanuchus phasianelius   | Circ39 = 8, Conifer Bogs and Swamps<br>Mixed Hardwood and Pine (Maple, White Pine,<br>Basswood, etc)<br>White Pine, Mixed White Pine and Red Pine<br>1 habitat<br>No Similar Presettlement Cover Class<br>4 habitats<br>Circ39 = 1-4, Wet Prairie<br>Circ39 = 6<br>Jack Pine Barrens and Openings<br>No Similar Presettlement Cover Class<br>3 habitats<br>Aspen-Birch (trending to Conifers)<br>Circ39 = 6  | Forest<br>Lowland Conifer Forest<br>Upland Conifer Forest, Pine<br><b>3 habitats</b><br>Cropland<br>Developed<br>Grassland<br><b>5 habitats</b><br>Marsh<br>Lowland Shrub<br>Upland Shrub<br>Cropland<br>Grassland<br><b>3 habitats</b><br>Aspen/White Birch<br>Lowland Shrub  | 59,860<br>166,570<br>0<br>0<br>145,112<br>23,657<br>64,872<br>56,583<br>0<br>0<br>0<br>566,280<br>0<br>586,280<br>261,391<br>64,872  | 5,293<br>67,950<br>249,374<br>21,914<br>162,528<br>64,931<br>290,570<br>6,731<br>95,535<br>101,459<br>21,914<br>64,931<br>465,555<br>277,692<br>95,535   | 54,567<br>98,620<br>(249,374)<br>(1162,528)<br>(64,931)<br>(145,458)<br>16,926<br>(30,663)<br>(44,876)<br>(21,914)<br>(64,931)<br><b>120,726</b><br>(16,300)<br>(30,663)   | 91%<br>59%<br>(100%)<br>72%<br>(47%)<br>(79%)<br>21%<br>(6%)<br>(47%)  |
| ympanuchus phasianellus<br>ermivora chrysoptera                         | Circ39 = 8, Conifer Bogs and Swamps<br>Mixed Hardwood and Pine (Maple, White Pine,<br>Basswood, etc)<br>White Pine, Mixed White Pine and Red Pine<br>1 habitat<br>No Similar Presettlement Cover Class<br>4 habitats<br>Circ39 = 1-4, Wet Prairie<br>Circ39 = 6<br>Jack Pine Barrens and Openings<br>No Similar Presettlement Cover Class<br>3 habitats<br>Aspen-Birch (trending to Conifers)<br>Circ39 = 8, Conifer Bogs and Swamps   | Forest Lowland Conifer Forest Upland Conifer Forest Upland Conifer Forest, Pine <b>3 habitats</b> Cropland Developed Grassland <b>5 habitats</b> Marsh Lowland Shrub Upland Shrub Upland Shrub Upland Shrub Lowland Shrub Lowland Shrub Lowland Conifer Forest Lowland Conifer Forest  | 59,860<br>166,570<br>0<br>0<br>0<br>145,112<br>23,657<br>64,872<br>56,583<br>0<br>0<br>0<br>261,391<br>64,872<br>260,017   | 5,293<br>67,950<br>249,374<br>21,914<br>162,528<br>64,931<br>290,570<br>6,731<br>95,535<br>101,459<br>21,914<br>64,931<br>465,555<br>277,692<br>95,535<br>92,329   | 54,567<br>98,520<br>(249,374)<br>(21,914)<br>(162,528)<br>(64,931)<br>(145,458)<br>16,926<br>(30,663)<br>(21,914)<br>(64,931)<br>(64,931)<br>(16,300)<br>(30,663)<br>167,689   | 91%<br>59%<br>(100%)<br>72%<br>(47%)<br>(79%)<br>21%<br>(6%)<br>(47%)<br>64%   |
| ympanuchus phasianellus<br>ermivora chrysoptera                         | Circ39 = 8, Conifer Bogs and Swamps<br>Mixed Hardwood and Pine (Maple, White Pine,<br>Basswood, etc)<br>White Pine, Mixed White Pine and Red Pine<br>1 habitat<br>No Similar Presettlement Cover Class<br>4 habitats<br>Circ39 = 1-4, Wet Prairie<br>Circ39 = 6<br>Jack Pine Barrens and Openings<br>No Similar Presettlement Cover Class<br>3 habitats<br>Aspen-Birch (trending to Conifers)<br>Circ39 = 6<br>Circ39 = 6<br>Circ39 = 6<br>Circ39 = 6  | Forest Lowland Conifer Forest Upland Conifer Forest Upland Conifer Forest, Pine 3 habitats Cropland Developed Grassland 5 habitats Marsh Lowland Shrub Upland Shrub Upland Shrub Cropland Grassland 3 habitats Aspen/White Birch Lowland Shrub Lowland Shrub Lowland Shrub Lowland Shrub Lowland Shrub Lowland Shrub Lowland Shrub Shrub Lowland Shrub Lowland Shrub Shrub Lowland Shrub Shrub Lowland Shrub Conifer Forest Shabitats  | 59,860<br>166,570<br>0<br>0<br>145,112<br>23,657<br>64,872<br>56,583<br>0<br>0<br>586,280<br>261,391<br>64,872<br>260,017<br>766,668   | 5,293<br>67,950<br>249,374<br>21,914<br>162,528<br>64,931<br>290,570<br>6,731<br>95,535<br>101,459<br>21,914<br>64,931<br>465,555<br>277,692<br>95,535<br>92,329<br>9456,650   | 54,567<br>98,620<br>(249,374)<br>(21,914)<br>(162,528)<br>(64,931)<br>(145,458)<br>16,926<br>(30,663)<br>(44,876)<br>(21,914)<br>(64,931)<br>120,726<br>(16,300)<br>(30,663)<br>167,689<br>300,019   | 91%<br>59%<br>(100%)<br>72%<br>(47%)<br>(79%)<br>21%<br>(6%)<br>(47%)<br>64%<br>39%  |
| ympanuchus phasianellus<br>Yermivora chrysoptera                        | Circ39 = 8, Conifer Bogs and Swamps<br>Mixed Hardwood and Pine (Maple, White Pine,<br>Basswood, etc)<br>White Pine, Mixed White Pine and Red Pine<br>1 habitat<br>No Similar Presettlement Cover Class<br>4 habitats<br>Circ39 = 1-4, Wet Prairie<br>Circ39 = 6<br>Jack Pine Barrens and Openings<br>No Similar Presettlement Cover Class<br>3 habitats<br>Aspen-Birch (trending to Conifers)<br>Circ39 = 8, Conifer Bogs and Swamps<br>5 habitats<br>Aspen-Birch (trending to Conifers)<br>Big Woods - Hardwoods (oak, maple, basswood,   | Forest Lowland Conifer Forest Upland Conifer Forest Upland Conifer Forest, Pine <b>3 habitats</b> Cropland Developed Grassland <b>5 habitats</b> Marsh Lowland Shrub Upland Shrub Upland Shrub Upland Shrub Lowland Shrub Lowland Shrub Lowland Conifer Forest Lowland Conifer Forest  | 59,860<br>166,570<br>0<br>0<br>0<br>145,112<br>23,657<br>64,872<br>56,583<br>0<br>0<br>0<br>261,391<br>64,872<br>260,017   | 5,293<br>67,950<br>249,374<br>21,914<br>162,528<br>64,931<br>290,570<br>6,731<br>95,535<br>101,459<br>21,914<br>64,931<br>465,555<br>277,692<br>95,535<br>92,329   | 54,567<br>98,620<br>(249,374)<br>(1162,528)<br>(64,931)<br>(145,458)<br>(30,663)<br>(44,876)<br>(21,914)<br>(64,931)<br>120,726<br>(16,300)<br>(30,663)<br>167,689<br>300,019  | 91%<br>59%<br>(100%)<br>72%<br>(47%)<br>(79%)<br>21%<br>(6%)<br>(47%)<br>64%   |
|   | Circ39 = 8, Conifer Bogs and Swamps<br>Mixed Hardwood and Pine (Maple, White Pine,<br>Basswood, etc)<br>White Pine, Mixed White Pine and Red Pine<br>1 habitat<br>No Similar Presettlement Cover Class<br>4 habitats<br>Circ39 = 1-4, Wet Prairie<br>Circ39 = 6<br>Jack Pine Barrens and Openings<br>No Similar Presettlement Cover Class<br>3 habitats<br>Aspen-Birch (trending to Conifers)<br>Circ39 = 6<br>Circ39 = 5<br>Colfer Bogs and Swamps<br>5 habitats<br>Aspen-Birch (trending to Conifers)<br>Big Woods - Hardwoods (oak, maple, basswood,<br>hickory)  | Forest Lowland Conifer Forest Upland Conifer Forest, Upland Conifer Forest, Pine 3 habitats Cropland Developed Grassland 5 habitats Marsh Lowland Shrub Upland Shrub Upland Shrub Upland Shrub Cropland Grassland 3 habitats Aspen/White Birch Lowland Shrub Lowland Shrub Ublats Aspen/White Birch Upland Shrub Upland Deciduous Forest Upland Deciduous Forest   | 59,860<br>166,570<br>0<br>0<br>145,112<br>23,657<br>64,872<br>56,583<br>0<br>0<br>586,280<br>261,391<br>64,872<br>260,017<br>766,668<br>261,391<br>18,830  | 5,293<br>67,950<br>249,374<br>21,914<br>162,528<br>64,931<br>95,535<br>101,459<br>21,914<br>64,931<br>465,555<br>21,914<br>64,931<br>465,555<br>92,329<br>9456,650<br>277,692<br>23,387  | 167,689<br>54,567<br>98,620<br>(18,047)<br>16,926<br>(4,311)<br>(30,663)<br>16,926<br>16,926<br>16,926<br>16,926<br>16,926<br>16,926<br>165,771)<br>(16,300)<br>(4,4,876)<br>(64,931)<br>(4,557)<br>21,454<br>54,567<br>98,620<br>153,784<br>(16,300)<br>(4,557)<br>21,454<br>54,567<br>98,620<br>153,784<br>(16,300)<br>(4,557)<br>21,454<br>54,567<br>98,620<br>(69,242)<br>98,620<br>(69,242)<br>(4,311)<br>(64,931)<br>12,616<br>16,926<br>(4,311)<br>(64,931)<br>12,616<br>16,926<br>16,926<br>16,926<br>16,926<br>16,926<br>16,926<br>16,926<br>16,927<br>98,620<br>(99,242)<br>16,4311<br>(64,931)<br>12,616<br>16,926<br>16,926<br>342,330<br>21,454<br>16,267<br>98,620<br>(21,914)<br>(64,931)<br>(21,914)<br>(64,931)<br>(21,454<br>16,926<br>(4,876)<br>(4,876)<br>(54,567<br>98,620<br>(4,317)<br>(4,317)<br>(4,317)<br>(4,317)<br>(4,317)<br>(4,317)<br>(4,317)<br>(4,317)<br>(4,317)<br>(4,317)<br>(4,316<br>(4,317)<br>(4,577)<br>(4,577)<br>(4,577)<br>(4,577)<br>(4,577)<br>(4,577)<br>(4,577)<br>(54,567<br>98,620<br>(21,914)<br>(64,931)<br>(4,557)<br>(4,557)<br>(4,557)<br>(4,557)<br>(4,557)<br>(4,557)<br>(4,557)<br>(4,557)<br>(4,557)<br>(4,557)<br>(4,557)<br>(4,557)<br>(4,557)<br>(4,557)<br>(4,557)<br>(4,557)<br>(4,557)<br>(4,557)<br>(4,557)<br>(4,557)<br>(4,557)<br>(4,557)<br>(4,557)<br>(4,557)<br>(4,557)<br>(4,557)<br>(4,557)<br>(4,557)<br>(4,557)<br>(4,557)<br>(4,557)<br>(4,557)<br>(4,557)<br>(4,557)<br>(4,557)<br>(4,557)<br>(4,557)<br>(4,557)<br>(4,557)<br>(4,557)<br>(4,557)<br>(4,557)<br>(4,557)<br>(4,557)<br>(4,557)<br>(4,557)<br>(4,557)<br>(4,557)<br>(4,557)<br>(4,557)<br>(4,557)<br>(4,557)<br>(4,557)<br>(4,557)<br>(4,557)<br>(4,557)<br>(4,557)<br>(4,557)<br>(4,557)<br>(4,557)<br>(4,557)<br>(4,557)<br>(4,557)<br>(4,557)<br>(4,557)<br>(4,557)<br>(4,557)<br>(4,557)<br>(4,557)<br>(4,557)<br>(4,557)<br>(4,557)<br>(4,557)<br>(4,557)<br>(4,557)<br>(4,557)<br>(4,557)<br>(4,557)<br>(4,557)<br>(4,557)<br>(4,557)<br>(4,557)<br>(4,557)<br>(4,557)<br>(4,557)<br>(4,557)<br>(4,557)<br>(4,557)<br>(4,557)<br>(4,557)<br>(4,557)<br>(4,557)<br>(4,557)<br>(4,557)<br>(4,557)<br>(4,557)<br>(4,557)<br>(4,557)<br>(4,557)<br>(4,557)<br>(4,557)<br>(4,557)<br>(4,557)<br>(4,557)<br>(4,557)<br>(4,557)<br>(4,557)<br>(4,557)<br>(4,557)<br>(4,557)<br>(4,557)<br>(4,557)<br>(4,557)<br>(4,557)<br>(4,557)<br>(4,557)<br>(4,557)<br>(4,557)<br>(4,557)<br>(4,557)<br>(4,557)<br>(4,557)<br>(4,557)<br>(4,557)<br>(4,557)<br>(4,557)<br>(4,557)<br>(4,557)<br>(4,557)<br>(4,557)<br>(4,557)<br>(4,557)<br>(4,557)<br>(4,557)<br>(4,55   | 91%<br>59%<br>(100%)<br>72%<br>(47%)<br>(79%)<br>21%<br>(6%)<br>(47%)<br>64%<br>39%<br>(6%)<br>(24%)   |
| ympanuchus phasianellus<br>ermivora chrysoptera                         | Circ39 = 8, Conifer Bogs and Swamps<br>Mixed Hardwood and Pine (Maple, White Pine,<br>Basswood, etc)<br>White Pine, Mixed White Pine and Red Pine<br>1 habitat<br>No Similar Presettlement Cover Class<br>4 habitats<br>Circ39 = 1-4, Wet Prairie<br>Circ39 = 6<br>Jack Pine Barrens and Openings<br>No Similar Presettlement Cover Class<br>3 habitats<br>Aspen-Birch (trending to Conifers)<br>Circ39 = 6<br>Circ39 = 8, Conifer Bogs and Swamps<br>5 habitats<br>Aspen-Birch (trending to Conifers)<br>Big Woods - Hardwoods (oak, maple, basswood,<br>hickory)<br>Circ39 = 8, Conifer Bogs and Swamps<br>Mixed Hardwood and Pine (Maple, White Pine,   | Forest Lowland Conifer Forest Upland Conifer Forest Upland Conifer Forest, Pine <b>3 habitats</b> Cropland Developed Grassland <b>5 habitats</b> Marsh Lowland Shrub Upland Shrub Cropland Grassland <b>3 habitats</b> Aspen/White Birch Lowland Shrub Lowland Shrub Lowland Shrub Lowland Shrub Aspen/White Birch Aspen/White Birch Shabitats   | 59,860<br>0<br>0<br>166,570<br>0<br>145,112<br>23,657<br>64,872<br>56,583<br>0<br>0<br>586,280<br>0<br>586,280<br>0<br>586,280<br>261,391<br>766,668<br>261,391  | 5,293<br>67,950<br>249,374<br>21,914<br>162,528<br>64,931<br>290,570<br>6,731<br>95,535<br>101,459<br>21,914<br>64,931<br>465,555<br>277,692<br>95,535<br>92,329<br>466,650<br>277,692   |  | 91%<br>59%<br>(100%)<br>72%<br>(47%)<br>(79%)<br>21%<br>(6%)<br>(47%)<br>64%<br>39%<br>(6%)  |
| ympanuchus phasianellus<br>ermivora chrysoptera                         | Circ39 = 8, Conifer Bogs and Swamps<br>Mixed Hardwood and Pine (Maple, White Pine,<br>Basswood, etc)<br>White Pine, Mixed White Pine and Red Pine<br>1 habitat<br>No Similar Presettlement Cover Class<br>4 habitats<br>Circ39 = 1-4, Wet Prairie<br>Circ39 = 6<br>Jack Pine Barrens and Openings<br>No Similar Presettlement Cover Class<br>3 habitats<br>Aspen-Birch (trending to Conifers)<br>Circ39 = 8, Conifer Bogs and Swamps<br>5 habitats<br>Aspen-Birch (trending to Conifers)<br>Big Woods - Hardwoods (oak, maple, basswood,<br>hickory)<br>Circ39 = 8, Conifer Bogs and Swamps<br>5 habitats<br>Aspen-Birch (trending to Conifers)<br>Big Woods - Hardwoods (oak, maple, basswood,<br>hickory)<br>Circ39 = 8, Conifer Bogs and Swamps<br>Mixed Hardwood and Pine (Maple, White Pine,<br>Basswood, etc)  | Forest Lowland Conifer Forest Upland Conifer Forest, Pine <b>3 habitats</b> Cropland Developed Grassland <b>5 habitats</b> Lowland Shrub Upland Shrub Upland Shrub Upland Shrub Upland Shrub Upland Shrub Lowland Shrub Lowland Shrub Lowland Shrub Lowland Conifer Forest <b>5 habitats</b> Aspen/White Birch Lowland Conifer Forest Upland Conifer Forest Lowland Conifer Forest Upland Conifer Forest   | 59,860           166,570           0           0           0           145,112           23,657           64,872           56,583           0           0           586,280           261,391           64,872           260,017           766,668           260,017           59,860  | 5,293<br>67,950<br>249,374<br>21,914<br>162,528<br>64,931<br>95,535<br>101,459<br>21,914<br>64,931<br>465,555<br>21,914<br>64,931<br>465,555<br>92,329<br>95,535<br>92,329<br>23,387<br>92,329<br>5,293  | 54,567           98,620           (249,374)           (21,914)           (162,528)           (64,931)           (145,458)           (30,663)           (44,876)           (21,914)           (64,931)           (20,726)           (16,300)           (30,663)           (16,300)           (30,663)           (16,300)           (4,557)           (16,300)           (4,557)           167,689           54,567  | 91%<br>59%<br>(100%)<br>72%<br>(47%)<br>(79%)<br>21%<br>(6%)<br>(47%)<br>64%<br>(6%)<br>(24%)<br>(24%)<br>(24%)<br>(24%)<br>(24%)<br>91%   |
| ympanuchus phasianellus<br>fermivora chrysoptera<br>Vilsonia canadensis | Circ39 = 8, Conifer Bogs and Swamps<br>Mixed Hardwood and Pine (Maple, White Pine,<br>Basswood, etc)<br>White Pine, Mixed White Pine and Red Pine<br>1 habitat<br>No Similar Presettlement Cover Class<br>4 habitats<br>Circ39 = 1-4, Wet Prairie<br>Circ39 = 6<br>Jack Pine Barrens and Openings<br>No Similar Presettlement Cover Class<br>3 habitats<br>Aspen-Birch (trending to Conifers)<br>Circ39 = 6<br>Circ39 = 8, Conifer Bogs and Swamps<br>5 habitats<br>Aspen-Birch (trending to Conifers)<br>Big Woods - Hardwoods (oak, maple, basswood,<br>hickory)<br>Circ39 = 8, Conifer Bogs and Swamps<br>Mixed Hardwood and Pine (Maple, White Pine,   | Forest         Lowland Conifer Forest         Upland Conifer Forest, Pine         3 habitats         Cropland         Developed         Grassland         5 habitats         Lowland Shrub         Upland Shrub         Cropland         Grassland         5 habitats         Cropland         Grassland         3 habitats         Cropland         Grassland         3 habitats         Cropland         Grassland         3 habitats         Aspen/White Birch         Lowland Shrub         Lowland Shrub         Upland Deciduous Forest         2 habitats         Lowland Conifer Forest  | 59,860<br>166,570<br>0<br>0<br>145,112<br>23,657<br>64,872<br>56,583<br>0<br>0<br>586,280<br>261,391<br>18,830<br>260,017  | 5,293<br>67,950<br>249,374<br>21,914<br>162,528<br>64,931<br>290,570<br>6,731<br>95,535<br>101,459<br>21,914<br>465,555<br>277,692<br>277,692<br>92,329<br>466,650<br>466,650  | 54,567<br>98,620<br>(249,374)<br>(21,914)<br>(162,528)<br>(64,931)<br>(145,458)<br>16,926<br>(30,663)<br>(21,914)<br>(44,876)<br>(21,914)<br>(64,931)<br>120,726<br>(16,300)<br>(30,663)<br>167,689<br>300,019<br>(4,557)<br>167,689<br>54,567<br>98,620   | 91%<br>59%<br>(100%)<br>72%<br>(47%)<br>(79%)<br>(79%)<br>(47%)<br>(6%)<br>(47%)<br>64%<br>(6%)<br>(24%)<br>64%  |
| ympanuchus phasianelius<br>ermivora chrysoptera<br>filsonia canadensis  | Circ39 = 8, Conifer Bogs and Swamps<br>Mixed Hardwood and Pine (Maple, White Pine,<br>Basswood, etc)<br>White Pine, Mixed White Pine and Red Pine<br>1 habitat<br>No Similar Presettlement Cover Class<br>4 habitats<br>Circ39 = 1-4, Wet Prairie<br>Circ39 = 6<br>Jack Pine Barrens and Openings<br>No Similar Presettlement Cover Class<br>3 habitats<br>Aspen-Birch (trending to Conifers)<br>Circ39 = 6<br>Circ39 = 8, Conifer Bogs and Swamps<br>5 habitats<br>Aspen-Birch (trending to Conifers)<br>Big Woods - Hardwoods (oak, maple, basswood,<br>hickory)<br>Circ39 = 8, Conifer Bogs and Swamps<br>Mixed Hardwood and Pine (Maple, White Pine,<br>Basswood, etc)<br>White Pine, Mixed White Pine and Red Pine  | Forest         Lowland Conifer Forest         Upland Conifer Forest, Pine         3 habitats         Cropland         Developed         Grassland         5 habitats         Lowland Shrub         Upland Shrub         Cropland         Grassland         5 habitats         Marsh         Lowland Shrub         Upland Shrub         Cropland         Grassland         3 habitats         Aspen/White Birch         Lowland Conifer Forest         5 habitats         Aspen/White Birch         Upland Deciduous Forest         Lowland Conifer Forest         Upland Conifer Forest         Upland Conifer Forest         Upland Conifer Forest         Upland Conifer Forest, Pine  | 59,860<br>166,570<br>0<br>0<br>0<br>145,112<br>23,657<br>64,872<br>56,583<br>0<br>0<br>586,280<br>281,391<br>64,872<br>260,017<br>766,668<br>281,391<br>18,830<br>260,017<br>59,860<br>166,570   | 5,293<br>67,950<br>249,374<br>21,914<br>162,528<br>64,931<br>290,570<br>6,731<br>95,535<br>101,459<br>21,914<br>64,931<br>4455,555<br>277,692<br>95,535<br>95,535<br>277,692<br>23,387<br>92,329<br>5,293<br>67,950  | 54,567<br>98,620<br>(249,374)<br>(21,914)<br>(162,528)<br>(64,931)<br>(145,458)<br>16,926<br>(30,663)<br>(44,876)<br>(21,914)<br>(64,931)<br>(21,914)<br>(64,931)<br>(16,300)<br>(30,663)<br>(16,300)<br>(4,557)<br>(16,300)<br>(4,557)<br>167,689<br>54,567<br>98,620<br>245,934  | 91%<br>59%<br>(100%)<br>72%<br>(47%)<br>(79%)<br>(79%)<br>(47%)<br>64%<br>39%<br>(6%)<br>(24%)<br>64%<br>91%<br>59%  |
| ympanuchus phasianellus<br>fermivora chrysoptera<br>Vilsonia canadensis | Circ39 = 8, Conifer Bogs and Swamps<br>Mixed Hardwood and Pine (Maple, White Pine,<br>Basswood, etc)<br>White Pine, Mixed White Pine and Red Pine<br>1 habitat<br>No Similar Presettlement Cover Class<br>4 habitats<br>Circ39 = 1-4, Wet Prairie<br>Circ39 = 6<br>Jack Pine Barrens and Openings<br>No Similar Presettlement Cover Class<br>3 habitats<br>Aspen-Birch (trending to Conifers)<br>Circ39 = 6<br>Circ39 = 8, Conifer Bogs and Swamps<br>5 habitats<br>Aspen-Birch (trending to Conifers)<br>Big Woods - Hardwoods (oak, maple, basswood, hickory)<br>Circ39 = 8, Conifer Bogs and Swamps<br>Mixed Hardwood and Pine (Maple, White Pine,<br>Basswood, etc)<br>White Pine, Mixed White Pine and Red Pine<br>8 habitats   | Forest Lowland Conifer Forest Upland Conifer Forest, Pine 3 habitats Cropland Developed Grassland 5 habitats Lowland Shrub Upland Shrub Upland Shrub Upland Shrub Lowland Shrub Lowland Shrub Upland Shrub Lowland Shrub Lowland Shrub Lowland Shrub Lowland Shrub Lowland Shrub Lowland Conifer Forest 5 habitats Aspen/White Birch Upland Deciduous Forest Upland Conifer Forest, Pine 8 habitats  | 59,860<br>166,570<br>0<br>0<br>145,112<br>23,657<br>64,872<br>56,583<br>0<br>0<br>261,391<br>64,872<br>260,017<br>766,668<br>261,391<br>18,830<br>260,017<br>59,860<br>166,570<br>927,228  | 5,293<br>67,950<br>249,374<br>21,914<br>162,528<br>64,931<br>290,570<br>6,731<br>95,535<br>101,459<br>21,914<br>64,931<br>101,459<br>21,914<br>64,931<br>465,555<br>277,692<br>95,535<br>92,329<br>466,650<br>277,692<br>23,387<br>92,329<br>5,293<br>67,950<br>681,294  | 54,567<br>98,620<br>(249,374)<br>(21,914)<br>(162,528)<br>(64,931)<br>16,926<br>(30,663)<br>(44,876)<br>(21,914)<br>(64,931)<br>120,726<br>(16,300)<br>(4,557)<br>167,689<br>300,019<br>167,689<br>54,567<br>98,620<br>98,620<br>98,620<br>245,934<br>(16,300)   | 91%<br>59%<br>(100%)<br>72%<br>(47%)<br>(79%)<br>(47%)<br>(6%)<br>(47%)<br>(6%)<br>(6%)<br>(6%)<br>(6%)<br>(24%)<br>64%<br>39%<br>64%<br>91%<br>59%<br>27%   |
| ympanuchus phasianellus<br>fermivora chrysoptera<br>Vilsonia canadensis | Circ39 = 8, Conifer Bogs and Swamps<br>Mixed Hardwood and Pine (Maple, White Pine,<br>Basswood, etc)<br>White Pine, Mixed White Pine and Red Pine<br>1 habitat<br>No Similar Presettlement Cover Class<br>4 habitats<br>Circ39 = 1-4, Wet Prairie<br>Circ39 = 6<br>Jack Pine Barrens and Openings<br>No Similar Presettlement Cover Class<br>3 habitats<br>Aspen-Birch (trending to Conifers)<br>Circ39 = 8, Conifer Bogs and Swamps<br>5 habitats<br>Aspen-Birch (trending to Conifers)<br>Big Woods - Hardwoods (oak, maple, basswood,<br>hickory)<br>Circ39 = 8, Conifer Bogs and Swamps<br>Mixed Hardwood and Pine (Maple, White Pine,<br>Basswood, etc)<br>White Pine, Mixed White Pine and Red Pine<br>8 habitats<br>Aspen-Birch (trending to Conifers)<br>Big Woods - Hardwoods (oak, maple, basswood,<br>hickory)<br>Circ39 = 8, Conifer Bogs and Swamps<br>Mixed Hardwood and Pine (Maple, White Pine,<br>Basswood, etc)<br>White Pine, Mixed White Pine and Red Pine<br>8 habitats<br>Aspen-Birch (trending to Conifers)<br>Big Woods - Hardwoods (oak, maple, basswood,<br>Aspen-Birch (trending to Conifers)<br>Big Woods - Hardwoods (oak, maple, basswood,<br>Hite Pine, Mixed White Pine and Red Pine   | Forest Lowland Conifer Forest Upland Conifer Forest, Pine 3 habitats Cropland Developed Grassland 5 habitats Marsh Lowland Shrub Upland Shrub Upland Shrub Upland Shrub Lowland Conifer Forest 5 habitats Aspen/White Birch Lowland Conifer Forest Upland Conifer Forest Lowland Conifer Forest Lowland Conifer Forest Upland Conifer Forest Upland Conifer Forest Upland Conifer Forest Lowland Conifer Forest Upland Conifer Forest Lowland Conifer Forest Aspen/White Birch Babitats  | 59,860<br>166,570<br>0<br>0<br>145,112<br>23,657<br>64,872<br>56,583<br>0<br>0<br>586,280<br>261,391<br>64,872<br>260,017<br>766,668<br>261,391<br>18,830<br>260,017<br>59,860<br>927,228<br>261,391   | 5,293<br>67,950<br>249,374<br>21,914<br>162,528<br>64,931<br>95,535<br>101,459<br>21,914<br>465,555<br>277,692<br>23,387<br>92,329<br>5,293<br>67,950<br>681,294<br>23,387<br>92,329<br>5,293  | 54,567<br>98,620<br>(249,374)<br>(21,914)<br>(162,528)<br>(64,931)<br>(145,458)<br>16,926<br>(30,663)<br>(44,876)<br>(21,914)<br>(64,931)<br>120,726<br>(16,300)<br>(4,557)<br>167,689<br>54,557<br>98,620<br>98,620<br>(4,557)<br>(30,663)  | 91%<br>59%<br>(100%)<br>72%<br>(47%)<br>(79%)<br>21%<br>(6%)<br>(47%)<br>64%<br>91%<br>(6%)<br>(24%)<br>64%<br>91%<br>59%<br>27%<br>(6%)   |
| ympanuchus phasianellus<br>fermivora chrysoptera<br>Vilsonia canadensis | Circ39 = 8, Conifer Bogs and Swamps<br>Mixed Hardwood and Pine (Maple, White Pine,<br>Basswood, etc)<br>White Pine, Mixed White Pine and Red Pine<br>1 habitat<br>No Similar Presettlement Cover Class<br>4 habitats<br>Circ39 = 1-4, Wet Prairie<br>Circ39 = 6<br>Jack Pine Barrens and Openings<br>No Similar Presettlement Cover Class<br>3 habitats<br>Aspen-Birch (trending to Conifers)<br>Circ39 = 6<br>Circ39 = 6<br>Circ39 = 6<br>Circ39 = 6<br>Circ39 = 8, Conifer Bogs and Swamps<br>5 habitats<br>Aspen-Birch (trending to Conifers)<br>Big Woods - Hardwoods (oak, maple, basswood,<br>hickory)<br>Circ39 = 8, Conifer Bogs and Swamps<br>Mixed Hardwood and Pine (Maple, White Pine,<br>Basswood, etc)<br>White Pine, Mixed White Pine and Red Pine<br>8 habitats<br>Aspen-Birch (trending to Conifers)<br>Big Woods - Hardwoods (oak, maple, basswood,<br>hickory)<br>Circ39 = 6<br>Circ39 = 7, River Bottom Forest   | Forest Lowland Conifer Forest Upland Conifer Forest, Pine 3 habitats Cropland Developed Grassland 5 habitats Marsh Lowland Shrub Upland Shrub Upland Shrub Lowland Conifer Forest 5 habitats Aspen/White Birch Upland Deciduous Forest Upland Conifer Forest, Pine 8 habitats Aspen/White Birch Upland Conifer Forest Lowland Shrub Lowland Shrub Lowland Shrub Lowland Shrub Lowland Conifer-Deciduous mix Upland Deciduous Forest Lowland Shrub Lowland Shrub Lowland Shrub Lowland Shrub Lowland Shrub  | 59,860<br>166,570<br>0<br>0<br>145,112<br>23,657<br>64,872<br>56,583<br>0<br>0<br>586,280<br>261,391<br>64,872<br>280,017<br>766,668<br>261,391<br>18,830<br>260,017<br>59,860<br>166,570<br>927,228<br>261,391<br>18,830<br>164,872<br>39,105   | 5,293<br>67,950<br>249,374<br>21,914<br>162,528<br>64,931<br>290,570<br>6,731<br>95,535<br>101,459<br>21,914<br>64,931<br>465,555<br>277,692<br>92,329<br>466,650<br>277,692<br>23,387<br>92,329<br>5,293<br>67,950<br>681,294<br>277,692<br>23,387  | 54,567<br>98,620<br>(249,374)<br>(21,914)<br>(162,528)<br>(64,931)<br>(145,458)<br>16,926<br>(30,663)<br>(44,876)<br>(21,914)<br>(64,931)<br>120,726<br>(16,300)<br>(30,663)<br>167,689<br>54,567<br>98,620<br>245,934<br>(16,300)<br>(4,557)<br>(30,663)<br>21,454  | 91%<br>59%<br>(100%)<br>72%<br>(47%)<br>(79%)<br>(47%)<br>(6%)<br>(47%)<br>(6%)<br>(24%)<br>(24%)<br>(24%)<br>(24%)<br>(24%)<br>(24%)<br>(24%)<br>(24%)<br>(24%)<br>(24%)<br>(24%)<br>(24%)<br>(24%)<br>(24%)<br>(24%)<br>(24%)<br>(24%)<br>(24%)<br>(24%)<br>(24%)<br>(24%)<br>(24%)<br>(24%)<br>(24%)<br>(24%)<br>(24%)<br>(24%)<br>(24%)<br>(24%)<br>(24%)<br>(24%)<br>(24%)<br>(24%)<br>(24%)<br>(24%)<br>(24%)<br>(24%)<br>(24%)<br>(24%)<br>(24%)<br>(24%)<br>(24%)<br>(24%)<br>(24%)<br>(24%)<br>(24%)<br>(24%)<br>(24%)<br>(24%)<br>(24%)<br>(24%)<br>(24%)<br>(24%)<br>(24%)<br>(24%)<br>(24%)<br>(24%)<br>(24%)<br>(24%)<br>(24%)<br>(24%)<br>(24%)<br>(24%)<br>(24%)<br>(24%)<br>(24%)<br>(24%)<br>(24%)<br>(24%)<br>(24%)<br>(24%)<br>(24%)<br>(24%)<br>(24%)<br>(24%)<br>(24%)<br>(24%)<br>(24%)<br>(24%)<br>(24%)<br>(24%)<br>(24%)<br>(24%)<br>(24%)<br>(24%)<br>(24%)<br>(24%)<br>(24%)<br>(24%)<br>(24%)<br>(24%)<br>(24%)<br>(24%)<br>(24%)<br>(24%)<br>(24%)<br>(24%)<br>(24%)<br>(24%)<br>(24%)<br>(24%)<br>(24%)<br>(24%)<br>(24%)<br>(24%)<br>(24%)<br>(24%)<br>(25%)<br>(24%)<br>(24%)<br>(24%)<br>(25%)<br>(24%)<br>(24%)<br>(25%)<br>(24%)<br>(24%)<br>(24%)<br>(24%)<br>(24%)<br>(24%)<br>(24%)<br>(24%)<br>(24%)<br>(24%)<br>(24%)<br>(24%)<br>(24%)<br>(24%)<br>(24%)<br>(24%)<br>(24%)<br>(24%)<br>(24%)<br>(24%)<br>(24%)<br>(24%)<br>(24%)<br>(25%)<br>(24%)<br>(25%)<br>(24%)<br>(25%)<br>(24%)<br>(25%)<br>(25%)<br>(25%)<br>(25%)<br>(25%)<br>(25%)<br>(25%)<br>(25%)<br>(25%)<br>(25%)<br>(25%)<br>(25%)<br>(25%)<br>(25%)<br>(25%)<br>(25%)<br>(25%)<br>(25%)<br>(25%)<br>(25%)<br>(25%)<br>(25%)<br>(25%)<br>(25%)<br>(25%)<br>(25%)<br>(25%)<br>(25%)<br>(25%)<br>(25%)<br>(25%)<br>(25%)<br>(25%)<br>(25%)<br>(25%)<br>(25%)<br>(25%)<br>(25%)<br>(25%)<br>(25%)<br>(25%)<br>(25%)<br>(25%)<br>(25%)<br>(25%)<br>(25%)<br>(25%)<br>(25%)<br>(25%)<br>(25%)<br>(25%)<br>(25%)<br>(25%)<br>(25%)<br>(25%)<br>(25%)<br>(25%)<br>(25%)<br>(25%)<br>(25%)<br>(25%)<br>(25%)<br>(25%)<br>(25%)<br>(25%)<br>(25%)<br>(25%)<br>(25%)<br>(25%)<br>(25%)<br>(25%)<br>(25%)<br>(25%)<br>(25%)<br>(25%)<br>(25%)<br>(25%)<br>(25%)<br>(25%)<br>(25%)<br>(25%)<br>(25%)<br>(25%)<br>(25%)<br>(25%)<br>(25%)<br>(25%)<br>(25%)<br>(25%)<br>(25%)<br>(25%)<br>(25%)<br>(25%)<br>(25%)<br>(25%)<br>(25%)<br>(25%)<br>(25%)<br>(25%)<br>(25%)<br>(25%)<br>(25%)<br>(25%)<br>(25%)<br>(25%)<br>(25%)<br>(25%)<br>(25%)<br>(25%)<br>(25%)<br>(25%)<br>(25%)<br>(25%)<br>(25%)<br>(25%)<br>(25%)<br>(25%)<br>(25%)<br>(25%)<br>(25%)<br>(25%)<br>(25%)<br>(25%)<br>(25%)<br>(25%)<br>(25%)<br>(25%)<br>(25%)<br>(25%)<br>(25%)<br>(25%)<br>(25%)<br>(25%)<br>(25%)<br>(25%)<br>(25%)<br>(25%)<br>(25%)<br>(25%)<br>(25%)<br>(25%)<br>(25%)<br>(25%)<br>(25%)<br>(25%)<br>(25%)<br>(25%)<br>(25%)<br>(25%)<br>(25%)<br>(25%)<br>(25%)<br>(25%)<br>(25%)<br>(25%)<br>(25%)<br>(25%)<br>(25%)<br>(25%)<br>(25%)<br>(25%)<br>(25%)<br>(25%)<br>(25%)<br>(25%)<br>(25%)<br>(25%)<br>(25%)<br>(25%)<br>(25%)<br>(25%)<br>(25%)<br>(25%)<br>(25%)<br>(25%)<br>(25%)<br>(25%)<br>(25%)<br>(25%)<br>(25%)<br>(25%)<br>(25%)<br>(25%)<br>(25%)<br>(25%)<br>(25%)<br>(25%)<br>(25%)<br>( |
| Tympanuchus phasianellus<br>Vermivora chrysoptera                       | Circ39 = 8, Conifer Bogs and Swamps<br>Mixed Hardwood and Pine (Maple, White Pine,<br>Basswood, etc)<br>White Pine, Mixed White Pine and Red Pine<br>1 habitat<br>No Similar Presettlement Cover Class<br>4 habitats<br>Circ39 = 1-4, Wet Prairie<br>Circ39 = 6<br>Jack Pine Barrens and Openings<br>No Similar Presettlement Cover Class<br>3 habitats<br>Aspen-Birch (trending to Conifers)<br>Circ39 = 8, Conifer Bogs and Swamps<br>5 habitats<br>Aspen-Birch (trending to Conifers)<br>Big Woods - Hardwoods (oak, maple, basswood,<br>hickory)<br>Circ39 = 8, Conifer Bogs and Swamps<br>Mixed Hardwood and Pine (Maple, White Pine,<br>Basswood, etc)<br>White Pine, Mixed White Pine and Red Pine<br>8 habitats<br>Aspen-Birch (trending to Conifers)<br>Big Woods - Hardwoods (oak, maple, basswood,<br>hickory)<br>Circ39 = 6<br>Circ39 = 6<br>Circ39 = 7, River Bottom Forest<br>Circ39 = 8, Conifer Bogs and Swamps  | Forest         Lowland Conifer Forest         Upland Conifer Forest, Pine         3 habitats         Cropland         Developed         Grassland         5 habitats         Marsh         Lowland Shrub         Upland Shrub         Cropland         Grassland         5 habitats         Marsh         Lowland Shrub         Upland Shrub         Cropland         Grassland         3 habitats         Aspen/White Birch         Lowland Shrub         Upland Conifer Forest         5 habitats         Aspen/White Birch         Upland Conifer Forest         5 habitats         Aspen/White Birch         Upland Conifer Forest         Upland Conifer Forest, Pine         8 habitats         Aspen/White Birch         Upland Conifer Forest, Pine         8 habitats         Aspen/White Birch         Upland Deciduous Forest         Lowland Shrub         Lowland Conifer-Deciduous mix, Lowland Deciduous Forest         Lowland Conifer Forest         Lowland Conifer Forest   | 59,860<br>166,570<br>0<br>0<br>145,112<br>23,657<br>64,872<br>56,583<br>0<br>0<br>586,280<br>261,391<br>260,017<br>766,668<br>261,391<br>18,830<br>260,017<br>59,860<br>166,570<br>927,228<br>261,391<br>18,830<br>260,017<br>59,860<br>166,570<br>927,228<br>261,391<br>18,830<br>260,017<br>260,017<br>260,017<br>260,017<br>260,017<br>260,017<br>260,017<br>260,017<br>260,017<br>260,017<br>260,017<br>260,017<br>260,017<br>260,017<br>260,017<br>260,017<br>260,017<br>260,017<br>260,017<br>260,017<br>260,017<br>260,017<br>260,017<br>260,017<br>260,017<br>260,017<br>260,017<br>260,017<br>260,017<br>260,017<br>260,017<br>260,017<br>260,017<br>260,017<br>260,017<br>260,017<br>260,017<br>260,017<br>260,017<br>260,017<br>260,017<br>260,017<br>260,017<br>260,017<br>260,017<br>260,017<br>260,017<br>260,017<br>260,017<br>260,017<br>260,017<br>260,017<br>260,017<br>260,017<br>260,017<br>260,017<br>260,017<br>260,017<br>260,017<br>260,017<br>260,017<br>260,017<br>260,017<br>260,017<br>260,017<br>260,017<br>260,017<br>260,017<br>260,017<br>260,017<br>260,017<br>260,017<br>260,017<br>260,017<br>260,017<br>260,017<br>260,017<br>260,017<br>260,017<br>260,017<br>260,017<br>260,017<br>260,017<br>260,017<br>260,017<br>260,017<br>260,017<br>260,017<br>260,017<br>270,228<br>261,091<br>260,017<br>260,017<br>260,017<br>260,017<br>260,017<br>260,017<br>260,017<br>260,017<br>260,017<br>260,017<br>260,017<br>260,017<br>260,017<br>260,017<br>260,017<br>260,017<br>260,017<br>260,017<br>260,017<br>260,017<br>260,017<br>260,017<br>260,017<br>260,017<br>260,017<br>260,017<br>260,017<br>260,017<br>260,017<br>260,017<br>260,017<br>260,017<br>260,017<br>260,017<br>260,017<br>260,017<br>260,017<br>260,017<br>260,017<br>260,017<br>260,017<br>260,017<br>260,017<br>260,017<br>260,017<br>260,017<br>260,017<br>260,017<br>260,017<br>260,017<br>260,017<br>260,017<br>260,017<br>260,017<br>260,017<br>260,017<br>260,017<br>260,017<br>260,017<br>260,017<br>260,017<br>260,017<br>260,017<br>260,017<br>260,017<br>260,017<br>260,017<br>260,017<br>260,017<br>260,017<br>260,017<br>260,017<br>260,017<br>260,017<br>260,017<br>260,017<br>260,017<br>260,017<br>260,017<br>260,017<br>260,017<br>260,017<br>260,017<br>260,017<br>260,017<br>260,017<br>260,017<br>260,017<br>260,017<br>260,017<br>260,017<br>260,017<br>260,017<br>260,017<br>260,017<br>260,017<br>260,017<br>260,017<br>260,017<br>260,017<br>260,017<br>260,017<br>260,017<br>260,017<br>260,017<br>260,017<br>260,017<br>260,017<br>260,017<br>260,017<br>260,017<br>260,017   | 5,293<br>67,950<br>249,374<br>21,914<br>162,528<br>64,931<br>95,535<br>101,459<br>21,914<br>64,931<br>95,535<br>277,692<br>23,387<br>92,329<br>5,293<br>67,950<br>681,294<br>277,692<br>23,387<br>92,329<br>5,293<br>67,950<br>681,294<br>277,692<br>23,387<br>92,329<br>5,535<br>17,651<br>92,329   | 54,567<br>98,620<br>(249,374)<br>(21,914)<br>(162,528)<br>(64,931)<br>(145,458)<br>16,926<br>(30,663)<br>(44,876)<br>(21,914)<br>(64,931)<br>120,726<br>(16,300)<br>(4,557)<br>167,689<br>54,567<br>98,620<br>245,934<br>(4,557)<br>(30,663)<br>21,454<br>167,689<br>167,689   | 91%<br>59%<br>(100%)<br>72%<br>(47%)<br>(79%)<br>(79%)<br>(6%)<br>(47%)<br>64%<br>64%<br>91%<br>59%<br>27%<br>(24%)<br>(24%)<br>(24%)<br>(24%)<br>(24%)<br>(24%)<br>(24%)<br>55%<br>64%  |
| ympanuchus phasianellus<br>/ermivora chrysoptera<br>Vilsonia canadensis | Circ39 = 8, Conifer Bogs and Swamps<br>Mixed Hardwood and Pine (Maple, White Pine,<br>Basswood, etc)<br>White Pine, Mixed White Pine and Red Pine<br>1 habitat<br>No Similar Presettlement Cover Class<br>4 habitats<br>Circ39 = 1-4, Wet Prairie<br>Circ39 = 6<br>Jack Pine Barrens and Openings<br>No Similar Presettlement Cover Class<br>3 habitats<br>Aspen-Birch (trending to Conifers)<br>Circ39 = 6<br>Circ39 = 8, Conifer Bogs and Swamps<br>5 habitats<br>Aspen-Birch (trending to Conifers)<br>Big Woods - Hardwoods (oak, maple, basswood,<br>hickory)<br>Circ39 = 8, Conifer Bogs and Swamps<br>5 habitats<br>Aspen-Birch (trending to Conifers)<br>Big Woods - Hardwoods (oak, maple, basswood,<br>hickory)<br>Circ39 = 8, Conifer Bogs and Swamps<br>Mixed Hardwood and Pine (Maple, White Pine,<br>Basswood, etc)<br>White Pine, Mixed White Pine and Red Pine<br>8 habitats<br>Aspen-Birch (trending to Conifers)<br>Big Woods - Hardwoods (oak, maple, basswood,<br>hickory)<br>Circ39 = 6, Circ39 = 7, River Bottom Forest<br>Circ39 = 8, Conifer Bogs and Swamps<br>Jack Pine Barrens and Openings   | Forest Lowland Conifer Forest Upland Conifer Forest, Pine 3 habitats Cropland Developed Grassland 5 habitats Lowland Shrub Lowland Shrub Upland Shrub Upland Shrub Cropland 3 habitats Aspen/White Birch Lowland Shrub Upland Deciduous Forest Lowland Conifer Forest Upland Conifer Forest Upland Conifer Forest Lowland Conifer Forest Upland Conifer Forest Lowland Conifer Forest Upland Conifer Forest Lowland Strub   | 59,860<br>166,570<br>0<br>0<br>0<br>145,112<br>23,657<br>64,872<br>56,583<br>0<br>0<br>0<br>261,391<br>18,830<br>260,017<br>766,668<br>261,391<br>18,830<br>166,570<br>927,228<br>260,017<br>18,830<br>18,830<br>18,830<br>18,830<br>18,830<br>18,830<br>18,830<br>18,830<br>18,830<br>18,830<br>18,830<br>18,830<br>18,830<br>18,830<br>18,830<br>18,830<br>18,830<br>18,830<br>18,830<br>18,830<br>18,830<br>18,830<br>18,830<br>18,830<br>18,830<br>18,830<br>18,830<br>18,830<br>18,830<br>18,830<br>18,830<br>18,830<br>18,830<br>18,830<br>18,830<br>18,830<br>18,830<br>18,830<br>18,830<br>18,830<br>18,830<br>18,830<br>18,830<br>18,830<br>18,830<br>18,830<br>18,830<br>18,830<br>18,830<br>18,830<br>18,830<br>18,830<br>18,830<br>18,830<br>18,830<br>18,830<br>18,830<br>18,830<br>18,830<br>18,830<br>18,830<br>18,830<br>18,830<br>18,830<br>18,830<br>18,830<br>18,830<br>18,830<br>18,830<br>18,830<br>18,830<br>18,830<br>18,830<br>18,830<br>18,830<br>18,830<br>18,830<br>18,830<br>18,830<br>18,830<br>18,830<br>18,830<br>18,830<br>18,830<br>18,830<br>18,830<br>18,830<br>18,830<br>18,830<br>18,830<br>18,830<br>18,830<br>18,830<br>18,830<br>18,830<br>18,830<br>18,830<br>18,830<br>18,830<br>18,830<br>18,830<br>18,830<br>18,830<br>18,830<br>18,830<br>18,830<br>18,830<br>18,830<br>18,830<br>18,830<br>18,830<br>18,830<br>18,830<br>18,830<br>18,830<br>18,830<br>18,830<br>18,830<br>18,830<br>18,830<br>18,830<br>18,830<br>18,830<br>18,830<br>18,830<br>18,830<br>18,830<br>18,830<br>18,830<br>18,830<br>18,830<br>18,830<br>18,830<br>18,830<br>18,830<br>18,830<br>18,830<br>18,830<br>18,830<br>18,830<br>18,830<br>18,830<br>18,830<br>18,830<br>18,830<br>18,830<br>18,830<br>18,830<br>18,830<br>18,830<br>18,830<br>18,830<br>18,830<br>18,830<br>18,830<br>18,830<br>18,830<br>18,830<br>18,830<br>18,830<br>18,830<br>18,830<br>18,830<br>18,830<br>18,830<br>18,830<br>18,830<br>18,830<br>18,830<br>18,830<br>18,830<br>18,830<br>18,830<br>18,830<br>10,5583<br>10,5583<br>10,5583<br>10,5583<br>10,5583<br>10,5583<br>10,5583<br>10,5583<br>10,5583<br>10,5583<br>10,5583<br>10,5583<br>10,5583<br>10,5583<br>10,5583<br>10,5583<br>10,5583<br>10,5583<br>10,5583<br>10,5583<br>10,5583<br>10,5583<br>10,5583<br>10,5583<br>10,5583<br>10,5583<br>10,5583<br>10,5583<br>10,5583<br>10,5583<br>10,5583<br>10,5583<br>10,5583<br>10,5583<br>10,5583<br>10,5583<br>10,5583<br>10,5583<br>10,5583<br>10,5583<br>10,5583<br>10,5583<br>10,5583<br>10,5583<br>10,5583<br>10,5583<br>10,5583<br>10,5583<br>10,5583<br>10,5585<br>10,5585<br>10,5585<br>10,5583<br>10,5585<br>10,5585<br>10,5585<br>10, | 5,293<br>67,950<br>249,374<br>21,914<br>162,528<br>64,931<br>290,570<br>6,731<br>95,535<br>101,459<br>21,914<br>64,931<br>465,555<br>277,692<br>277,692<br>23,387<br>92,329<br>5,293<br>67,950<br>681,294<br>277,692<br>23,387<br>92,535<br>17,651<br>92,329<br>101,459  | 54,567<br>98,620<br>(249,374)<br>(21,914)<br>(162,528)<br>(64,931)<br>(145,458)<br>16,926<br>(30,663)<br>(21,914)<br>(64,931)<br>(44,876)<br>(21,914)<br>(64,931)<br>(16,300)<br>(30,663)<br>167,689<br>167,689<br>167,689<br>167,689<br>167,689<br>245,934<br>(16,300)<br>(4,557)<br>(30,663)<br>21,454<br>167,689<br>(44,876)<br>(44,876)<br>(44,876)<br>(44,876)<br>(44,876)<br>(44,876)<br>(44,876)<br>(44,876)<br>(44,876)<br>(44,876)<br>(44,876)<br>(44,876)<br>(44,876)<br>(44,876)<br>(44,876)<br>(44,876)<br>(44,876)<br>(44,876)<br>(44,876)<br>(44,876)<br>(44,876)<br>(44,876)<br>(44,876)<br>(44,876)<br>(44,876)<br>(44,876)<br>(44,876)<br>(44,876)<br>(44,876)<br>(44,876)<br>(44,876)<br>(44,877)<br>(44,876)<br>(44,877)<br>(44,877)<br>(44,877)<br>(44,877)<br>(44,877)<br>(44,877)<br>(44,877)<br>(44,877)<br>(44,877)<br>(44,877)<br>(44,877)<br>(44,877)<br>(44,877)<br>(44,877)<br>(44,877)<br>(44,877)<br>(44,877)<br>(44,877)<br>(44,877)<br>(44,877)<br>(44,877)<br>(44,877)<br>(44,877)<br>(44,877)<br>(44,877)<br>(44,877)<br>(44,877)<br>(44,877)<br>(44,877)<br>(44,877)<br>(44,877)<br>(44,877)<br>(44,877)<br>(44,877)<br>(44,877)<br>(44,877)<br>(44,877)<br>(44,877)<br>(44,877)<br>(44,877)<br>(44,877)<br>(44,877)<br>(44,877)<br>(44,877)<br>(44,877)<br>(44,877)<br>(44,877)<br>(44,877)<br>(44,877)<br>(44,877)<br>(44,877)<br>(44,877)<br>(44,877)<br>(44,877)<br>(44,877)<br>(44,877)<br>(44,877)<br>(44,877)<br>(44,877)<br>(44,877)<br>(44,877)<br>(44,877)<br>(44,877)<br>(44,877)<br>(44,877)<br>(44,877)<br>(44,877)<br>(44,877)<br>(44,877)<br>(44,877)<br>(44,877)<br>(44,877)<br>(44,877)<br>(44,877)<br>(44,877)<br>(44,877)<br>(44,877)<br>(44,877)<br>(44,877)<br>(44,877)<br>(44,877)<br>(44,877)<br>(44,877)<br>(44,877)<br>(44,877)<br>(44,877)<br>(44,877)<br>(44,877)<br>(44,877)<br>(44,877)<br>(44,877)<br>(44,877)<br>(44,877)<br>(44,877)<br>(44,877)<br>(44,877)<br>(44,877)<br>(44,877)<br>(44,877)<br>(44,877)<br>(44,877)<br>(44,877)<br>(44,877)<br>(44,877)<br>(44,877)<br>(44,877)<br>(44,877)<br>(44,877)<br>(44,877)<br>(44,877)<br>(44,877)<br>(44,877)<br>(44,877)<br>(44,877)<br>(44,877)<br>(44,877)<br>(44,877)<br>(44,877)<br>(44,877)<br>(44,877)<br>(44,877)<br>(44,877)<br>(44,877)<br>(44,877)<br>(44,877)<br>(44,877)<br>(44,877)<br>(44,877)<br>(44,877)<br>(44,877)<br>(44,877)<br>(44,877)<br>(44,877)<br>(44,877)<br>(44,877)<br>(44,877)<br>(44,877)<br>(44,877)<br>(44,877)<br>(44,877)<br>(44,877)<br>(44,877)<br>(44,877)<br>(44,877)<br>(44,877)<br>(44,877)  | 91%<br>59%<br>(100%)<br>72%<br>(47%)<br>(79%)<br>(47%)<br>(6%)<br>(47%)<br>64%<br>39%<br>(6%)<br>(24%)<br>(24%)<br>64%<br>(24%)<br>(24%)<br>(24%)<br>(6%)<br>(24%)<br>(24%)<br>64%<br>55%<br>64%<br>(79%)  |
| ympanuchus phasianellus<br>fermivora chrysoptera<br>Vilsonia canadensis | Circ39 = 8, Conifer Bogs and Swamps<br>Mixed Hardwood and Pine (Maple, White Pine,<br>Basswood, etc)<br>White Pine, Mixed White Pine and Red Pine<br>1 habitat<br>No Similar Presettlement Cover Class<br>4 habitats<br>Circ39 = 1-4, Wet Prairie<br>Circ39 = 6<br>Circ39 = 8, Conifer Bogs and Swamps<br>5 habitats<br>Aspen-Birch (trending to Conifers)<br>Circ39 = 8, Conifer Bogs and Swamps<br>5 habitats<br>Aspen-Birch (trending to Conifers)<br>Big Woods - Hardwoods (oak, maple, basswood,<br>hickory)<br>Circ39 = 8, Conifer Bogs and Swamps<br>Mixed Hardwood and Pine (Maple, White Pine,<br>Basswood, etc)<br>White Pine, Mixed White Pine and Red Pine<br>8 habitats<br>Aspen-Birch (trending to Conifers)<br>Big Woods - Hardwoods (oak, maple, basswood,<br>hickory)<br>Circ39 = 6<br>Circ39 = 7, River Bottom Forest<br>Circ39 = 7, River Bottom Forest<br>Circ39 = 7, River Bottom Forest<br>Circ39 = 8, Conifer Bogs and Swamps<br>Jack Pine Barrens and Openings<br>Mixed Hardwood and Pine (Maple, White Pine,  | Forest         Lowland Conifer Forest         Upland Conifer Forest, Pine         3 habitats         Cropland         Developed         Grassland         5 habitats         Marsh         Lowland Shrub         Upland Shrub         Cropland         Grassland         5 habitats         Marsh         Lowland Shrub         Upland Shrub         Cropland         Grassland         3 habitats         Aspen/White Birch         Lowland Shrub         Upland Conifer Forest         5 habitats         Aspen/White Birch         Upland Conifer Forest         5 habitats         Aspen/White Birch         Upland Conifer Forest         Upland Conifer Forest, Pine         8 habitats         Aspen/White Birch         Upland Conifer Forest, Pine         8 habitats         Aspen/White Birch         Upland Deciduous Forest         Lowland Shrub         Lowland Conifer-Deciduous mix, Lowland Deciduous Forest         Lowland Conifer Forest         Lowland Conifer Forest   | 59,860<br>166,570<br>0<br>0<br>145,112<br>23,657<br>64,872<br>56,583<br>0<br>0<br>586,280<br>261,391<br>260,017<br>766,668<br>261,391<br>18,830<br>260,017<br>59,860<br>166,570<br>927,228<br>261,391<br>18,830<br>260,017<br>59,860<br>166,570<br>927,228<br>261,391<br>18,830<br>260,017<br>260,017<br>260,017<br>260,017<br>260,017<br>260,017<br>260,017<br>260,017<br>260,017<br>260,017<br>260,017<br>260,017<br>260,017<br>260,017<br>260,017<br>260,017<br>260,017<br>260,017<br>260,017<br>260,017<br>260,017<br>260,017<br>260,017<br>260,017<br>260,017<br>260,017<br>260,017<br>260,017<br>260,017<br>260,017<br>260,017<br>260,017<br>260,017<br>260,017<br>260,017<br>260,017<br>260,017<br>260,017<br>260,017<br>260,017<br>260,017<br>260,017<br>260,017<br>260,017<br>260,017<br>260,017<br>260,017<br>260,017<br>260,017<br>260,017<br>260,017<br>260,017<br>260,017<br>260,017<br>260,017<br>260,017<br>260,017<br>260,017<br>260,017<br>260,017<br>260,017<br>260,017<br>260,017<br>260,017<br>260,017<br>260,017<br>260,017<br>260,017<br>260,017<br>260,017<br>260,017<br>260,017<br>260,017<br>260,017<br>260,017<br>260,017<br>260,017<br>260,017<br>260,017<br>260,017<br>260,017<br>260,017<br>260,017<br>260,017<br>260,017<br>260,017<br>260,017<br>260,017<br>260,017<br>270,228<br>261,091<br>260,017<br>260,017<br>260,017<br>260,017<br>260,017<br>260,017<br>260,017<br>260,017<br>260,017<br>260,017<br>260,017<br>260,017<br>260,017<br>260,017<br>260,017<br>260,017<br>260,017<br>260,017<br>260,017<br>260,017<br>260,017<br>260,017<br>260,017<br>260,017<br>260,017<br>260,017<br>260,017<br>260,017<br>260,017<br>260,017<br>260,017<br>260,017<br>260,017<br>260,017<br>260,017<br>260,017<br>260,017<br>260,017<br>260,017<br>260,017<br>260,017<br>260,017<br>260,017<br>260,017<br>260,017<br>260,017<br>260,017<br>260,017<br>260,017<br>260,017<br>260,017<br>260,017<br>260,017<br>260,017<br>260,017<br>260,017<br>260,017<br>260,017<br>260,017<br>260,017<br>260,017<br>260,017<br>260,017<br>260,017<br>260,017<br>260,017<br>260,017<br>260,017<br>260,017<br>260,017<br>260,017<br>260,017<br>260,017<br>260,017<br>260,017<br>260,017<br>260,017<br>260,017<br>260,017<br>260,017<br>260,017<br>260,017<br>260,017<br>260,017<br>260,017<br>260,017<br>260,017<br>260,017<br>260,017<br>260,017<br>260,017<br>260,017<br>260,017<br>260,017<br>260,017<br>260,017<br>260,017<br>260,017<br>260,017<br>260,017<br>260,017<br>260,017<br>260,017<br>260,017<br>260,017<br>260,017<br>260,017<br>260,017<br>260,017<br>260,017<br>260,017<br>260,017   | 5,293<br>67,950<br>249,374<br>21,914<br>162,528<br>64,931<br>95,535<br>101,459<br>21,914<br>64,931<br>95,535<br>277,692<br>23,387<br>92,329<br>5,293<br>67,950<br>681,294<br>277,692<br>23,387<br>92,329<br>5,293<br>67,950<br>681,294<br>277,692<br>23,387<br>92,329<br>5,535<br>17,651<br>92,329   | 54,567<br>98,620<br>(249,374)<br>(21,914)<br>(162,528)<br>(64,931)<br>(145,458)<br>16,926<br>(30,663)<br>(44,876)<br>(21,914)<br>(64,931)<br>120,726<br>(16,300)<br>(4,557)<br>167,689<br>54,567<br>98,620<br>245,934<br>(4,557)<br>(30,663)<br>21,454<br>167,689<br>167,689   | 91%<br>59%<br>(100%)<br>72%<br>(47%)<br>(79%)<br>(79%)<br>(79%)<br>64%<br>64%<br>91%<br>64%<br>91%<br>59%<br>27%<br>(24%)<br>(24%)<br>(24%)<br>(24%)<br>(24%)<br>55%<br>64%  |
| ympanuchus phasianellus<br>fermivora chrysoptera<br>Vilsonia canadensis | Circ39 = 8, Conifer Bogs and Swamps<br>Mixed Hardwood and Pine (Maple, White Pine,<br>Basswood, etc)<br>White Pine, Mixed White Pine and Red Pine<br>1 habitat<br>No Similar Presettlement Cover Class<br>4 habitats<br>Circ39 = 1-4, Wet Prairie<br>Circ39 = 6<br>Jack Pine Barrens and Openings<br>No Similar Presettlement Cover Class<br>3 habitats<br>Aspen-Birch (trending to Conifers)<br>Circ39 = 6<br>Circ39 = 8, Conifer Bogs and Swamps<br>5 habitats<br>Aspen-Birch (trending to Conifers)<br>Big Woods - Hardwoods (oak, maple, basswood,<br>hickory)<br>Circ39 = 8, Conifer Bogs and Swamps<br>5 habitats<br>Aspen-Birch (trending to Conifers)<br>Big Woods - Hardwoods (oak, maple, basswood,<br>hickory)<br>Circ39 = 8, Conifer Bogs and Swamps<br>Mixed Hardwood and Pine (Maple, White Pine,<br>Basswood, etc)<br>White Pine, Mixed White Pine and Red Pine<br>8 habitats<br>Aspen-Birch (trending to Conifers)<br>Big Woods - Hardwoods (oak, maple, basswood,<br>hickory)<br>Circ39 = 6, Circ39 = 7, River Bottom Forest<br>Circ39 = 8, Conifer Bogs and Swamps<br>Jack Pine Barrens and Openings   | Forest Lowland Conifer Forest Upland Conifer Forest, Pine 3 habitats Cropland Developed Grassland 5 habitats Lowland Shrub Lowland Shrub Upland Shrub Upland Shrub Cropland 3 habitats Aspen/White Birch Lowland Shrub Upland Deciduous Forest Lowland Conifer Forest Upland Conifer Forest Upland Conifer Forest Lowland Conifer Forest Upland Conifer Forest Lowland Conifer Forest Upland Conifer Forest Lowland Strub   | 59,860<br>166,570<br>0<br>0<br>0<br>145,112<br>23,657<br>64,872<br>56,583<br>0<br>0<br>0<br>261,391<br>18,830<br>260,017<br>766,668<br>261,391<br>18,830<br>166,570<br>927,228<br>260,017<br>18,830<br>18,830<br>18,830<br>18,830<br>18,830<br>18,830<br>18,830<br>18,830<br>18,830<br>18,830<br>18,830<br>18,830<br>18,830<br>18,830<br>18,830<br>18,830<br>18,830<br>18,830<br>18,830<br>18,830<br>18,830<br>18,830<br>18,830<br>18,830<br>18,830<br>18,830<br>18,830<br>18,830<br>18,830<br>18,830<br>18,830<br>18,830<br>18,830<br>18,830<br>18,830<br>18,830<br>18,830<br>18,830<br>18,830<br>18,830<br>18,830<br>18,830<br>18,830<br>18,830<br>18,830<br>18,830<br>18,830<br>18,830<br>18,830<br>18,830<br>18,830<br>18,830<br>18,830<br>18,830<br>18,830<br>18,830<br>18,830<br>18,830<br>18,830<br>18,830<br>18,830<br>18,830<br>18,830<br>18,830<br>18,830<br>18,830<br>18,830<br>18,830<br>18,830<br>18,830<br>18,830<br>18,830<br>18,830<br>18,830<br>18,830<br>18,830<br>18,830<br>18,830<br>18,830<br>18,830<br>18,830<br>18,830<br>18,830<br>18,830<br>18,830<br>18,830<br>18,830<br>18,830<br>18,830<br>18,830<br>18,830<br>18,830<br>18,830<br>18,830<br>18,830<br>18,830<br>18,830<br>18,830<br>18,830<br>18,830<br>18,830<br>18,830<br>18,830<br>18,830<br>18,830<br>18,830<br>18,830<br>18,830<br>18,830<br>18,830<br>18,830<br>18,830<br>18,830<br>18,830<br>18,830<br>18,830<br>18,830<br>18,830<br>18,830<br>18,830<br>18,830<br>18,830<br>18,830<br>18,830<br>18,830<br>18,830<br>18,830<br>18,830<br>18,830<br>18,830<br>18,830<br>18,830<br>18,830<br>18,830<br>18,830<br>18,830<br>18,830<br>18,830<br>18,830<br>18,830<br>18,830<br>18,830<br>18,830<br>18,830<br>18,830<br>18,830<br>18,830<br>18,830<br>18,830<br>18,830<br>18,830<br>18,830<br>18,830<br>18,830<br>18,830<br>18,830<br>18,830<br>18,830<br>18,830<br>18,830<br>18,830<br>18,830<br>18,830<br>18,830<br>18,830<br>18,830<br>18,830<br>18,830<br>18,830<br>18,830<br>18,830<br>18,830<br>18,830<br>18,830<br>10,5583<br>10,5583<br>10,5583<br>10,5583<br>10,5583<br>10,5583<br>10,5583<br>10,5583<br>10,5583<br>10,5583<br>10,5583<br>10,5583<br>10,5583<br>10,5583<br>10,5583<br>10,5583<br>10,5583<br>10,5583<br>10,5583<br>10,5583<br>10,5583<br>10,5583<br>10,5583<br>10,5583<br>10,5583<br>10,5583<br>10,5583<br>10,5583<br>10,5583<br>10,5583<br>10,5583<br>10,5583<br>10,5583<br>10,5583<br>10,5583<br>10,5583<br>10,5583<br>10,5583<br>10,5583<br>10,5583<br>10,5583<br>10,5583<br>10,5583<br>10,5583<br>10,5583<br>10,5583<br>10,5583<br>10,5583<br>10,5583<br>10,5585<br>10,5585<br>10,5585<br>10,5583<br>10,5585<br>10,5585<br>10,5585<br>10, | 5,293<br>67,950<br>249,374<br>21,914<br>162,528<br>64,931<br>290,570<br>6,731<br>95,535<br>101,459<br>21,914<br>64,931<br>465,555<br>277,692<br>277,692<br>23,387<br>92,329<br>5,293<br>67,950<br>681,294<br>277,692<br>23,387<br>92,535<br>17,651<br>92,329<br>101,459  | 54,567<br>98,620<br>(249,374)<br>(21,914)<br>(162,528)<br>(64,931)<br>(145,458)<br>16,926<br>(30,663)<br>(21,914)<br>(64,931)<br>(44,876)<br>(21,914)<br>(64,931)<br>(16,300)<br>(30,663)<br>167,689<br>167,689<br>167,689<br>167,689<br>167,689<br>245,934<br>(16,300)<br>(4,557)<br>(30,663)<br>21,454<br>167,689<br>(44,876)<br>(44,876)<br>(44,876)<br>(44,876)<br>(44,876)<br>(44,876)<br>(44,876)<br>(44,876)<br>(44,876)<br>(44,876)<br>(44,876)<br>(44,876)<br>(44,876)<br>(44,876)<br>(44,876)<br>(44,876)<br>(44,876)<br>(44,876)<br>(44,876)<br>(44,876)<br>(44,876)<br>(44,876)<br>(44,876)<br>(44,876)<br>(44,876)<br>(44,876)<br>(44,876)<br>(44,876)<br>(44,876)<br>(44,876)<br>(44,876)<br>(44,877)<br>(44,876)<br>(44,877)<br>(44,877)<br>(44,877)<br>(44,877)<br>(44,877)<br>(44,877)<br>(44,877)<br>(44,877)<br>(44,877)<br>(44,877)<br>(44,877)<br>(44,877)<br>(44,877)<br>(44,877)<br>(44,877)<br>(44,877)<br>(44,877)<br>(44,877)<br>(44,877)<br>(44,877)<br>(44,877)<br>(44,877)<br>(44,877)<br>(44,877)<br>(44,877)<br>(44,877)<br>(44,877)<br>(44,877)<br>(44,877)<br>(44,877)<br>(44,877)<br>(44,877)<br>(44,877)<br>(44,877)<br>(44,877)<br>(44,877)<br>(44,877)<br>(44,877)<br>(44,877)<br>(44,877)<br>(44,877)<br>(44,877)<br>(44,877)<br>(44,877)<br>(44,877)<br>(44,877)<br>(44,877)<br>(44,877)<br>(44,877)<br>(44,877)<br>(44,877)<br>(44,877)<br>(44,877)<br>(44,877)<br>(44,877)<br>(44,877)<br>(44,877)<br>(44,877)<br>(44,877)<br>(44,877)<br>(44,877)<br>(44,877)<br>(44,877)<br>(44,877)<br>(44,877)<br>(44,877)<br>(44,877)<br>(44,877)<br>(44,877)<br>(44,877)<br>(44,877)<br>(44,877)<br>(44,877)<br>(44,877)<br>(44,877)<br>(44,877)<br>(44,877)<br>(44,877)<br>(44,877)<br>(44,877)<br>(44,877)<br>(44,877)<br>(44,877)<br>(44,877)<br>(44,877)<br>(44,877)<br>(44,877)<br>(44,877)<br>(44,877)<br>(44,877)<br>(44,877)<br>(44,877)<br>(44,877)<br>(44,877)<br>(44,877)<br>(44,877)<br>(44,877)<br>(44,877)<br>(44,877)<br>(44,877)<br>(44,877)<br>(44,877)<br>(44,877)<br>(44,877)<br>(44,877)<br>(44,877)<br>(44,877)<br>(44,877)<br>(44,877)<br>(44,877)<br>(44,877)<br>(44,877)<br>(44,877)<br>(44,877)<br>(44,877)<br>(44,877)<br>(44,877)<br>(44,877)<br>(44,877)<br>(44,877)<br>(44,877)<br>(44,877)<br>(44,877)<br>(44,877)<br>(44,877)<br>(44,877)<br>(44,877)<br>(44,877)<br>(44,877)<br>(44,877)<br>(44,877)<br>(44,877)<br>(44,877)<br>(44,877)<br>(44,877)<br>(44,877)<br>(44,877)<br>(44,877)<br>(44,877)<br>(44,877)<br>(44,877)<br>(44,877)<br>(44,877)<br>(44,877)<br>(44,877)<br>(44,877)  | 91%<br>59%<br>(100%)<br>72%<br>(47%)<br>(79%)<br>(47%)<br>(6%)<br>(47%)<br>64%<br>39%<br>(6%)<br>(24%)<br>(24%)<br>64%<br>(24%)<br>(24%)<br>(24%)<br>(6%)<br>(24%)<br>(24%)<br>64%<br>55%<br>64%<br>(79%)  |
| ympanuchus phasianellus<br>fermivora chrysoptera<br>Vilsonia canadensis | Circ39 = 8, Conifer Bogs and Swamps<br>Mixed Hardwood and Pine (Maple, White Pine,<br>Basswood, etc)<br>White Pine, Mixed White Pine and Red Pine<br>1 habitat<br>No Similar Presettlement Cover Class<br>4 habitats<br>Circ39 = 1-4, Wet Prairie<br>Circ39 = 1-4, Wet Prairie<br>Circ39 = 6<br>Jack Pine Barrens and Openings<br>No Similar Presettlement Cover Class<br>3 habitats<br>Aspen-Birch (trending to Conifers)<br>Circ39 = 6<br>Circ39 = 6, Conifer Bogs and Swamps<br>5 habitats<br>Aspen-Birch (trending to Conifers)<br>Circ39 = 8, Conifer Bogs and Swamps<br>5 habitats<br>Aspen-Birch (trending to Conifers)<br>Big Woods - Hardwoods (oak, maple, basswood,<br>hickory)<br>Circ39 = 8, Conifer Bogs and Swamps<br>Mixed Hardwood and Pine (Maple, White Pine,<br>Basswood, etc)<br>White Pine, Mixed White Pine and Red Pine<br>8 habitats<br>Aspen-Birch (trending to Conifers)<br>Big Woods - Hardwoods (oak, maple, basswood,<br>hickory)<br>Circ39 = 6<br>Circ39 = 7, River Bottom Forest<br>Circ39 = 8, Conifer Bogs and Swamps<br>Jack Pine Barrens and Openings<br>Mixed Hardwood and Pine (Maple, White Pine,<br>Basswood, etc)<br>White Pine, Mixed White Pine and Red Pine<br>Big Woods - Hardwoods (oak, maple, basswood,<br>hickory)<br>Circ39 = 6<br>Circ39 = 7, River Bottom Forest<br>Circ39 = 8, Conifer Bogs and Swamps<br>Jack Pine Barrens and Openings<br>Mixed Hardwood and Pine (Maple, White Pine,<br>Basswood, etc)<br>White Pine, Mixed White Pine and Red Pine<br>1 habitet | Forest         Lowland Conifer Forest         Upland Conifer Forest, Pine         3 habitats         Cropland         Developed         Grassland         S habitats         Marsh         Lowland Shrub         Upland Shrub         Cropland         Grassland         S habitats         Marsh         Lowland Shrub         Upland Shrub         Cropland         Grassland         3 habitats         Aspen/White Birch         Lowland Conifer Forest         5 habitats         Aspen/White Birch         Upland Deciduous Forest         Upland Conifer Forest, Pine         8 habitats         Aspen/White Birch         Upland Conifer Forest, Pine         8 habitats         Aspen/White Birch         Upland Conifer-Deciduous mix         Upland Deciduous Forest         Lowland Shrub         Lowland Shrub         Upland Conifer-Forest, Pine         8 habitats         Aspen/White Birch         Upland Conifer-Deciduous mix, Lowland Deciduous         Lowland Shrub         Upland Conif  | 59,860           166,570           0           0           0           145,112           23,657           64,872           56,583           0           0           0           0           0           0           56,583           0           586,280           280,017           766,668           766,669           260,017           59,860           166,570           260,017           56,583           9,105           260,017           56,583           9,105           260,017           56,583           59,860           166,570           522,930  | 5,293<br>67,950<br>249,374<br>21,914<br>162,528<br>64,931<br>95,535<br>101,459<br>21,914<br>465,555<br>277,692<br>23,387<br>92,329<br>5,293<br>67,950<br>67,950<br>556,937   | 54,567<br>98,620<br>(249,374)<br>(21,914)<br>(162,528)<br>(64,931)<br>(145,458)<br>16,926<br>(30,663)<br>(44,876)<br>(21,914)<br>(64,931)<br>120,726<br>(16,300)<br>(4,557)<br>167,689<br>54,557<br>98,620<br>(44,876)<br>21,454<br>167,689<br>167,689<br>54,557<br>98,620<br>(43,106)   | 91%<br>59%<br>(100%)<br>72%<br>(47%)<br>(79%)<br>21%<br>(6%)<br>(47%)<br>64%<br>91%<br>64%<br>91%<br>59%<br>(6%)<br>(24%)<br>(47%)<br>55%<br>64%<br>(79%)<br>91%<br>59%<br>(6%)<br>(47%)<br>59%<br>(6%)<br>(47%)<br>59%<br>(6%)<br>(24%)<br>(5%)<br>(24%)<br>(5%)<br>(24%)<br>(24%)<br>(6%)<br>(24%)<br>(24%)<br>(24%)<br>(24%)<br>(24%)<br>(24%)<br>(24%)<br>(24%)<br>(24%)<br>(24%)<br>(24%)<br>(24%)<br>(24%)<br>(24%)<br>(24%)<br>(24%)<br>(24%)<br>(24%)<br>(24%)<br>(24%)<br>(24%)<br>(24%)<br>(24%)<br>(24%)<br>(24%)<br>(24%)<br>(24%)<br>(24%)<br>(24%)<br>(24%)<br>(24%)<br>(24%)<br>(24%)<br>(24%)<br>(24%)<br>(24%)<br>(24%)<br>(24%)<br>(24%)<br>(24%)<br>(24%)<br>(24%)<br>(24%)<br>(24%)<br>(24%)<br>(5%)<br>(24%)<br>(24%)<br>(5%)<br>(24%)<br>(24%)<br>(5%)<br>(24%)<br>(24%)<br>(5%)<br>(24%)<br>(5%)<br>(24%)<br>(24%)<br>(5%)<br>(24%)<br>(24%)<br>(5%)<br>(24%)<br>(24%)<br>(5%)<br>(24%)<br>(24%)<br>(5%)<br>(24%)<br>(24%)<br>(5%)<br>(24%)<br>(24%)<br>(24%)<br>(24%)<br>(24%)<br>(24%)<br>(24%)<br>(24%)<br>(24%)<br>(24%)<br>(24%)<br>(24%)<br>(24%)<br>(24%)<br>(24%)<br>(24%)<br>(24%)<br>(24%)<br>(24%)<br>(24%)<br>(24%)<br>(24%)<br>(24%)<br>(24%)<br>(24%)<br>(24%)<br>(24%)<br>(24%)<br>(24%)<br>(25%)<br>(24%)<br>(24%)<br>(25%)<br>(24%)<br>(25%)<br>(24%)<br>(25%)<br>(24%)<br>(25%)<br>(26%)<br>(26%)<br>(26%)<br>(26%)<br>(26%)<br>(26%)<br>(26%)<br>(26%)<br>(26%)<br>(26%)<br>(26%)<br>(26%)<br>(26%)<br>(26%)<br>(26%)<br>(26%)<br>(26%)<br>(26%)<br>(26%)<br>(26%)<br>(26%)<br>(26%)<br>(26%)<br>(26%)<br>(26%)<br>(26%)<br>(26%)<br>(26%)<br>(26%)<br>(26%)<br>(26%)<br>(26%)<br>(26%)<br>(26%)<br>(26%)<br>(26%)<br>(26%)<br>(26%)<br>(26%)<br>(26%)<br>(26%)<br>(26%)<br>(26%)<br>(26%)<br>(26%)<br>(26%)<br>(26%)<br>(26%)<br>(26%)<br>(26%)<br>(26%)<br>(26%)<br>(26%)<br>(26%)<br>(26%)<br>(26%)<br>(26%)<br>(26%)<br>(26%)<br>(26%)<br>(26%)<br>(26%)<br>(26%)<br>(26%)<br>(26%)<br>(26%)<br>(26%)<br>(26%)<br>(26%)<br>(26%)<br>(26%)<br>(26%)<br>(26%)<br>(26%)<br>(26%)<br>(26%)<br>(26%)<br>(26%)<br>(26%)<br>(26%)<br>(26%)<br>(26%)<br>(26%)<br>(26%)<br>(26%)<br>(26%)<br>(26%)<br>(26%)<br>(26%)<br>(26%)<br>(26%)<br>(26%)<br>(26%)<br>(26%)<br>(26%)<br>(26%)<br>(26%)<br>(26%)<br>(26%)<br>(26%)<br>(26%)<br>(26%)<br>(26%)<br>(26%)<br>(26%)<br>(26%)<br>(26%)<br>(26%)<br>(26%)<br>(26%)<br>(26%)<br>(26%)<br>(26%)<br>(26%)<br>(26%)<br>(26%)<br>(26%)<br>(26%)<br>(26%)<br>(26%)<br>(26%)<br>(26%)<br>(26%)<br>(26%)<br>(26%)<br>(26%)<br>(26%)<br>(26%)<br>(26%)<br>(26%)<br>(26%)<br>(26%)<br>(26%)<br>(26%)<br>(26%)<br>(26%)<br>(26%)<br>(26%)<br>(26%)<br>(26%)<br>(26%)<br>(26%)<br>(26%)<br>(26%)<br>(26%)<br>(26%)<br>(26%)<br>(26%)<br>(26%)<br>(26%)<br>(26%)<br>(26%)   |
| ympanuchus phasianellus<br>/ermivora chrysoptera<br>Vilsonia canadensis | Circ39 = 8, Conifer Bogs and Swamps<br>Mixed Hardwood and Pine (Maple, White Pine,<br>Basswood, etc)<br>White Pine, Mixed White Pine and Red Pine<br>1 habitat<br>No Similar Presettlement Cover Class<br>4 habitats<br>Circ39 = 1-4, Wet Prairie<br>Circ39 = 6<br>Jack Pine Barrens and Openings<br>No Similar Presettlement Cover Class<br>3 habitats<br>Aspen-Birch (trending to Conifers)<br>Circ39 = 6<br>Circ39 = 6<br>Circ39 = 8, Conifer Bogs and Swamps<br>5 habitats<br>Aspen-Birch (trending to Conifers)<br>Big Woods - Hardwoods (oak, maple, basswood,<br>hickory)<br>Circ39 = 8, Conifer Bogs and Swamps<br>Mixed Hardwood and Pine (Maple, White Pine,<br>Basswood, etc)<br>White Pine, Mixed White Pine and Red Pine<br>8 habitats<br>Aspen-Birch (trending to Conifers)<br>Big Woods - Hardwoods (oak, maple, basswood,<br>hickory)<br>Circ39 = 8, Conifer Bogs and Swamps<br>Mixed Hardwood and Pine (Maple, White Pine,<br>Basswood, etc)<br>White Pine, Barrens and Openings<br>Mixed Hardwood and Pine (Maple, White Pine,<br>Basswood, etc)<br>White Pine, Mixed White Pine and Red Pine<br>1 habitat   | Forest Lowland Conifer Forest Upland Conifer Forest, Pine 3 habitats Cropland Developed Grassland Shrub Lowland Shrub Upland Shrub Upland Shrub Cropland Cropland Grassland 3 habitats Aspen/White Birch Lowland Shrub Lowland Shrub Lowland Conifer Forest 5 habitats Aspen/White Birch Upland Deciduous Forest Upland Conifer Forest Lowland Conifer Forest Upland Conifer Forest Lowland Conifer Forest Upland Conifer Forest Upland Conifer Forest Upland Conifer Forest Lowland Conifer Forest Upland Conifer Forest Upland Conifer Forest Lowland Conifer Forest Upland Conifer Forest Upland Conifer Forest Lowland Conifer Forest Upland Conifer Fores | 59,860<br>166,570<br>0<br>0<br>0<br>145,112<br>23,657<br>64,872<br>56,583<br>0<br>0<br>261,391<br>260,017<br>766,668<br>261,391<br>18,830<br>260,017<br>59,860<br>166,570<br>927,228<br>261,391<br>18,830<br>166,570<br>927,228<br>260,017<br>56,583<br>59,860<br>166,570<br>52,260<br>52,260<br>52,223  | 5,293<br>67,950<br>249,374<br>21,914<br>162,528<br>64,931<br>290,570<br>6,731<br>95,535<br>21,914<br>64,931<br>465,555<br>277,692<br>23,387<br>92,329<br>5,293<br>67,950<br>681,294<br>27,692<br>23,387<br>95,535<br>17,651<br>92,329<br>101,459<br>5,293<br>67,950<br>681,294<br>27,692<br>23,387<br>95,535<br>17,651<br>92,329<br>101,459<br>5,293 | 54,567<br>98,620<br>(249,374)<br>(21,914)<br>(162,528)<br>(64,931)<br>(145,458)<br>16,926<br>(30,663)<br>(21,914)<br>(44,876)<br>(44,876)<br>(44,876)<br>167,689<br>167,689<br>167,689<br>54,567<br>98,620<br>245,934<br>(16,300)<br>(4,557)<br>(30,663)<br>21,454<br>167,689<br>(44,876)<br>54,567<br>98,620<br>(44,876)<br>54,567<br>98,620<br>(44,876)<br>54,567<br>98,620<br>(43,110)<br>(4,311)   | 91%<br>59%<br>(100%)<br>72%<br>(47%)<br>(79%)<br>(47%)<br>64%<br>39%<br>(6%)<br>(24%)<br>(24%)<br>64%<br>91%<br>59%<br>(24%)<br>(24%)<br>(47%)<br>55%<br>64%<br>(79%)<br>91%<br>59%<br>(3%)<br>(8%)  |
| ympanuchus phasianellus<br>ermivora chrysoptera<br>Vilsonia canadensis  | Circ39 = 8, Conifer Bogs and Swamps<br>Mixed Hardwood and Pine (Maple, White Pine,<br>Basswood, etc)<br>White Pine, Mixed White Pine and Red Pine<br>1 habitat<br>No Similar Presettlement Cover Class<br>4 habitats<br>Circ39 = 1-4, Wet Prairie<br>Circ39 = 1-4, Wet Prairie<br>Circ39 = 6<br>Jack Pine Barrens and Openings<br>No Similar Presettlement Cover Class<br>3 habitats<br>Aspen-Birch (trending to Conifers)<br>Circ39 = 6<br>Circ39 = 6, Conifer Bogs and Swamps<br>5 habitats<br>Aspen-Birch (trending to Conifers)<br>Circ39 = 8, Conifer Bogs and Swamps<br>5 habitats<br>Aspen-Birch (trending to Conifers)<br>Big Woods - Hardwoods (oak, maple, basswood,<br>hickory)<br>Circ39 = 8, Conifer Bogs and Swamps<br>Mixed Hardwood and Pine (Maple, White Pine,<br>Basswood, etc)<br>White Pine, Mixed White Pine and Red Pine<br>8 habitats<br>Aspen-Birch (trending to Conifers)<br>Big Woods - Hardwoods (oak, maple, basswood,<br>hickory)<br>Circ39 = 6<br>Circ39 = 7, River Bottom Forest<br>Circ39 = 8, Conifer Bogs and Swamps<br>Jack Pine Barrens and Openings<br>Mixed Hardwood and Pine (Maple, White Pine,<br>Basswood, etc)<br>White Pine, Mixed White Pine and Red Pine<br>Big Woods - Hardwoods (oak, maple, basswood,<br>hickory)<br>Circ39 = 6<br>Circ39 = 7, River Bottom Forest<br>Circ39 = 8, Conifer Bogs and Swamps<br>Jack Pine Barrens and Openings<br>Mixed Hardwood and Pine (Maple, White Pine,<br>Basswood, etc)<br>White Pine, Mixed White Pine and Red Pine<br>1 habitet | Forest         Lowland Conifer Forest         Upland Conifer Forest, Pine         3 habitats         Cropland         Developed         Grassland         S habitats         Marsh         Lowland Shrub         Upland Shrub         Cropland         Grassland         S habitats         Marsh         Lowland Shrub         Upland Shrub         Cropland         Grassland         3 habitats         Aspen/White Birch         Lowland Conifer Forest         5 habitats         Aspen/White Birch         Upland Deciduous Forest         Upland Conifer Forest, Pine         8 habitats         Aspen/White Birch         Upland Conifer Forest, Pine         8 habitats         Aspen/White Birch         Upland Conifer-Deciduous mix         Upland Deciduous Forest         Lowland Shrub         Lowland Shrub         Upland Conifer-Forest, Pine         8 habitats         Aspen/White Birch         Upland Conifer-Deciduous mix, Lowland Deciduous         Lowland Shrub         Upland Conif  | 59,860           166,570           0           0           0           145,112           23,657           64,872           56,583           0           0           0           0           0           0           56,583           0           586,280           280,017           766,668           766,669           260,017           59,860           166,570           260,017           56,583           9,105           260,017           56,583           9,105           260,017           56,583           59,860           166,570           522,930  | 5,293<br>67,950<br>249,374<br>21,914<br>162,528<br>64,931<br>95,535<br>101,459<br>21,914<br>465,555<br>277,692<br>23,387<br>92,329<br>5,293<br>67,950<br>67,950<br>556,937   | 54,567<br>98,620<br>(249,374)<br>(21,914)<br>(162,528)<br>(64,931)<br>(145,458)<br>16,926<br>(30,663)<br>(44,876)<br>(21,914)<br>(64,931)<br>120,726<br>(16,300)<br>(4,557)<br>167,689<br>54,557<br>98,620<br>(44,876)<br>21,454<br>167,689<br>167,689<br>54,557<br>98,620<br>(43,106)   | 91%<br>59%<br>(100%)<br>72%<br>(47%)<br>(79%)<br>21%<br>(6%)<br>(47%)<br>64%<br>91%<br>64%<br>91%<br>59%<br>(6%)<br>(24%)<br>(24%)<br>(6%)<br>(24%)<br>(47%)<br>55%<br>64%<br>(79%)<br>91%<br>59%<br>(3%)  |

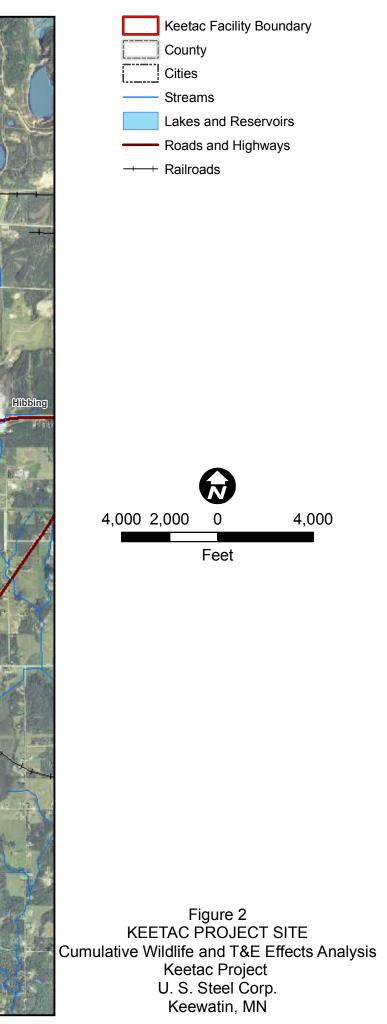
|                                |   |   | Pre-  | Current   |  | Percent lost                                |
|--------------------------------|---|---|---|---|--|---|
|                                |   |   | development   | Condition   | Acres Lost   | (Percent                                    |
| Species Scientific Name        | Predevelopment Landcover  | Current Conditions Landcover  | Acres   | Acres   | (acres gained)   | gained)                                     |
| Coregonus zenithicus           | 1 habitat   | 1 habitat   | 52,293  | 56,604  | (4,311)  | (8%)  |
|                                | Circ39 = 5, Circ39 = 90, Lakes  | Aquatic   | 52,293  | 56,604  | (4,311)  | (8%)  |
| Cottus ricei                   | 1 habitat   | 1 habitat   | 52,293  | 56,604  | (4,311)  | (8%)  |
| Couesius plumbeus              | Circ39 = 5, Circ39 = 90, Lakes<br>1 habitat   | Aquatic<br>1 habitat  | 52,293<br>52,293  | 56,604<br>56,604  | (4,311)<br>(4,311)   | (8%)  |
| Couesius plumbeus              | Circ39 = 5, Circ39 = 90, Lakes  | Aquatic   | 52,293  | 56,604  | (4,311)  | (8%)  |
| Etheostoma microperca          | 1 habitat   | 1 habitat   | 52,293  | 56,604  | (4,311)  | (8%)  |
|                                | Circ39 = 5, Circ39 = 90, Lakes  | Aquatic   | 52,293  | 56,604  | (4,311)  | (8%)  |
| Ichthyomyzon fossor            | 1 habitat   | 1 habitat   | 52,293  | 56,604  | (4,311)  | (8%)  |
|                                | Circ39 = 5, Circ39 = 90, Lakes  | Aquatic   | 52,293  | 56,604  | (4,311)  | (8%)  |
| Lepomis megalotis              | 1 habitat   | 1 habitat   | 52,293  | 56,604  | (4,311)  | (8%)  |
|                                | Circ39 = 5, Circ39 = 90, Lakes  | Aquatic   | 52,293  | 56,604  | (4,311)  | (8%)  |
| Moxostoma valenciennesi        | 1 habitat   | 1 habitat   | 52,293  | 56,604  | (4,311)  | (8%)  |
| N-Annala and annala            | Circ39 = 5, Circ39 = 90, Lakes  | Aquatic<br>1 habitat  | 52,293  | 56,604  | (4,311)  | (8%)  |
| Notropis anogenus              | 1 habitat<br>Circ39 = 5, Circ39 = 90, Lakes   | Aquatic   | 52,293<br>52,293  | 56,604<br>56,604  | (4,311)<br>(4,311)   | (8%)<br>(8%)                                |
| Insects                        | 8 habitats  | 8 habitats  | 2,239,811   | 1,702,236   | 537,575  | 24%   |
| Caraclea vertreesi             | 1 habitat   | 1 habitat   | 52,293  | 56,604  | (4,311)  | (8%)  |
|                                | Circ39 = 5, Circ39 = 90, Lakes  | Aquatic   | 52,293  | 56,604  | (4,311)  | (8%)  |
| Cicindela denikei              | 4 habitats  | 4 habitats  | 487,821   | 513,462   | (25,642)   | (5%)  |
|                                | Aspen-Birch (trending to Conifers)  | Aspen/White Birch   | 261,391   | 277,692   | (16,300)   | (6%)  |
|                                | Mixed Hardwood and Pine (Maple, White Pine,   | Upland Conifer-Deciduous mix  | 59,860  | 5,293   | 54,567   | 91%   |
|                                | Basswood, etc)  |   |   |   |  |   |
|                                | No Similar Presettlement Cover Class  | Developed   | 0   | 162,528   | (162,528)  |   |
|                                | White Pine, Mixed White Pine and Red Pine   | Upland Conifer Forest, Pine   | 166,570   | 67,950  | 98,620   | 59%   |
| Enidemia entreatte i i i       | ia O hahitata   | 0 habitata  | 204.000   | 107 000   | 107.000  | 400/  |
| Epidemia epixanthe michiganens |   | 2 habitats  | 324,889   | 187,863   | 137,026  | 42%   |
|                                | Circ39 = 6  | Lowland Shrub   | 64,872  | 95,535  | (30,663)   | (47%)                                       |
| Erebia disa mancinus           | Circ39 = 8, Conifer Bogs and Swamps 1 habitat   | Lowland Conifer Forest 1 habitat  | 260,017<br>260,017  | 92,329<br>92,329  | 167,689<br>167,689   | 64%<br>64%                                  |
|                                | Circ39 = 8, Conifer Bogs and Swamps   | Lowland Conifer Forest  | 260,017   | 92,329  | 167,689  | 64%   |
| Hesperia leonardus leonardus   | 1 habitat   | 1 habitat   | 56,583  | 101,459   | (44,876)   | (79%)                                       |
| .,                             | Jack Pine Barrens and Openings  | Upland Shrub  | 56,583  | 101,459   | (44,876)   | (79%)                                       |
| Lycaeides idas nabokovi        | 3 habitats  | 3 habitats  | 283,012   | 174,701   | 108,311  | 38%   |
| -                              | Jack Pine Barrens and Openings  | Upland Shrub  | 56,583  | 101,459   | (44,876)   | (79%)                                       |
|                                | Mixed Hardwood and Pine (Maple, White Pine,   | Upland Conifer-Deciduous mix  | 59,860  | 5,293   | 54,567   | 91%   |
|                                | Basswood, etc)  |   |   |   |  |   |
|                                | White Pine, Mixed White Pine and Red Pine   | Upland Conifer Forest, Pine   | 166,570   | 67,950  | 98,620   | 59%   |
| Oeneis macounii                | 2 habitats  | 2 habitats  | 226,429   | 73,242  | 153,187  | 68%   |
|                                | Mixed Hardwood and Pine (Maple, White Pine,   | Upland Conifer-Deciduous mix  | 59,860  | 5,293   | 54,567   | 91%   |
|                                | Basswood, etc)<br>White Pine, Mixed White Pine and Red Pine   | Upland Conifer Forest, Pine   | 166,570   | 67,950  | 98,620   | 59%   |
| Oxyethira ecornuta             | 1 habitat   | 1 habitat   | 52,293  | 56,604  | (4,311)  | (8%)  |
| oxyelima econtata              | Circ39 = 5, Circ39 = 90, Lakes  | Aquatic   | 52,293  | 56,604  | (4,311)  | (8%)  |
| Oxyethira itascae              | 1 habitat   | 1 habitat   | 52,293  | 56,604  | (4,311)  | (8%)  |
|                                | Circ39 = 5, Circ39 = 90, Lakes  | Aquatic   | 52,293  | 56,604  | (4,311)  | (8%)  |
| Phyciodes batesii              | 3 habitats  | 3 habitats  | 283,012   | 174,701   | 108,311  | 38%   |
|                                | Jack Pine Barrens and Openings  | Upland Shrub  | 56,583  | 101,459   | (44,876)   | (79%)                                       |
|                                | Mixed Hardwood and Pine (Maple, White Pine,   | Upland Conifer-Deciduous mix  | 59,860  | 5,293   | 54,567   | 91%   |
|                                | Basswood, etc)  |   |   |   |  |   |
|                                | White Pine, Mixed White Pine and Red Pine   | Upland Conifer Forest, Pine   | 166,570   | 67,950  | 98,620   | 59%   |
| Polycentropus milaca           | 1 habitat   | 1 habitat   | 52,293  | 56,604  | (4,311)  | (8%)  |
| Durana contouroso froilo       | Circ39 = 5, Circ39 = 90, Lakes  | Aquatic   | 52,293  | 56,604  | (4,311)  | (8%)  |
| Pyrgus centaureae freija       | 1 habitat<br>Jack Pine Barrens and Openings   | 1 habitat<br>Upland Shrub   | 56,583<br>56,583  | 101,459<br>101,459  | (44,876)<br>(44,876)   | (79%)<br>(79%)                              |
| Setodes guttatus               | 1 habitat   | 1 habitat   | 52,293  | 56,604  | (4,311)  | (8%)  |
| colouco gunalao                | Circ39 = 5, Circ39 = 90, Lakes  | Aquatic   | 52,293  | 56,604  | (4,311)  | (8%)  |
| Mammals                        | 10 habitats   | 12 habitats   | 5,730,965   | 4,916,637   | 814,327  | 14%   |
| Canis lupus                    | 9 habitats  | 10 habitats   | 911,780   | 757,220   | 154,561  | 17%   |
|                                | Aspen-Birch (trending to Conifers)  | Aspen/White Birch   | 261,391   | 277,692   | (16,300)   | (6%)  |
|                                | Big Woods - Hardwoods (oak, maple, basswood,  | Upland Deciduous Forest   | 18,830  | 23,387  | (4,557)  | (24%)                                       |
|                                | hickory)  |   |   |   |  |   |
|                                | Circ39 = 1-4, Wet Prairie   | Marsh   | 23,657  | 6,731   | 16,926   | 72%   |
|                                | Circ39 = 6  | Lowland Shrub   | 64,872  | 95,535  | (30,663)   | (47%)                                       |
|                                | Circ39 = 8, Conifer Bogs and Swamps   | Lowland Conifer Forest<br>Upland Shrub  | 260,017   | 92,329<br>101,459   | 167,689  | (79%)                                       |
|                                | Jack Pine Barrens and Openings<br>Mixed Hardwood and Pine (Maple, White Pine,   | Upland Conifer-Deciduous mix  | 56,583<br>59,860  | 5,293   | (44,876)<br>54,567   | (79%)<br>91%                                |
|                                | Basswood, etc)  |   | 33,000  | 5,295   | 34,307   | 3176  |
|                                | No Similar Presettlement Cover Class  | Cropland  | 0   | 21,914  | (21,914)   |   |
|                                |   | Grassland   | 0   | 64,931  | (64,931)   |   |
|                                | White Pine, Mixed White Pine and Red Pine   | Upland Conifer Forest, Pine   | 166,570   | 67,950  | 98,620   | 59%   |
| Lynx canadensis                | 8 habitats  | 8 habitats  | 927,228   | 681,294   | 245,934  | 27%   |
|                                | Aspen-Birch (trending to Conifers)  | Aspen/White Birch   | 261,391   | 277,692   | (16,300)   | (6%)  |
|                                | Big Woods - Hardwoods (oak, maple, basswood,  | Upland Deciduous Forest   | 18,830  | 23,387  | (4,557)  | (24%)                                       |
|                                | hickory)  | Laudand Ohmite  | 04.070  | 05 505  | (00.000)   | (470)                                       |
|                                | Circ39 = 6  | Lowland Shrub   | 64,872  | 95,535  | (30,663)   | (47%)                                       |
|                                | Circ39 = 7, River Bottom Forest   | Lowland Conifer-Deciduous mix, Lowland Deciduous<br>Forest  | 39,105  | 17,651  | 21,454   | 55%   |
|                                |   | 101031  | 000.047   | 92,329  | 167,689  | 64%   |
|                                | Circ39 = 8. Conifer Bogs and Swamps   | Lowland Conifer Forest  |   |   | ,  | (79%)                                       |
|                                | Circ39 = 8, Conifer Bogs and Swamps<br>Jack Pine Barrens and Openings   | Lowland Conifer Forest<br>Upland Shrub  | 260,017<br>56,583   |   | (44,876)   |   |
|                                | Circ39 = 8, Conifer Bogs and Swamps<br>Jack Pine Barrens and Openings<br>Mixed Hardwood and Pine (Maple, White Pine,  |   | 56,583<br>59,860  | 101,459<br>5,293  | (44,876)<br>54,567   | 91%   |
|                                | Jack Pine Barrens and Openings  | Upland Shrub  | 56,583<br>59,860  | 101,459   |  |   |
|                                | Jack Pine Barrens and Openings<br>Mixed Hardwood and Pine (Maple, White Pine,   | Upland Shrub  | 56,583<br>59,860<br>166,570   | 101,459<br>5,293<br>67,950  | 54,567<br>98,620   |   |
| Microtus chrotorrhinus         | Jack Pine Barrens and Openings<br>Mixed Hardwood and Pine (Maple, White Pine,<br>Basswood, etc)<br>White Pine, Mixed White Pine and Red Pine<br>6 habitats  | Upland Shrub<br>Upland Conifer-Deciduous mix<br>Upland Conifer Forest, Pine<br>6 habitats   | 56,583<br>59,860<br>166,570<br><b>648,380</b>                                   | 101,459<br>5,293<br>67,950<br><b>565,579</b>                                    | 54,567<br>98,620<br><b>82,802</b>  | 91%<br>59%<br><b>13%</b>                    |
| Microtus chrotorrhinus         | Jack Pine Barrens and Openings<br>Mixed Hardwood and Pine (Maple, White Pine,<br>Basswood, etc)<br>White Pine, Mixed White Pine and Red Pine<br>6 habitats<br>Aspen-Birch (trending to Conifers)  | Upland Shrub<br>Upland Conifer-Deciduous mix<br>Upland Conifer Forest, Pine<br>6 habitats<br>Asper/White Birch  | 56,583<br>59,860<br>166,570<br><b>648,380</b><br>261,391                        | 101,459<br>5,293<br>67,950<br>565,579<br>277,692                                | 54,567<br>98,620<br><b>82,802</b><br>(16,300)                            | 91%<br>59%<br><b>13%</b><br>(6%)            |
| Microtus chrotorrhinus         | Jack Pine Barrens and Openings<br>Mixed Hardwood and Pine (Maple, White Pine,<br>Basswood, etc)<br>White Pine, Mixed White Pine and Red Pine<br>6 habitats<br>Aspen-Birch (trending to Conifers)<br>Circ39 = 6  | Upland Shrub<br>Upland Conifer-Deciduous mix<br>Upland Conifer Forest, Pine<br>6 habitats<br>Aspen/White Birch<br>Lowland Shrub   | 56,583<br>59,860<br>166,570<br><b>648,380</b><br>261,391<br>64,872              | 101,459<br>5,293<br>67,950<br><b>565,579</b><br>277,692<br>95,535               | 54,567<br>98,620<br>82,802<br>(16,300)<br>(30,663)                       | 91%<br>59%<br>13%<br>(6%)<br>(47%)          |
| Microtus chrotorrhinus         | Jack Pine Barrens and Openings<br>Mixed Hardwood and Pine (Maple, White Pine,<br>Basswood, etc)<br>White Pine, Mixed White Pine and Red Pine<br>6 habitats<br>Aspen-Birch (trending to Conifers)  | Upland Shrub<br>Upland Conifer-Deciduous mix<br>Upland Conifer Forest, Pine<br>6 habitats<br>Aspen/White Birch<br>Lowland Shrub<br>Lowland Conifer-Deciduous mix, Lowland Deciduous                           | 56,583<br>59,860<br>166,570<br><b>648,380</b><br>261,391                        | 101,459<br>5,293<br>67,950<br>565,579<br>277,692                                | 54,567<br>98,620<br><b>82,802</b><br>(16,300)                            | 91%<br>59%<br><b>13%</b><br>(6%)            |
| Microtus chrotorrhinus         | Jack Pine Barrens and Openings<br>Mixed Hardwood and Pine (Maple, White Pine,<br>Basswood, etc)<br>White Pine, Mixed White Pine and Red Pine<br>6 habitats<br>Aspen-Birch (trending to Conifers)<br>Circ39 = 6<br>Circ39 = 7, River Bottom Forest                                   | Upland Shrub<br>Upland Conifer-Deciduous mix<br>Upland Conifer Forest, Pine<br><b>6 habitats</b><br>Aspen/White Birch<br>Lowland Shrub<br>Lowland Conifer-Deciduous mix, Lowland Deciduous<br>Forest          | 56,583<br>59,860<br>166,570<br><b>648,380</b><br>261,391<br>64,872<br>39,105    | 101,459<br>5,293<br>67,950<br><b>565,579</b><br>277,692<br>95,535<br>17,651     | 54,567<br>98,620<br>82,802<br>(16,300)<br>(30,663)<br>21,454             | 91%<br>59%<br>13%<br>(6%)<br>(47%)<br>55%   |
| Microtus chrotorrhinus         | Jack Pine Barrens and Openings<br>Mixed Hardwood and Pine (Maple, White Pine,<br>Basswood, etc)<br>White Pine, Mixed White Pine and Red Pine<br>6 habitats<br>Aspen-Birch (trending to Conifers)<br>Circ39 = 6<br>Circ39 = 7, River Bottom Forest<br>Jack Pine Barrens and Openings | Upland Shrub<br>Upland Conifer-Deciduous mix<br>Upland Conifer Forest, Pine<br>6 habitats<br>Aspen/White Birch<br>Lowland Shrub<br>Lowland Conifer-Deciduous mix, Lowland Deciduous<br>Forest<br>Upland Shrub | 56,583<br>59,860<br>166,570<br>648,380<br>261,391<br>64,872<br>39,105<br>56,583 | 101,459<br>5,293<br>67,950<br>565,579<br>277,692<br>95,535<br>17,651<br>101,459 | 54,567<br>98,620<br>82,802<br>(16,300)<br>(30,663)<br>21,454<br>(44,876) | 91%<br>59%<br>(6%)<br>(47%)<br>55%<br>(79%) |
| Microtus chrotorrhinus         | Jack Pine Barrens and Openings<br>Mixed Hardwood and Pine (Maple, White Pine,<br>Basswood, etc)<br>White Pine, Mixed White Pine and Red Pine<br>6 habitats<br>Aspen-Birch (trending to Conifers)<br>Circ39 = 6<br>Circ39 = 7, River Bottom Forest                                   | Upland Shrub<br>Upland Conifer-Deciduous mix<br>Upland Conifer Forest, Pine<br><b>6 habitats</b><br>Aspen/White Birch<br>Lowland Shrub<br>Lowland Conifer-Deciduous mix, Lowland Deciduous<br>Forest          | 56,583<br>59,860<br>166,570<br><b>648,380</b><br>261,391<br>64,872<br>39,105    | 101,459<br>5,293<br>67,950<br><b>565,579</b><br>277,692<br>95,535<br>17,651     | 54,567<br>98,620<br>82,802<br>(16,300)<br>(30,663)<br>21,454             | 91%<br>59%<br>13%<br>(6%)<br>(47%)<br>55%   |

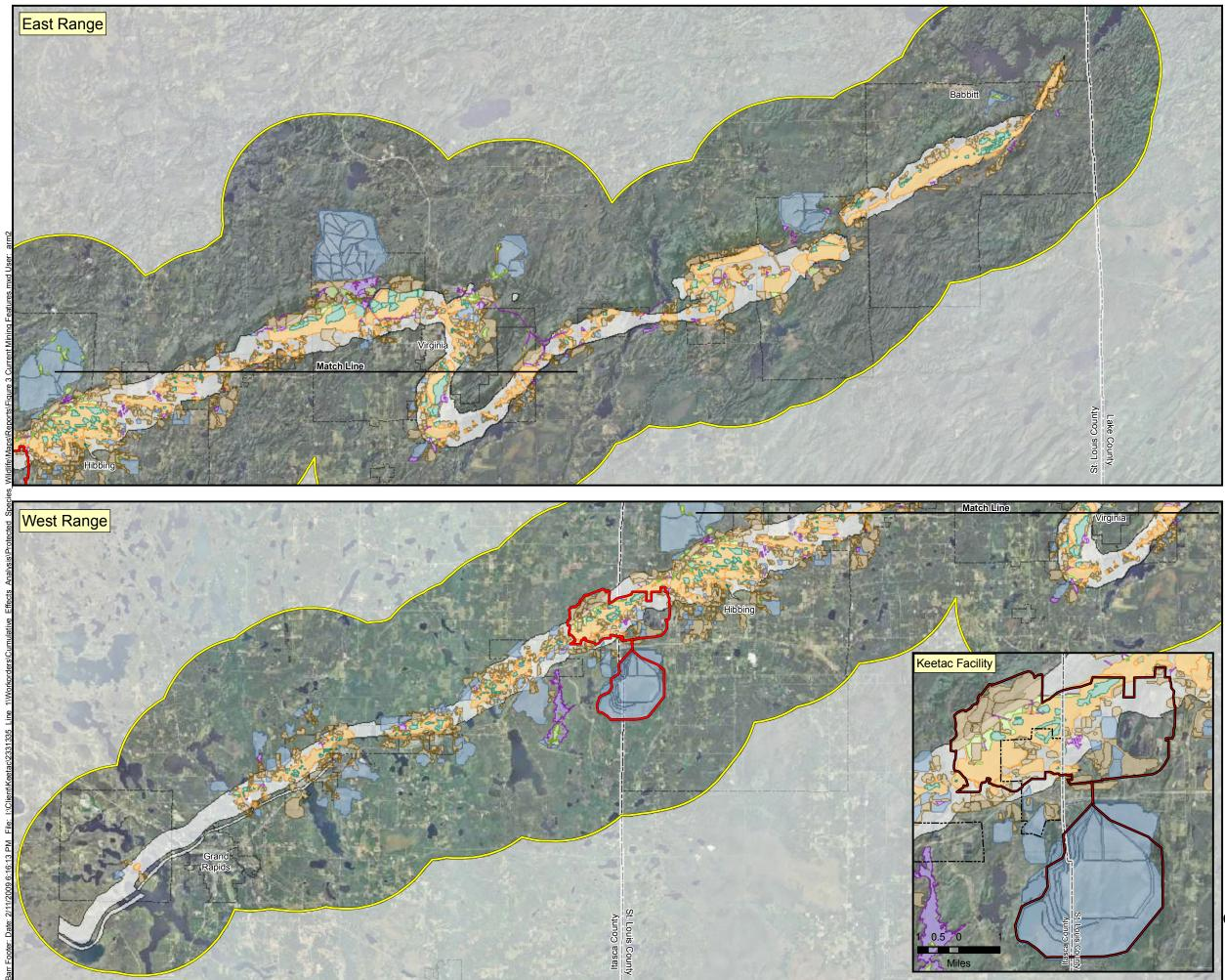
| Species Scientific Name   | Predevelopment Landcover   | Current Conditions Landcover   | Pre-<br>development<br>Acres   | Current<br>Condition<br>Acres   | Acres Lost<br>(acres gained)   | Percent lost<br>(Percent<br>gained)   |
|---|--|--|--|---|--|---|
| Myotis septentrionalis  | 9 habitats   | 10 habitats  | 886,013  | 819,950   | 66,063   | 7%  |
| myous septemnonans  | Aspen-Birch (trending to Conifers)   | Aspen/White Birch  | 261,391  | 277,692   | (16,300)   | (6%)  |
|   | Big Woods - Hardwoods (oak, maple, basswood, hickory)  | Upland Deciduous Forest  | 18,830   | 23,387  | (4,557)  | (24%)   |
|   | Circ39 = 1-4, Wet Prairie  | Marsh  | 23,657   | 6,731   | 16,926   | 72%   |
|   | Circ39 = 7, River Bottom Forest  | Lowland Conifer-Deciduous mix, Lowland Deciduous<br>Forest   | 39,105   | 17,651  | 21,454   | 55%   |
|   | Circ39 = 8, Conifer Bogs and Swamps  | Lowland Conifer Forest   | 260,017  | 92,329  | 167,689  | 64%   |
|   | Jack Pine Barrens and Openings   | Upland Shrub   | 56,583   | 101,459   | (44,876)   | (79%)   |
|   | Mixed Hardwood and Pine (Maple, White Pine,<br>Basswood, etc)  | Upland Conifer-Deciduous mix   | 59,860   | 5,293   | 54,567   | 91%   |
|   | No Similar Presettlement Cover Class   | Developed<br>Grassland   | 0  | 162,528   | (162,528)  |   |
|   | White Direct Mined White Direct and Ded Direct   |  | 0  | 64,931  | (64,931)   | 500/  |
| Phenacomys intermedius  | White Pine, Mixed White Pine and Red Pine<br>5 habitats  | Upland Conifer Forest, Pine  | 166,570<br>574,976   | 67,950<br>267,837   | 98,620<br>307,139  | 59%<br>53%  |
| Filenacomys intermedius   | Circ39 = 1-4, Wet Prairie  | 5 habitats<br>Marsh  | 23,657   |   | 16,926   | 72%   |
|   |  |  |  | 6,731   |  |   |
|   | Circ39 = 6   | Lowland Shrub  | 64,872   | 95,535  | (30,663)   | (47%)   |
|   | Circ39 = 8, Conifer Bogs and Swamps<br>Mixed Hardwood and Pine (Maple, White Pine,   | Lowland Conifer Forest<br>Upland Conifer-Deciduous mix   | 260,017<br>59,860  | 92,329<br>5,293   | 167,689<br>54,567  | 64%<br>91%  |
|   | Basswood, etc)<br>White Pine, Mixed White Pine and Red Pine  | Upland Conifer Forest, Pine  | 166,570  | 67,950  | 98,620   | 59%   |
| Sorex fumeus  | 3 habitats   | 3 habitats   | 486,446  | 165,571   | 320,876  | 66%   |
|   | Circ39 = 8, Conifer Bogs and Swamps  | Lowland Conifer Forest   | 260,017  | 92,329  | 167,689  | 64%   |
|   | Mixed Hardwood and Pine (Maple, White Pine, Basswood, etc)   | Upland Conifer-Deciduous mix   | 59,860   | 5,293   | 54,567   | 91%   |
|   | White Pine, Mixed White Pine and Red Pine  | Upland Conifer Forest, Pine  | 166,570  | 67,950  | 98,620   | 59%   |
| Spermophilus franklinii   | 4 habitats   | 4 habitats   | 145,112  | 268,656   | (123,544)  | (85%)   |
|   | Circ39 = 1-4, Wet Prairie  | Marsh  | 23,657   | 6,731   | 16,926   | 72%   |
|   | Circ39 = 6   | Lowland Shrub  | 64,872   | 95,535  | (30,663)   | (47%)   |
|   | Jack Pine Barrens and Openings   | Upland Shrub   | 56,583   | 101,459   | (44,876)   | (79%)   |
|   | No Similar Presettlement Cover Class   | Grassland  | 0  | 64,931  | (64,931)   |   |
| Spilogale putorius  | 7 habitats   | 8 habitats   | 500,641  | 748,476   | (247,835)  | (50%)   |
|   | Aspen-Birch (trending to Conifers)   | Aspen/White Birch  | 261,391  | 277,692   | (16,300)   | (6%)  |
|   | Big Woods - Hardwoods (oak, maple, basswood,<br>hickory)   | Upland Deciduous Forest  | 18,830   | 23,387  | (4,557)  | (24%)   |
|   | Circ39 = 6   | Lowland Shrub  | 64,872   | 95,535  | (30,663)   | (47%)   |
|   | Circ39 = 7, River Bottom Forest  | Lowland Conifer-Deciduous mix, Lowland Deciduous<br>Forest   | 39,105   | 17,651  | 21,454   | 55%   |
|   | Jack Pine Barrens and Openings   | Upland Shrub   | 56,583   | 101,459   | (44,876)   | (79%)   |
|   | Mixed Hardwood and Pine (Maple, White Pine,<br>Basswood, etc)  | Upland Conifer-Deciduous mix   | 59,860   | 5,293   | 54,567   | 91%   |
|   | No Similar Presettlement Cover Class   | Developed<br>Grassland   | 0  | 162,528<br>64,931   | (162,528)<br>(64,931)  |   |
| Synaptomys borealis   | 3 habitats   | 3 habitats   | 348,546  | 194,594   | 153,952  | 44%   |
| cynaptomys boreans  | Circ39 = 1-4, Wet Prairie  | Marsh  | 23,657   | 6,731   | 16,926   | 72%   |
|   | Circ39 = 6   | Lowland Shrub  | 64,872   | 95,535  | (30,663)   | (47%)   |
|   | Circ39 = 8, Conifer Bogs and Swamps  | Lowland Conifer Forest   | 260,017  | 92,329  | 167,689  | 64%   |
| Taxidea taxus   | 5 habitats   | 7 habitats   | 301,842  | 447,462   | (145,620)  | (48%)   |
|   | Big Woods - Hardwoods (oak, maple, basswood, hickory)  | Upland Deciduous Forest  | 18,830   | 23,387  | (4,557)  | (24%)   |
|   | Jack Pine Barrens and Openings   | Upland Shrub   | 56,583   | 101,459   | (44,876)   | (79%)   |
|   | Mixed Hardwood and Pine (Maple, White Pine,  | Upland Conifer-Deciduous mix   | 59,860   | 5,293   | 54,567   | 91%   |
|   | Basswood, etc)<br>No Similar Presettlement Cover Class   | Cropland   | 0  | 21,914  | (21,914)   |   |
|   |  | Developed  | 0  | 162,528   | (162,528)  |   |
|   |  |  |  |   |  |   |
|   |  | Grassland  | 0  | 64,931  | (64,931)   |   |
|   | White Pine, Mixed White Pine and Red Pine  | Grassland<br>Upland Conifer Forest, Pine   | 0<br>166,570   | 67,950  | 98,620   | 59%   |
| Molluscs  | 1 habitat  | Grassland<br>Upland Conifer Forest, Pine<br>1 habitat  | 0<br>166,570<br>104,586  | 67,950<br>113,207   | 98,620<br>(8,621)  | (8%)  |
| Molluscs<br>Lasmigona compressa   | 1 habitat<br>1 habitat   | Grassland<br>Upland Conifer Forest, Pine<br>1 habitat  | 0<br>166,570<br>104,586<br><b>52,293</b>   | 67,950<br>113,207<br><b>56,604</b>  | 98,620<br>(8,621)<br>(4,311)   | (8%)<br>(8%)  |
| Lasmigona compressa   | 1 habitat<br>1 habitat<br>Circ39 = 5, Circ39 = 90, Lakes   | Grassland<br>Upland Conifer Forest, Pine<br>1 habitat<br>1 habitat<br>Aquatic  | 0<br>166,570<br>104,586<br><b>52,293</b><br>52,293   | 67,950<br>113,207<br><b>56,604</b><br>56,604  | 98,620<br>(8,621)<br>(4,311)<br>(4,311)  | (8%)<br>(8%)<br>(8%)  |
|   | 1 habitat<br>1 habitat<br>Circ39 = 5, Circ39 = 90, Lakes<br>1 habitat  | Grassland<br>Upland Conifer Forest, Pine<br>1 habitat<br>1 habitat<br>Aquatic<br>1 habitat   | 0<br>166,570<br>104,586<br>52,293<br>52,293<br>52,293  | 67,950<br>113,207<br>56,604<br>56,604<br>56,604   | 98,620<br>(8,621)<br>(4,311)<br>(4,311)<br>(4,311)   | (8%)<br>(8%)<br>(8%)<br>(8%)  |
| Lasmigona compressa<br>Ligumia recta  | 1 habitat<br>1 habitat<br>Circ39 = 5, Circ39 = 90, Lakes<br>1 habitat<br>Circ39 = 5, Circ39 = 90, Lakes  | Grassland<br>Upland Conifer Forest, Pine<br>1 habitat<br>4 habitat<br>Aquatic<br>1 habitat<br>Aquatic  | 0<br>166,570<br>104,586<br>52,293<br>52,293<br>52,293<br>52,293  | 67,950<br>113,207<br>56,604<br>56,604<br>56,604<br>56,604   | 98,620<br>(8,621)<br>(4,311)<br>(4,311)<br>(4,311)<br>(4,311)<br>(4,311)   | (8%)<br>(8%)<br>(8%)<br>(8%)<br>(8%)  |
| Lasmigona compressa<br>Ligumia recta<br>Reptiles  | 1 habitat<br>1 habitat<br>Circ39 = 5, Circ39 = 90, Lakes<br>1 habitat<br>Circ39 = 5, Circ39 = 90, Lakes<br>4 habitats  | Grassland<br>Upland Conifer Forest, Pine<br>1 habitat<br>Aquatic<br>4 habitat<br>4 habitat<br>4 habitats   | 0<br>166,570<br>104,586<br>52,293<br>52,293<br>52,293<br>52,293<br>52,293<br>237,119   | 67,950<br>113,207<br>56,604<br>56,604<br>56,604<br>56,604<br>342,932  | 98,620<br>(8,621)<br>(4,311)<br>(4,311)<br>(4,311)<br>(4,311)<br>(4,311)<br>(105,813)  | (8%)<br>(8%)<br>(8%)<br>(8%)<br>(8%)<br>(45%)   |
| Lasmigona compressa<br>Ligumia recta  | 1 habitat<br>1 habitat<br>Circ39 = 5, Circ39 = 90, Lakes<br>1 habitat<br>Circ39 = 5, Circ39 = 90, Lakes<br>4 habitats<br>2 habitats  | Grassland<br>Upland Conifer Forest, Pine<br>1 habitat<br>Aquatic<br>1 habitat<br>Aquatic<br>4 habitats<br>2 habitats<br>2 habitats   | 0<br>166,570<br>104,586<br>52,293<br>52,293<br>52,293<br>52,293<br>52,293<br>237,119<br>75,950   | 67,950<br>113,207<br>56,604<br>56,604<br>56,604<br>56,604<br>342,932<br>63,335  | 98,620<br>(8,621)<br>(4,311)<br>(4,311)<br>(4,311)<br>(4,311)<br>(105,813)<br>12,616   | (8%)<br>(8%)<br>(8%)<br>(8%)<br>(8%)<br>(45%)<br>17%  |
| Lasmigona compressa<br>Ligumia recta<br>Reptiles  | 1 habitat<br>1 habitat<br>Circ39 = 5, Circ39 = 90, Lakes<br>1 habitat<br>Circ39 = 5, Circ39 = 90, Lakes<br>4 habitats<br>2 habitats<br>Circ39 = 1-4, Wet Prairie   | Grassland<br>Upland Conifer Forest, Pine<br>1 habitat<br>1 habitat<br>Aquatic<br>1 habitat<br>Aquatic<br>4 habitats<br>2 habitats<br>Marsh   | 0<br>166,570<br>104,586<br>52,293<br>52,293<br>52,293<br>52,293<br>237,119<br>75,950<br>23,657   | 67,950<br>113,207<br>56,604<br>56,604<br>56,604<br>342,932<br>63,335<br>6,731   | 98,620<br>(8,621)<br>(4,311)<br>(4,311)<br>(4,311)<br>(4,311)<br>(105,813)<br><b>12,616</b><br>16,926  | (8%)<br>(8%)<br>(8%)<br>(8%)<br>(8%)<br>(45%)<br>17%<br>72%   |
| Lasmigona compressa<br>Ligumia recta<br>Reptiles<br>Chelydra serpentina   | 1 habitat<br>1 habitat<br>Circ39 = 5, Circ39 = 90, Lakes<br>1 habitat<br>Circ39 = 5, Circ39 = 90, Lakes<br>4 habitats<br>2 habitats<br>Circ39 = 1-4, Wet Prairie<br>Circ39 = 5, Circ39 = 90, Lakes   | Grassland<br>Upland Conifer Forest, Pine<br>1 habitat<br>Aquatic<br>1 habitat<br>Aquatic<br>4 habitats<br>2 habitats<br>2 habitats<br>Marsh<br>Aquatic   | 0<br>166,570<br>104,586<br>52,293<br>52,293<br>52,293<br>237,119<br>75,950<br>23,657<br>52,293   | 67,950<br>113,207<br>56,604<br>56,604<br>56,604<br>342,932<br>63,335<br>6,731<br>56,604   | 98,620<br>(8,621)<br>(4,311)<br>(4,311)<br>(4,311)<br>(4,311)<br>(105,813)<br>12,616<br>16,926<br>(4,311)  | (8%)<br>(8%)<br>(8%)<br>(8%)<br>(45%)<br>17%<br>72%<br>(8%)   |
| Lasmigona compressa<br>Ligumia recta<br>Reptiles<br>Chelydra serpentina   | 1 habitat<br>1 habitat<br>Circ39 = 5, Circ39 = 90, Lakes<br>1 habitat<br>Circ39 = 5, Circ39 = 90, Lakes<br>4 habitats<br>2 habitats<br>Circ39 = 1-4, Wet Prairie<br>Circ39 = 5, Circ39 = 90, Lakes<br>1 habitat  | Grassland           Upland Conifer Forest, Pine           1 habitat           1 habitat           Aquatic           1 habitat           Aquatic           2 habitats           Marsh           Aquatic           1 habitats  | 0<br>166,570<br>104,586<br>52,293<br>52,293<br>52,293<br>52,293<br>237,119<br>75,950<br>23,657<br>52,293<br>52,293   | 67,950<br>113,207<br>56,604<br>56,604<br>56,604<br>342,932<br>63,335<br>6,731<br>56,604<br>56,604   | 98,620<br>(8,621)<br>(4,311)<br>(4,311)<br>(4,311)<br>(105,813)<br>12,616<br>16,926<br>(4,311)<br>(4,311)  | (8%)           (8%)           (8%)           (8%)           (45%)           17%           72%           (8%)           (8%)                                 |
| Lasmigona compressa<br>Ligumia recta<br>Reptiles<br>Chelydra serpentina<br>Clemmys insculpta  | 1 habitat<br>1 habitat<br>Circ39 = 5, Circ39 = 90, Lakes<br>1 habitat<br>Circ39 = 5, Circ39 = 90, Lakes<br>4 habitats<br>2 habitats<br>Circ39 = 1-4, Wet Prairie<br>Circ39 = 1-4, Wet Prairie<br>Circ39 = 5, Circ39 = 90, Lakes<br>1 habitat<br>Circ39 = 5, Circ39 = 90, Lakes   | Grassland<br>Upland Conifer Forest, Pine<br>1 habitat<br>1 habitat<br>Aquatic<br>1 habitat<br>Aquatic<br>2 habitats<br>2 habitats<br>Marsh<br>Aquatic<br>1 habitat<br>Aquatic  | 0<br>166,570<br>104,586<br>52,293<br>52,293<br>52,293<br>52,293<br>237,119<br><b>75,950</b><br>23,657<br>52,293<br>52,293<br>52,293  | 67,950<br>113,207<br>56,604<br>56,604<br>56,604<br>342,932<br>63,335<br>6,731<br>56,604<br>56,604<br>56,604   | 98,620<br>(8,621)<br>(4,311)<br>(4,311)<br>(4,311)<br>(105,813)<br>12,616<br>16,926<br>(4,311)<br>(4,311)<br>(4,311)   | (8%)           (8%)           (8%)           (8%)           (45%)           17%           72%           (8%)           (8%)           (8%)           (8%)   |
| Lasmigona compressa<br>Ligumia recta<br>Reptiles  | 1 habitat<br>1 habitat<br>Circ39 = 5, Circ39 = 90, Lakes<br>1 habitat<br>Circ39 = 5, Circ39 = 90, Lakes<br>4 habitats<br>2 habitats<br>Circ39 = 5, Circ39 = 90, Lakes<br>1 habitat<br>Circ39 = 5, Circ39 = 90, Lakes<br>1 habitat<br>Circ39 = 5, Circ39 = 90, Lakes<br>2 habitats  | Grassland<br>Upland Conifer Forest, Pine<br>1 habitat<br>Aquatic<br>1 habitat<br>Aquatic<br>4 habitats<br>2 habitats<br>2 habitats<br>Marsh<br>Aquatic<br>1 habitat<br>Aquatic<br>2 habitats<br>2 habitats<br>2 habitats<br>2 habitats<br>2 habitats<br>2 habitats   | 0<br>166.570<br>104.566<br>52,293<br>52,293<br>52,293<br>52,293<br>237,119<br>75,950<br>23,657<br>52,293<br>52,293<br>52,293<br>52,293<br>52,293   | 67,950<br>113,207<br>56,604<br>56,604<br>56,604<br>342,932<br>63,335<br>6,731<br>56,604<br>56,604<br>56,604<br>121,535  | 98,620<br>(8,621)<br>(4,311)<br>(4,311)<br>(4,311)<br>(105,813)<br>12,616<br>16,926<br>(4,311)<br>(4,311)<br>(4,311)<br>(4,311)<br>(69,242)  | (8%)           (8%)           (8%)           (45%)           17%           72%           (8%)           (8%)           (8%)           (8%)           (132%) |
| Lasmigona compressa<br>Ligumia recta<br>Reptiles<br>Chelydra serpentina<br>Clemmys insculpta  | 1 habitat<br>1 habitat<br>Circ39 = 5, Circ39 = 90, Lakes<br>1 habitat<br>Circ39 = 5, Circ39 = 90, Lakes<br>4 habitats<br>2 habitats<br>Circ39 = 1.4, Wet Prairie<br>Circ39 = 5, Circ39 = 90, Lakes<br>1 habitat<br>Circ39 = 5, Circ39 = 90, Lakes<br>2 habitats<br>Circ39 = 5, Circ39 = 90, Lakes  | Grassland           Upland Conifer Forest, Pine           1 habitat           1 habitat           Aquatic           1 habitat           Aquatic           2 habitats           Marsh           Aquatic           1 habitats           2 habitats           Marsh           Aquatic           1 habitat           Aquatic           2 habitats           Aquatic           1 habitat           Aquatic           2 habitats           Aquatic           2 habitats  | 0<br>166,570<br>104,586<br>52,293<br>52,293<br>52,293<br>52,293<br>237,119<br>75,550<br>23,657<br>52,293<br>52,293<br>52,293<br>52,293<br>52,293<br>52,293   | 67,950<br>113,207<br>56,604<br>56,604<br>56,604<br>56,604<br>56,604<br>342,932<br>63,335<br>6,731<br>56,604<br>56,604<br>56,604<br>121,535<br>56,604  | 98,620<br>(8,621)<br>(4,311)<br>(4,311)<br>(4,311)<br>(4,311)<br>(105,813)<br>12,616<br>16,926<br>(4,311)<br>(4,311)<br>(4,311)<br>(69,242)<br>(4,311)   | (8%)           (8%)           (8%)           (8%)           (45%)           17%           72%           (8%)           (8%)           (8%)           (8%)   |
| Lasmigona compressa<br>Ligumia recta<br>Reptiles<br>Chelydra serpentina<br>Clemmys insculpta<br>Emydoidea blandingli                                      | 1 habitat<br>1 habitat<br>Circ39 = 5, Circ39 = 90, Lakes<br>1 habitat<br>Circ39 = 5, Circ39 = 90, Lakes<br>4 habitats<br>2 habitats<br>2 circ39 = 1-4, Wet Prairie<br>Circ39 = 5, Circ39 = 90, Lakes<br>1 habitat<br>Circ39 = 5, Circ39 = 90, Lakes<br>2 habitats<br>Circ39 = 5, Circ39 = 90, Lakes<br>2 habitats<br>Circ39 = 5, Circ39 = 90, Lakes<br>No Similar Presettlement Cover Class  | Grassland Upland Conifer Forest, Pine 1 habitat 1 habitat Aquatic 4 habitat 2 habitats Marsh Aquatic 1 habitat Aquatic 2 habitats Aquatic C Aquatic C Aquatic C Aquatic C Aquatic C C Aguatic C C C Aguatic C C Aguatic C C C A Aguatic C C Aguatic C C A Aguatic C A Ag | 0<br>166.570<br>104.586<br>52,293<br>52,293<br>52,293<br>52,293<br>237,119<br>75,590<br>23,657<br>52,293<br>52,293<br>52,293<br>52,293<br>52,293<br>0  | 67,950<br>113,207<br>56,604<br>56,604<br>56,604<br>342,932<br>63,335<br>6,731<br>56,604<br>56,604<br>56,604<br>121,535<br>56,604<br>121,535<br>56,604   | 98,620<br>(8,621)<br>(4,311)<br>(4,311)<br>(4,311)<br>(105,813)<br>12,616<br>16,926<br>(4,311)<br>(4,311)<br>(69,242)<br>(4,311)<br>(64,331)   | (8%)<br>(8%)<br>(8%)<br>(8%)<br>(45%)<br>17%<br>72%<br>(8%)<br>(8%)<br>(8%)<br>(8%)<br>(8%)<br>(8%)<br>(8%)   |
| Lasmigona compressa<br>Ligumia recta<br>Reptiles<br>Chelydra serpentina<br>Clemmys insculpta<br>Emydoidea blandingli                                      | I habitat     I habitat     I habitat     I habitat     Circ39 = 5, Circ39 = 90, Lakes     I habitat     Circ39 = 5, Circ39 = 90, Lakes     I habitat     Z habitats     Z habitats     Circ39 = 1-4, Wet Prairie     Circ39 = 5, Circ39 = 90, Lakes     I habitat     Circ39 = 5, Circ39 = 90, Lakes     Z habitats     Circ39 = 5, Circ39 = 90, Lakes     Z habitats     Circ39 = 5, Circ39 = 90, Lakes     No Similar Presettlement Cover Class     I habitat     | Grassland           Upland Conifer Forest, Pine           1 habitat           Aquatic           1 habitat           Aquatic           2 habitats           2 habitats           Aquatic           1 habitat           2 habitats           2 habitats           2 habitats           2 habitats           2 habitats           3 Aquatic           1 habitat           Aquatic           2 habitats           Aquatic           1 habitat           Aquatic           2 habitats           Aquatic           1 habitat           Aquatic           2 habitats           Aquatic           1 habitat           Aquatic           1 habitat  | 0<br>166,570<br>104,566<br>52,293<br>52,293<br>52,293<br>52,293<br>227,119<br>75,950<br>23,657<br>52,293<br>52,293<br>52,293<br>52,293<br>52,293<br>52,293<br>52,293<br>52,293<br>52,293<br>52,293<br>52,293<br>52,293   | 67,950<br>113,207<br>56,604<br>56,604<br>56,604<br>342,932<br>63,335<br>6,731<br>56,604<br>56,604<br>56,604<br>56,604<br>121,535<br>56,604<br>121,535<br>56,604<br>121,535  | 98,620<br>(8,621)<br>(4,311)<br>(4,311)<br>(4,311)<br>(4,311)<br>(105,813)<br>12,616<br>(4,311)<br>(4,311)<br>(4,311)<br>(69,242)<br>(4,311)<br>(64,931)<br>(44,876)                                     | (8%)<br>(8%)<br>(8%)<br>(8%)<br>(45%)<br>(45%)<br>17%<br>(8%)<br>(8%)<br>(8%)<br>(8%)<br>(132%)<br>(8%)<br>(8%)<br>(8%)<br>(79%)                            |
| Lasmigona compressa<br>Ligumia recta<br>Reptiles<br>Chelydra serpentina<br>Clemmys insculpta<br>Emydoidea blandingii<br>Liochlorophis vernalis            | 1 habitat     1 habitat     1 habitat     Circ39 = 5, Circ39 = 90, Lakes     1 habitat     Circ39 = 5, Circ39 = 90, Lakes     1 habitat     2 habitats     2 habitats     Circ39 = 1-4, Wet Prairie     Circ39 = 5, Circ39 = 90, Lakes     1 habitat     Circ39 = 5, Circ39 = 90, Lakes     2 habitats     Circ39 = 5, Circ39 = 90, Lakes     No Similar Presettlement Cover Class     1 habitat     Jack Pine Barrens and Openings                                  | Grassland           Upland Conifer Forest, Pine           1 habitat           1 habitat           Aquatic           1 habitat           Aquatic           2 habitats           Marsh           Aquatic           1 habitat           Aquatic           2 habitats           Marsh           Aquatic           1 habitat           Aquatic           1 habitat           Aquatic           2 habitats           Aquatic           Grassland           1 habitat           Upland Shrub  | 0<br>166,570<br>104,586<br>52,293<br>52,293<br>52,293<br>52,293<br>52,293<br>52,293<br>52,293<br>52,293<br>52,293<br>52,293<br>52,293<br>52,293<br>52,293<br>52,293<br>52,293<br>52,293<br>52,293<br>52,293<br>52,293<br>52,293<br>52,293<br>52,293<br>52,293<br>52,293<br>52,293<br>52,293<br>52,293<br>52,293<br>52,293<br>52,293<br>52,293<br>52,293<br>52,293<br>52,293<br>52,293<br>52,293<br>52,293<br>52,293<br>52,293<br>52,293<br>52,293<br>52,293<br>52,293<br>52,293<br>52,293<br>52,293<br>52,293<br>52,293<br>52,293<br>52,293<br>52,293<br>52,293<br>52,293<br>52,293<br>52,293<br>52,293<br>52,293<br>52,293<br>52,293<br>52,293<br>52,293<br>52,293<br>52,293<br>52,293<br>52,293<br>52,293<br>52,293<br>52,293<br>52,293<br>52,293<br>52,293<br>52,293<br>52,293<br>52,293<br>52,293<br>52,293<br>52,293<br>52,293<br>52,293<br>52,293<br>52,293<br>52,293<br>52,293<br>52,293<br>52,293<br>52,293<br>52,293<br>52,293<br>52,293<br>52,293<br>52,293<br>52,293<br>52,293<br>52,293<br>52,293<br>52,293<br>52,293<br>52,293<br>52,293<br>52,293<br>52,293<br>52,293<br>52,293<br>52,293<br>52,293<br>52,293<br>52,293<br>52,293<br>52,293<br>52,293<br>52,293<br>52,293<br>52,293<br>52,293<br>52,293<br>52,293<br>52,293<br>52,293<br>52,293<br>52,293<br>52,293<br>52,293<br>52,293<br>52,293<br>52,293<br>52,293<br>52,293<br>52,293<br>52,293<br>52,293<br>52,293<br>52,293<br>52,293<br>52,293<br>52,293<br>52,293<br>52,293<br>52,293<br>52,593<br>52,593<br>52,593<br>52,593<br>52,593<br>52,593<br>52,593<br>52,593<br>52,593<br>52,593<br>52,593<br>52,593<br>52,593<br>52,593<br>52,593<br>52,593<br>52,593<br>52,593<br>52,593<br>52,593<br>52,593<br>52,593<br>52,593<br>52,593<br>52,593<br>52,593<br>52,593<br>52,593<br>52,593<br>52,593<br>52,593<br>52,593<br>52,593<br>52,593<br>52,593<br>52,593<br>52,593<br>52,593<br>52,593<br>52,593<br>52,593<br>52,593<br>52,593<br>52,593<br>52,593<br>52,593<br>52,593<br>52,593<br>52,593<br>52,593<br>52,593<br>52,593<br>52,593<br>52,593<br>52,593<br>52,593<br>52,593<br>52,593<br>52,593<br>52,593<br>52,593<br>52,593<br>52,593<br>52,593<br>52,593<br>52,593<br>52,593<br>52,593<br>52,593<br>52,593<br>52,593<br>52,593<br>52,593<br>52,593<br>52,593<br>52,593<br>52,593<br>52,593<br>52,593<br>52,593<br>52,593<br>52,593<br>52,593<br>52,593<br>52,593<br>52,593<br>52,593<br>52,593<br>52,593<br>52,593<br>52,593<br>52,593<br>52,593<br>52,593<br>52,593<br>52,593<br>52,593<br>52,593<br>52,593<br>52,593<br>52,593<br>52,593<br>52,593<br>52,593<br>52,593<br>52,593<br>52,593<br>52,593<br>52,593<br>52,593<br>52,593<br>52,593<br>52,593<br>52,593<br>52,593<br>5 | 67,950<br>113,207<br>56,604<br>56,604<br>56,604<br>56,604<br>342,932<br>63,335<br>6,731<br>56,604<br>56,604<br>56,604<br>56,604<br>56,604<br>56,604<br>121,535<br>56,604<br>64,931<br>101,459   | 98.620<br>(8.621)<br>(4.311)<br>(4.311)<br>(4.311)<br>(4.311)<br>(4.311)<br>(105.813)<br>(105.813)<br>(4.311)<br>(4.311)<br>(4.311)<br>(4.311)<br>(4.311)<br>(4.311)<br>(4.876)                          | (8%)<br>(8%)<br>(8%)<br>(8%)<br>(45%)<br>17%<br>72%<br>(8%)<br>(8%)<br>(8%)<br>(132%)<br>(8%)<br>(132%)<br>(8%)<br>(79%)                                    |
| Lasmigona compressa<br>Ligumia recta<br>Reptiles<br>Chelydra serpentina<br>Clemmys insculpta<br>Emydoidea blandingii<br>Liochlorophis vernalis<br>Spiders | 1 habitat<br>1 habitat<br>1 habitat<br>Circ39 = 5, Circ39 = 90, Lakes<br>1 habitat<br>Circ39 = 5, Circ39 = 90, Lakes<br>2 habitats<br>2 habitats<br>Circ39 = 1-4, Wet Prairie<br>Circ39 = 5, Circ39 = 90, Lakes<br>1 habitat<br>Circ39 = 5, Circ39 = 90, Lakes<br>2 habitats<br>Circ39 = 5, Circ39 = 90, Lakes<br>No Similar Presettlement Cover Class<br>1 habitat<br>Jack Pine Barrens and Openings<br>2 habitats  | Grassland           Upland Conifer Forest, Pine           1 habitat           1 habitat           Aquatic           1 habitat           Aquatic           2 habitats           Marsh           Aquatic           1 habitat           Quatic           2 habitats           Marsh           Aquatic           1 habitat           Aquatic           2 habitats           Aquatic           2 rabitats           Aquatic           Grassland           1 habitat           Upland Shrub           2 habitats   | 0<br>166.570<br>104.586<br>52,293<br>52,293<br>52,293<br>52,293<br>52,293<br>23,657<br>52,293<br>52,293<br>52,293<br>52,293<br>52,293<br>52,293<br>52,293<br>52,293<br>52,293<br>52,293<br>52,293<br>52,293<br>52,293<br>52,293<br>52,293<br>52,293<br>52,293<br>52,293<br>52,293<br>52,293<br>52,293<br>52,293<br>52,293<br>52,293<br>52,293<br>52,293<br>52,293<br>52,293<br>52,293<br>52,293<br>52,293<br>52,293<br>52,293<br>52,293<br>52,293<br>52,293<br>52,293<br>52,293<br>52,293<br>52,293<br>52,293<br>52,293<br>52,293<br>52,293<br>52,293<br>52,293<br>52,293<br>52,293<br>52,293<br>52,293<br>52,293<br>52,293<br>52,293<br>52,293<br>52,293<br>52,293<br>52,293<br>52,293<br>52,293<br>52,293<br>52,293<br>52,293<br>52,293<br>52,293<br>52,293<br>52,293<br>52,293<br>52,293<br>52,293<br>52,293<br>52,293<br>52,293<br>52,293<br>52,293<br>52,293<br>52,293<br>52,293<br>52,293<br>52,293<br>52,293<br>52,293<br>52,293<br>52,293<br>52,293<br>52,293<br>52,293<br>52,293<br>52,293<br>52,293<br>52,293<br>52,293<br>52,293<br>52,293<br>52,293<br>52,293<br>52,293<br>52,293<br>52,293<br>52,293<br>52,293<br>52,293<br>52,595<br>52,595<br>52,595<br>52,595<br>52,595<br>52,595<br>52,595<br>52,595<br>52,595<br>52,595<br>52,595<br>52,595<br>52,595<br>52,595<br>52,595<br>52,595<br>52,595<br>52,595<br>52,595<br>52,595<br>52,595<br>52,595<br>52,595<br>52,595<br>52,595<br>52,595<br>52,595<br>52,595<br>52,595<br>52,595<br>52,595<br>52,595<br>52,595<br>52,595<br>52,595<br>52,595<br>52,595<br>52,595<br>52,595<br>52,595<br>52,595<br>52,595<br>52,595<br>52,595<br>52,595<br>52,595<br>52,595<br>52,595<br>52,595<br>52,595<br>52,595<br>52,595<br>52,595<br>52,595<br>52,595<br>52,595<br>52,595<br>52,595<br>52,595<br>52,595<br>52,595<br>52,595<br>52,595<br>52,595<br>52,595<br>52,595<br>52,595<br>52,595<br>52,595<br>52,595<br>52,595<br>52,595<br>52,595<br>52,595<br>52,595<br>52,595<br>52,595<br>52,595<br>52,595<br>52,595<br>52,595<br>52,595<br>52,595<br>52,595<br>52,595<br>52,595<br>52,595<br>52,595<br>52,595<br>52,595<br>52,595<br>52,595<br>52,595<br>52,595<br>52,595<br>52,595<br>52,595<br>52,595<br>52,595<br>52,595<br>52,595<br>52,595<br>52,595<br>52,595<br>52,595<br>52,595<br>52,595<br>52,595<br>52,595<br>52,595<br>52,595<br>52,595<br>52,595<br>52,595<br>52,595<br>52,595<br>52,595<br>52,595<br>52,595<br>52,595<br>52,595<br>52,595<br>52,595<br>52,595<br>52,595<br>52,595<br>52,595<br>52,595<br>52,595<br>52,595<br>52,595<br>52,595<br>52,595<br>52,595<br>52,595<br>52,595<br>52,595<br>52,595<br>52,595<br>52,595<br>52,595<br>52,595<br>52,595<br>52,595<br>52,595<br>52,595<br>5 | 67,950<br>113,207<br>56,604<br>56,604<br>56,604<br>342,932<br>63,335<br>6,731<br>56,604<br>56,604<br>56,604<br>56,604<br>121,535<br>56,604<br>121,535<br>56,604<br>121,535<br>56,604<br>121,535<br>56,604<br>121,535<br>56,604<br>121,535<br>56,604<br>121,535<br>56,604<br>121,535<br>56,604<br>121,535<br>56,604<br>121,535<br>56,604<br>121,535<br>56,604<br>132,935<br>101,459<br>101,459<br>101,459<br>101,459 | 98,620<br>(8,621)<br>(4,311)<br>(4,311)<br>(4,311)<br>(4,311)<br>(105,813)<br>12,616<br>16,926<br>(4,311)<br>(4,311)<br>(4,311)<br>(69,242)<br>(4,311)<br>(44,876)<br>(44,876)                           | (8%)<br>(8%)<br>(8%)<br>(8%)<br>(45%)<br>(45%)<br>72%<br>(8%)<br>(8%)<br>(8%)<br>(132%)<br>(8%)<br>(8%)<br>(79%)<br>(79%)<br>(203%)                         |
| Lasmigona compressa<br>Ligumia recta<br>Reptiles<br>Chelydra serpentina<br>Clemmys insculpta<br>Emydoidea blandingii<br>Liochlorophis vernalis<br>Spiders | I habitat     I habitat     I habitat     I habitat     Circ39 = 5, Circ39 = 90, Lakes     I habitat     Circ39 = 5, Circ39 = 90, Lakes     I habitat     Circ39 = 5, Circ39 = 90, Lakes     I habitat     Circ39 = 5, Circ39 = 90, Lakes     I habitat     Circ39 = 5, Circ39 = 90, Lakes     Z habitats     Circ39 = 5, Circ39 = 90, Lakes     No Similar Presettlement Cover Class     I habitat     Jack Pine Barrens and Openings     2 habitats     Z habitats | Grassland           Upland Conifer Forest, Pine           1 habitat           Aquatic           1 habitat           Aquatic           4 habitats           2 habitats           Marsh           Aquatic           1 habitat           Quatic           1 habitats           2 habitats           Aquatic           1 habitat           Quatic           1 habitat           Quatic           2 habitats           Quatic           1 habitat           Upland Shrub           2 habitats           2 habitats           2 habitats   | 0<br>166,570<br>104,566<br>52,293<br>52,293<br>52,293<br>52,293<br>52,293<br>237,119<br>75,950<br>23,657<br>52,293<br>52,293<br>52,293<br>52,293<br>52,293<br>52,293<br>52,293<br>52,293<br>52,293<br>52,293<br>52,293<br>52,293<br>52,293<br>52,293<br>52,293<br>52,293<br>52,293<br>52,293<br>52,293<br>52,293<br>52,293<br>52,293<br>52,293<br>52,293<br>52,293<br>52,293<br>52,293<br>52,293<br>52,293<br>52,293<br>52,293<br>52,293<br>52,293<br>52,293<br>52,293<br>52,293<br>52,293<br>52,293<br>52,293<br>52,293<br>52,293<br>52,293<br>52,293<br>52,293<br>52,293<br>52,293<br>52,293<br>52,293<br>52,293<br>52,293<br>52,293<br>52,293<br>52,293<br>52,293<br>52,293<br>52,293<br>52,293<br>52,293<br>52,293<br>52,293<br>52,293<br>52,293<br>52,293<br>52,293<br>52,293<br>52,293<br>52,293<br>52,293<br>52,293<br>52,293<br>52,293<br>52,293<br>52,293<br>52,293<br>52,293<br>52,293<br>52,293<br>52,293<br>52,293<br>52,293<br>52,293<br>52,293<br>52,293<br>52,293<br>52,293<br>52,293<br>52,293<br>52,293<br>52,293<br>52,293<br>52,293<br>52,293<br>52,293<br>52,293<br>52,293<br>52,293<br>52,293<br>52,293<br>52,293<br>52,293<br>52,293<br>52,293<br>52,557<br>52,558<br>52,558<br>52,558<br>52,558<br>52,558<br>52,558<br>52,558<br>52,557<br>52,558<br>52,558<br>52,557<br>52,558<br>52,557<br>52,558<br>52,557<br>52,558<br>52,557<br>52,558<br>52,557<br>52,557<br>52,558<br>52,557<br>52,557<br>52,558<br>52,557<br>52,558<br>52,557<br>52,557<br>52,558<br>52,557<br>52,557<br>52,558<br>52,557<br>52,557<br>52,557<br>52,558<br>52,557<br>52,557<br>52,557<br>52,557<br>52,557<br>52,557<br>52,557<br>52,557<br>52,557<br>52,557<br>52,557<br>52,557<br>52,557<br>52,557<br>52,557<br>52,557<br>52,557<br>52,557<br>52,557<br>52,557<br>52,557<br>52,557<br>52,557<br>52,557<br>52,557<br>52,557<br>52,557<br>52,557<br>52,557<br>52,557<br>52,557<br>52,557<br>52,557<br>52,557<br>52,557<br>52,557<br>52,557<br>52,557<br>52,557<br>52,557<br>52,557<br>52,557<br>52,557<br>52,557<br>52,557<br>52,557<br>52,557<br>52,557<br>52,557<br>52,557<br>52,557<br>52,557<br>52,557<br>52,557<br>52,557<br>52,557<br>52,557<br>52,557<br>52,557<br>52,557<br>52,557<br>52,557<br>52,557<br>52,557<br>52,557<br>52,557<br>52,557<br>52,557<br>52,557<br>52,557<br>52,557<br>52,557<br>52,557<br>52,557<br>52,557<br>52,557<br>52,557<br>52,557<br>52,557<br>52,557<br>52,557<br>52,557<br>52,557<br>52,557<br>52,557<br>52,557<br>52,557<br>52,557<br>52,557<br>52,557<br>52,557<br>52,557<br>52,557<br>52,557<br>52,557<br>52,557<br>52,557<br>52,557<br>52,557<br>52,557<br>52,557<br>52,557<br>52,557<br>52,557<br>52,557<br>52,557     | 67,950<br>113,207<br>56,604<br>56,604<br>56,604<br>342,932<br>63,335<br>6,731<br>56,604<br>56,604<br>121,535<br>56,604<br>121,535<br>56,604<br>121,535<br>71,662<br>71,662  | 98,620<br>(8,621)<br>(4,311)<br>(4,311)<br>(4,311)<br>(4,311)<br>(105,813)<br>12,616<br>(4,311)<br>(4,311)<br>(69,242)<br>(4,311)<br>(69,242)<br>(4,311)<br>(64,931)<br>(44,876)<br>(48,005)<br>(48,005) | (8%)<br>(8%)<br>(8%)<br>(8%)<br>(45%)<br>17%<br>(8%)<br>(8%)<br>(8%)<br>(8%)<br>(132%)<br>(8%)<br>(132%)<br>(8%)<br>(79%)<br>(79%)<br>(79%)<br>(203%)       |
| Lasmigona compressa<br>Ligumia recta<br>Reptiles<br>Chelydra serpentina<br>Clemmys insculpta  | 1 habitat<br>1 habitat<br>1 habitat<br>Circ39 = 5, Circ39 = 90, Lakes<br>1 habitat<br>Circ39 = 5, Circ39 = 90, Lakes<br>2 habitats<br>2 habitats<br>Circ39 = 1-4, Wet Prairie<br>Circ39 = 5, Circ39 = 90, Lakes<br>1 habitat<br>Circ39 = 5, Circ39 = 90, Lakes<br>2 habitats<br>Circ39 = 5, Circ39 = 90, Lakes<br>No Similar Presettlement Cover Class<br>1 habitat<br>Jack Pine Barrens and Openings<br>2 habitats  | Grassland           Upland Conifer Forest, Pine           1 habitat           1 habitat           Aquatic           1 habitat           Aquatic           2 habitats           Marsh           Aquatic           1 habitat           Quatic           2 habitats           Marsh           Aquatic           1 habitat           Aquatic           2 habitats           Aquatic           2 rabitats           Aquatic           Grassland           1 habitat           Upland Shrub           2 habitats   | 0<br>166.570<br>104.586<br>52,293<br>52,293<br>52,293<br>52,293<br>52,293<br>23,657<br>52,293<br>52,293<br>52,293<br>52,293<br>52,293<br>52,293<br>52,293<br>52,293<br>52,293<br>52,293<br>52,293<br>52,293<br>52,293<br>52,293<br>52,293<br>52,293<br>52,293<br>52,293<br>52,293<br>52,293<br>52,293<br>52,293<br>52,293<br>52,293<br>52,293<br>52,293<br>52,293<br>52,293<br>52,293<br>52,293<br>52,293<br>52,293<br>52,293<br>52,293<br>52,293<br>52,293<br>52,293<br>52,293<br>52,293<br>52,293<br>52,293<br>52,293<br>52,293<br>52,293<br>52,293<br>52,293<br>52,293<br>52,293<br>52,293<br>52,293<br>52,293<br>52,293<br>52,293<br>52,293<br>52,293<br>52,293<br>52,293<br>52,293<br>52,293<br>52,293<br>52,293<br>52,293<br>52,293<br>52,293<br>52,293<br>52,293<br>52,293<br>52,293<br>52,293<br>52,293<br>52,293<br>52,293<br>52,293<br>52,293<br>52,293<br>52,293<br>52,293<br>52,293<br>52,293<br>52,293<br>52,293<br>52,293<br>52,293<br>52,293<br>52,293<br>52,293<br>52,293<br>52,293<br>52,293<br>52,293<br>52,293<br>52,293<br>52,293<br>52,293<br>52,293<br>52,293<br>52,293<br>52,293<br>52,293<br>52,293<br>52,293<br>52,595<br>52,595<br>52,595<br>52,595<br>52,595<br>52,595<br>52,595<br>52,595<br>52,595<br>52,595<br>52,595<br>52,595<br>52,595<br>52,595<br>52,595<br>52,595<br>52,595<br>52,595<br>52,595<br>52,595<br>52,595<br>52,595<br>52,595<br>52,595<br>52,595<br>52,595<br>52,595<br>52,595<br>52,595<br>52,595<br>52,595<br>52,595<br>52,595<br>52,595<br>52,595<br>52,595<br>52,595<br>52,595<br>52,595<br>52,595<br>52,595<br>52,595<br>52,595<br>52,595<br>52,595<br>52,595<br>52,595<br>52,595<br>52,595<br>52,595<br>52,595<br>52,595<br>52,595<br>52,595<br>52,595<br>52,595<br>52,595<br>52,595<br>52,595<br>52,595<br>52,595<br>52,595<br>52,595<br>52,595<br>52,595<br>52,595<br>52,595<br>52,595<br>52,595<br>52,595<br>52,595<br>52,595<br>52,595<br>52,595<br>52,595<br>52,595<br>52,595<br>52,595<br>52,595<br>52,595<br>52,595<br>52,595<br>52,595<br>52,595<br>52,595<br>52,595<br>52,595<br>52,595<br>52,595<br>52,595<br>52,595<br>52,595<br>52,595<br>52,595<br>52,595<br>52,595<br>52,595<br>52,595<br>52,595<br>52,595<br>52,595<br>52,595<br>52,595<br>52,595<br>52,595<br>52,595<br>52,595<br>52,595<br>52,595<br>52,595<br>52,595<br>52,595<br>52,595<br>52,595<br>52,595<br>52,595<br>52,595<br>52,595<br>52,595<br>52,595<br>52,595<br>52,595<br>52,595<br>52,595<br>52,595<br>52,595<br>52,595<br>52,595<br>52,595<br>52,595<br>52,595<br>52,595<br>52,595<br>52,595<br>52,595<br>52,595<br>52,595<br>52,595<br>52,595<br>52,595<br>52,595<br>52,595<br>52,595<br>52,595<br>52,595<br>52,595<br>5 | 67,950<br>113,207<br>56,604<br>56,604<br>56,604<br>342,932<br>63,335<br>6,731<br>56,604<br>56,604<br>56,604<br>56,604<br>121,535<br>56,604<br>121,535<br>56,604<br>121,535<br>56,604<br>121,535<br>56,604<br>121,535<br>56,604<br>121,535<br>56,604<br>121,535<br>56,604<br>121,535<br>56,604<br>121,535<br>56,604<br>121,535<br>56,604<br>121,535<br>56,604<br>132,935<br>101,459<br>101,459<br>101,459<br>101,459 | 98,620<br>(8,621)<br>(4,311)<br>(4,311)<br>(4,311)<br>(4,311)<br>(105,813)<br>12,616<br>16,926<br>(4,311)<br>(4,311)<br>(4,311)<br>(69,242)<br>(4,311)<br>(44,876)<br>(44,876)                           | (8%)<br>(8%)<br>(8%)<br>(8%)<br>(45%)<br>(45%)<br>72%<br>(8%)<br>(8%)<br>(8%)<br>(132%)<br>(8%)<br>(8%)<br>(79%)<br>(79%)<br>(203%)                         |


Figures











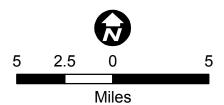
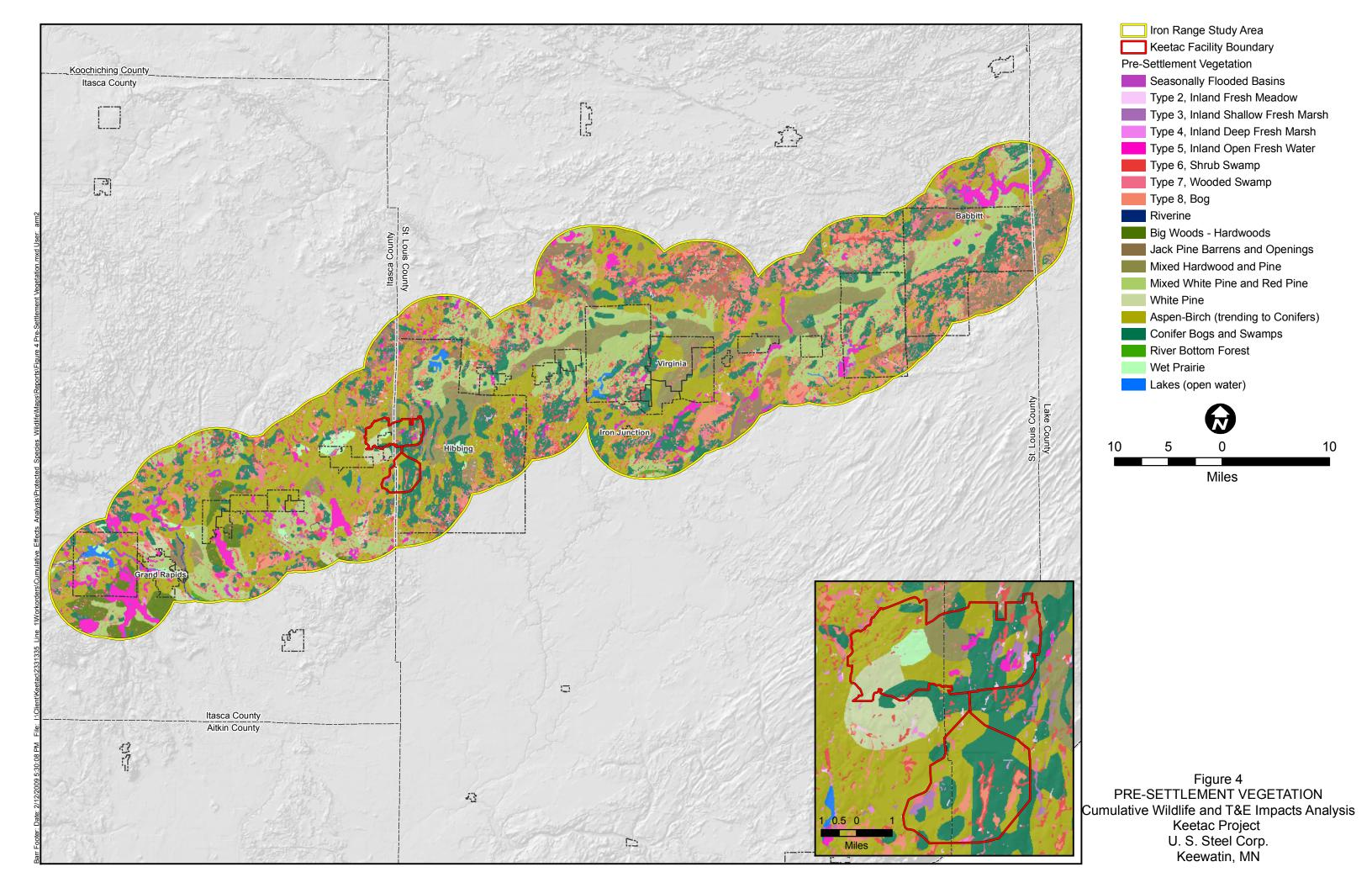

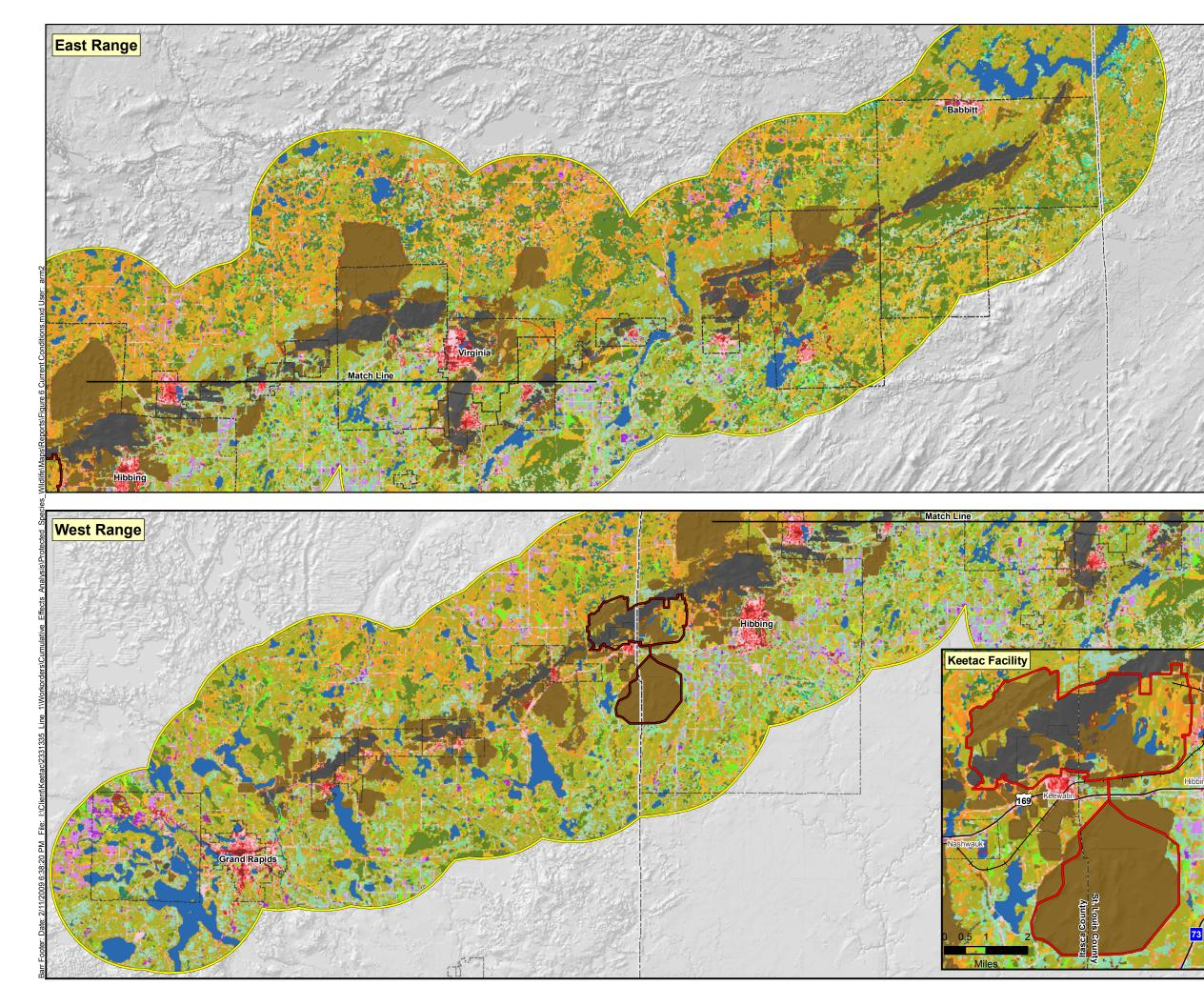


Figure 3 CURRENT MINING FEATURES Cumulative Wildlife and T&E Effects Analysis Keetac Project U. S. Steel Corp. Keewatin, MN





Cumulative Wildlife and T&E Impacts Analysis



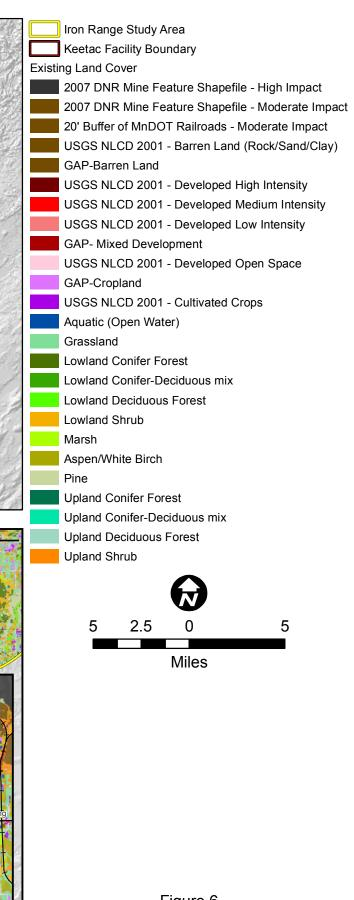

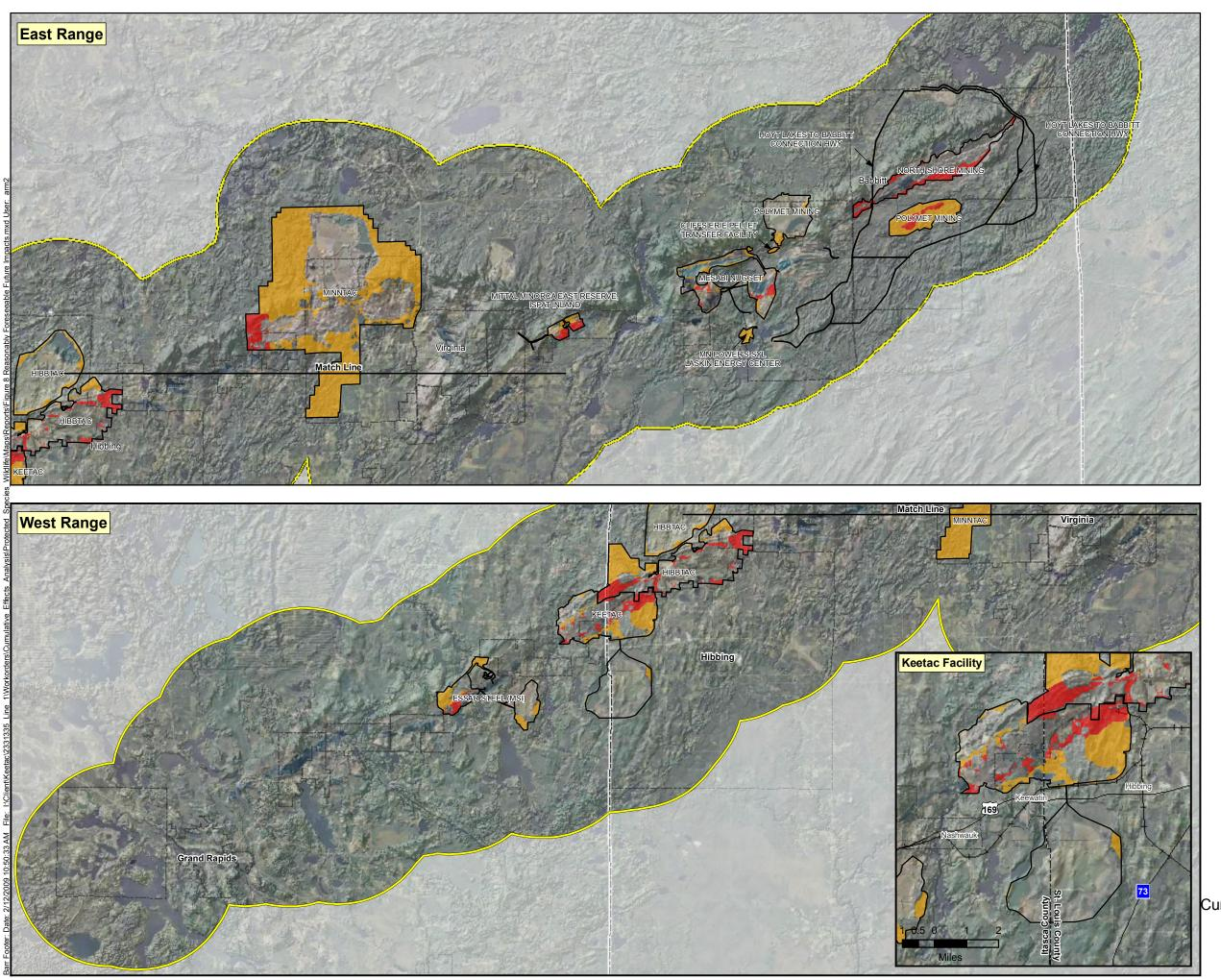


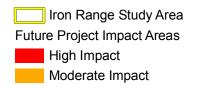
Figure 6 CURRENT CONDITIONS Cumulative Wildlife and T&E Impacts Analysis Keetac Project U. S. Steel Corp. Keewatin, MN



| Iron Range Study Area         |
|-------------------------------|
| Keetac Facility Boundary      |
| Existing Land Cover           |
| Barren Land                   |
| Mixed Development             |
| Cropland                      |
| Aquatic (Open Water)          |
| Grassland                     |
| Lowland Conifer Forest        |
| Lowland Conifer-Deciduous mix |
| Lowland Deciduous Forest      |
| Lowland Shrub                 |
| Marsh                         |
| Aspen/White Birch             |
| Pine                          |
| Upland Conifer Forest         |
| Upland Conifer-Deciduous mix  |
| Upland Deciduous Forest       |
| Upland Shrub                  |
|                               |
|                               |
|                               |
|                               |
| $\mathbf{A}$                  |
|                               |
| 5 2.5 0 5                     |
|                               |
| Miles                         |
|                               |
|                               |
|                               |
|                               |
|                               |
|                               |
|                               |
|                               |
|                               |
|                               |
|                               |
|                               |

Figure 7 REVEGETATION WITHIN MINING FEATURES Cumulative Wildlife and T&E Impacts Analysis Keetac Project U. S. Steel Corp. Keewatin, MN





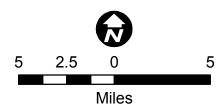
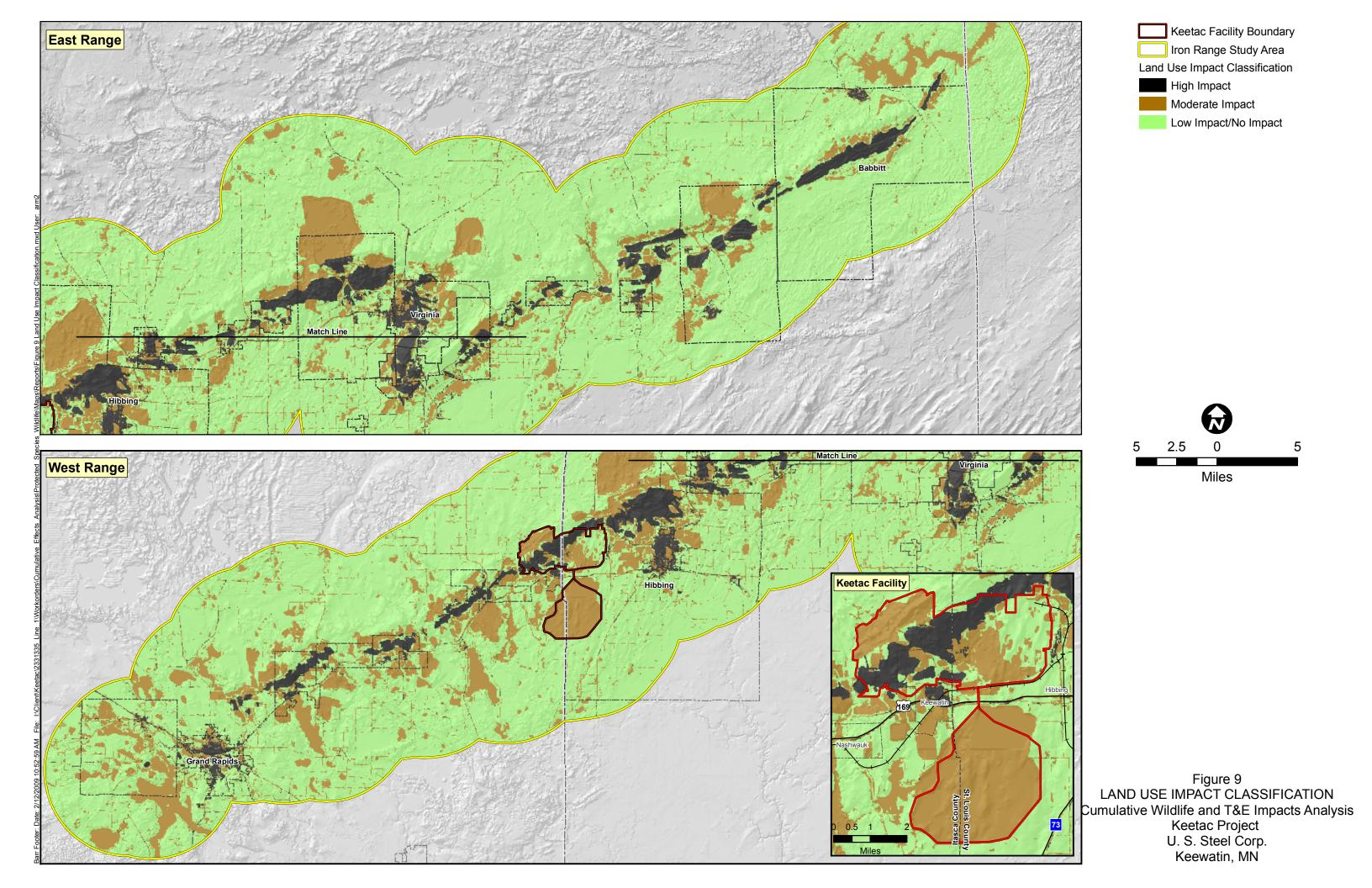


Figure 8 REASONABLY FORESEEABLE FUTURE IMPACTS Cumulative Wildlife and T&E Impacts Analysis Keetac Project U. S. Steel Corp. Keewatin, MN



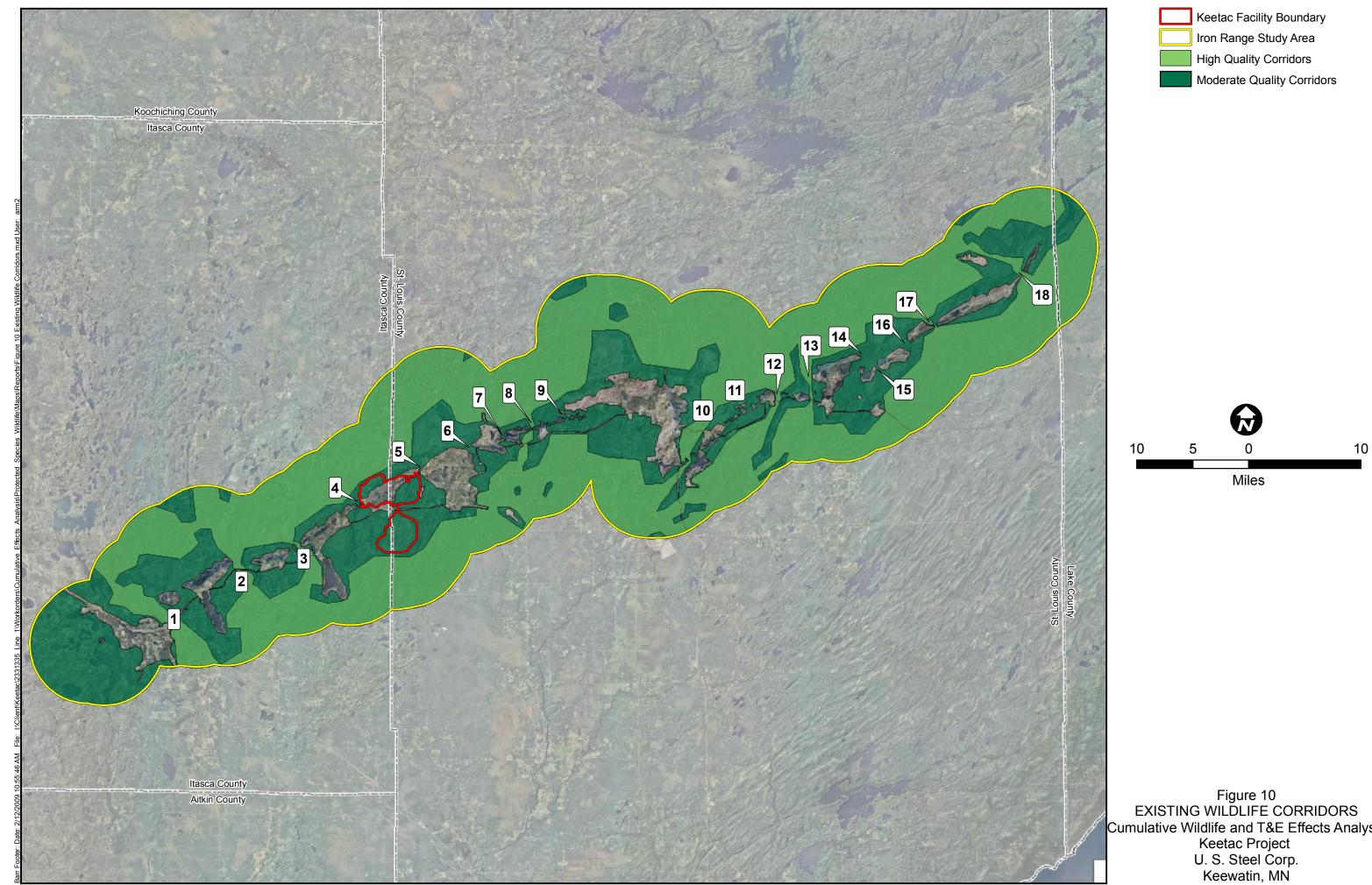
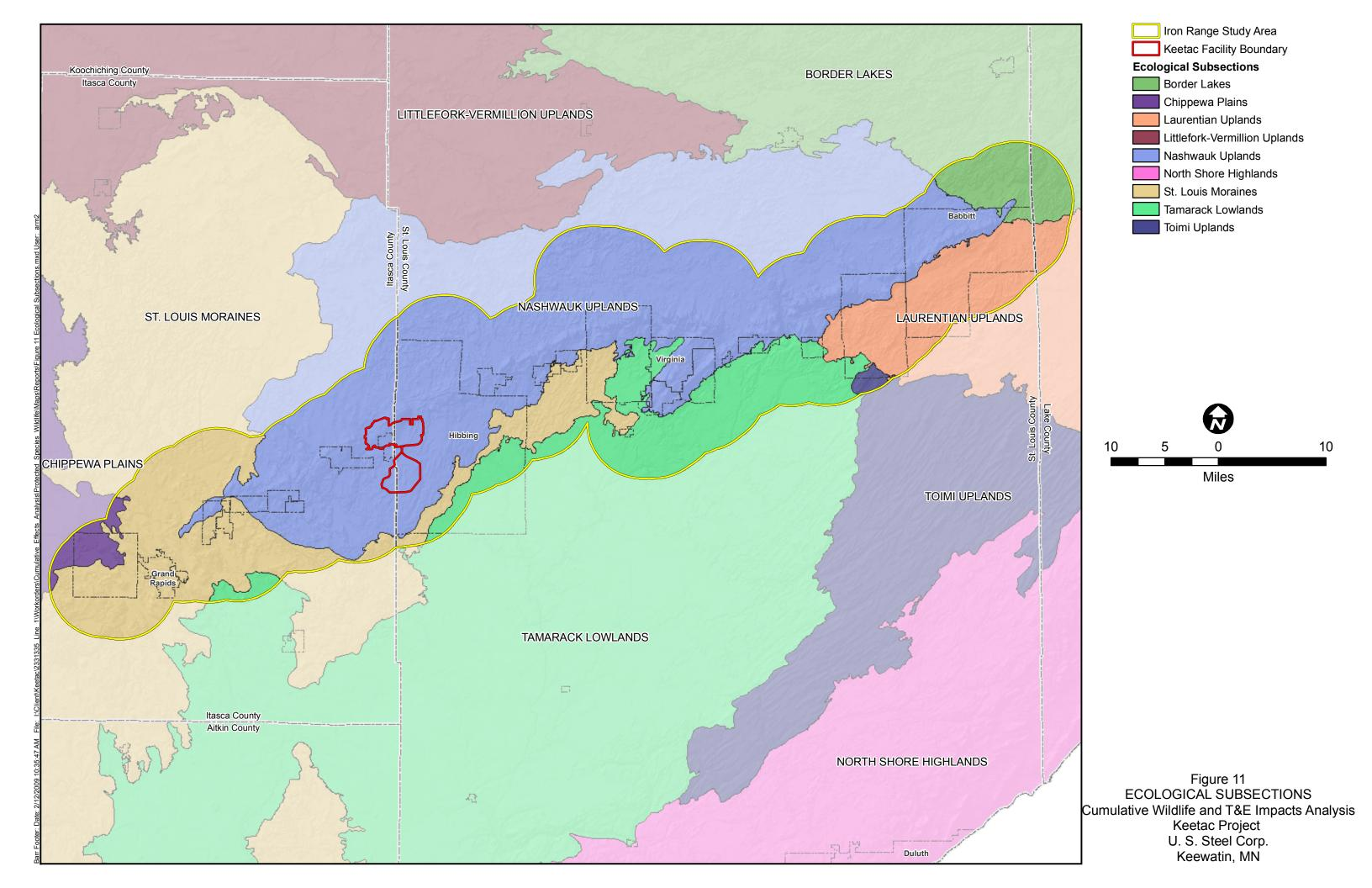
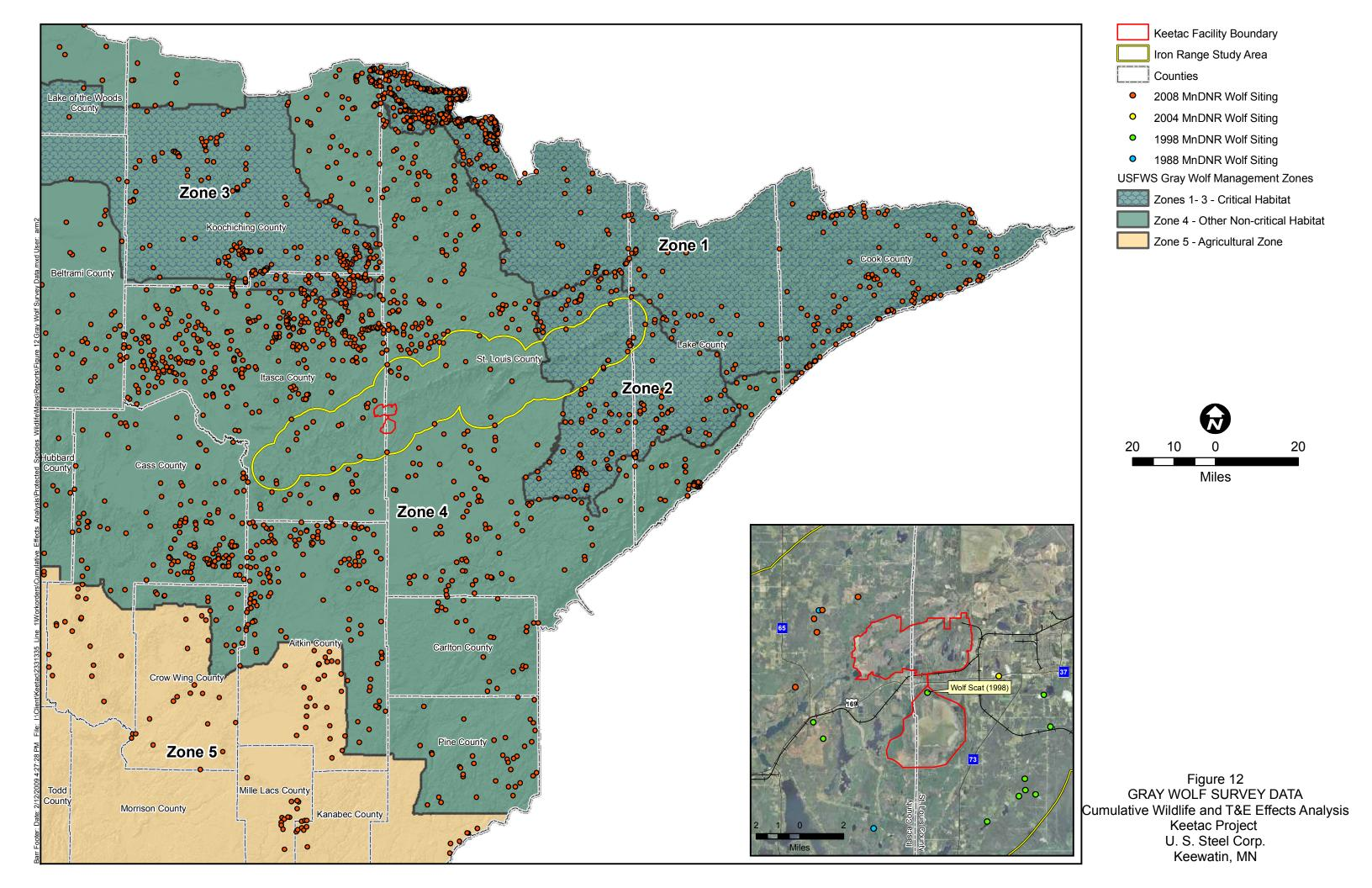
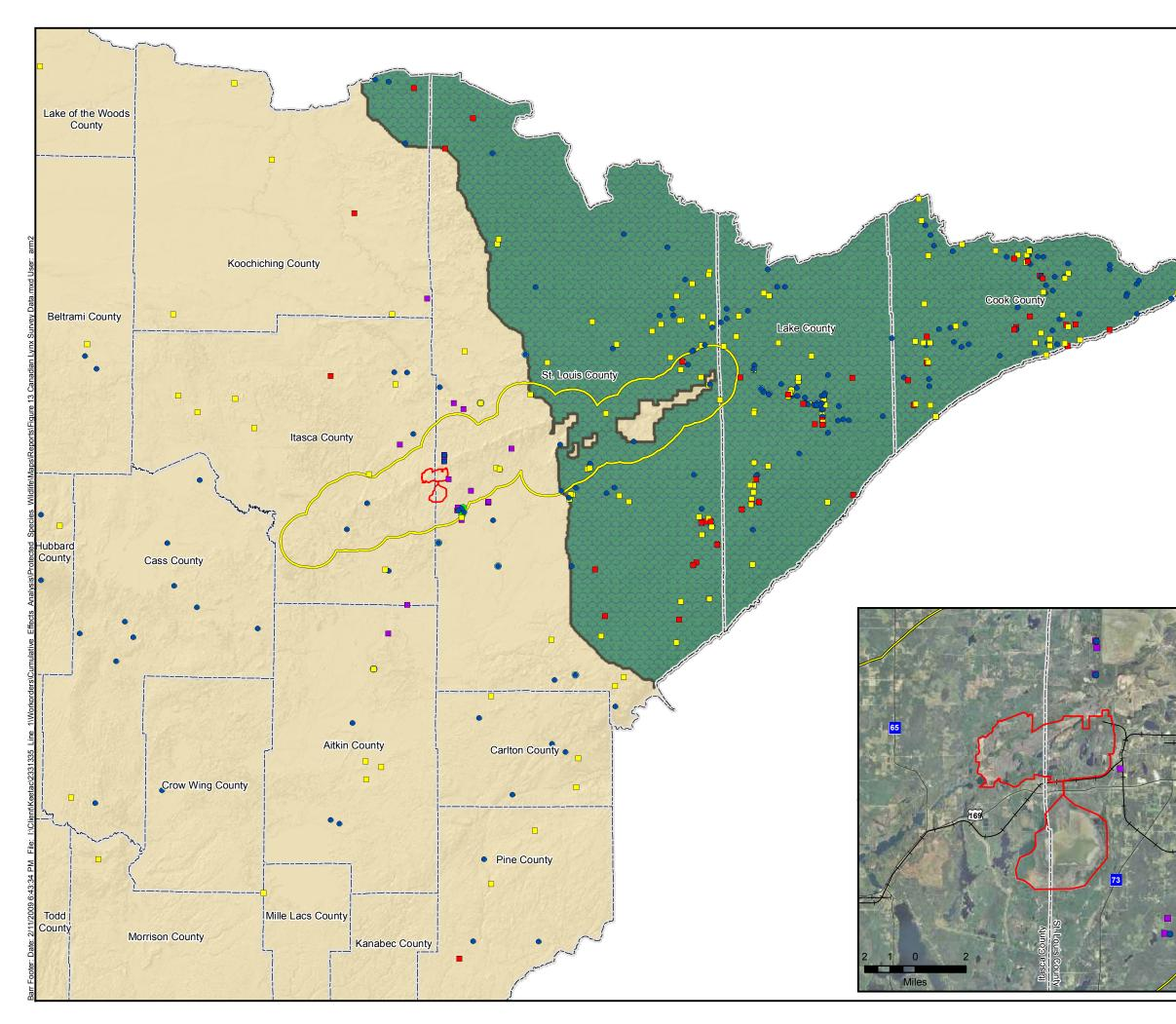


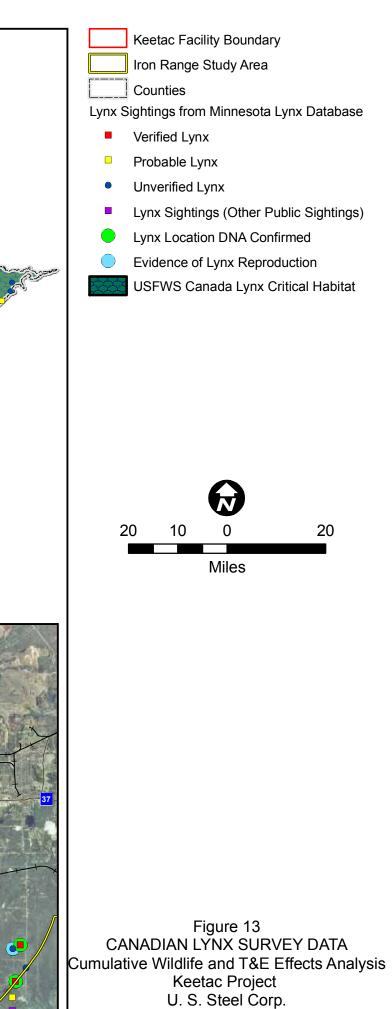


Figure 10 EXISTING WILDLIFE CORRIDORS Cumulative Wildlife and T&E Effects Analysis Keetac Project U. S. Steel Corp. Keewatin, MN

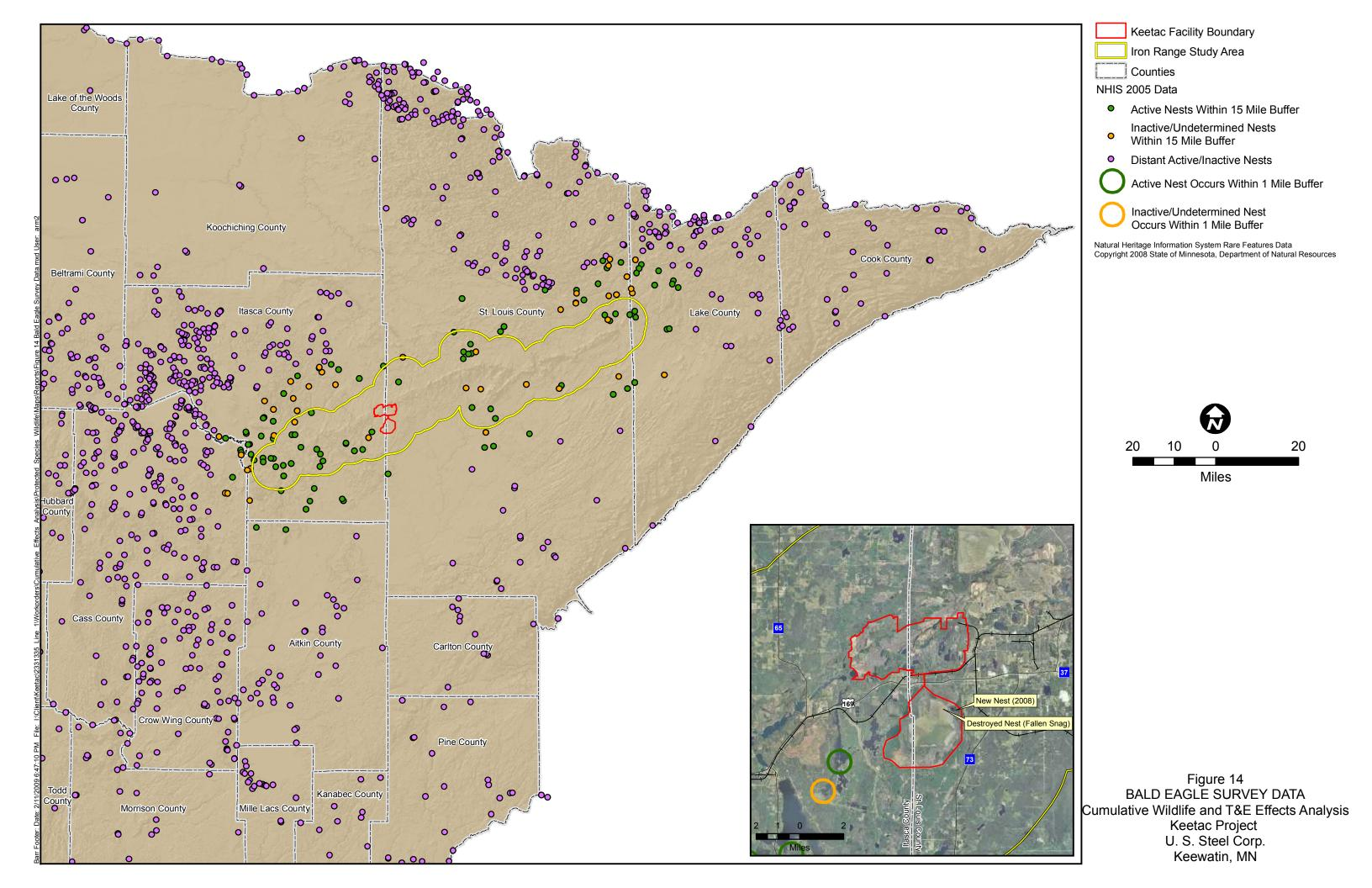


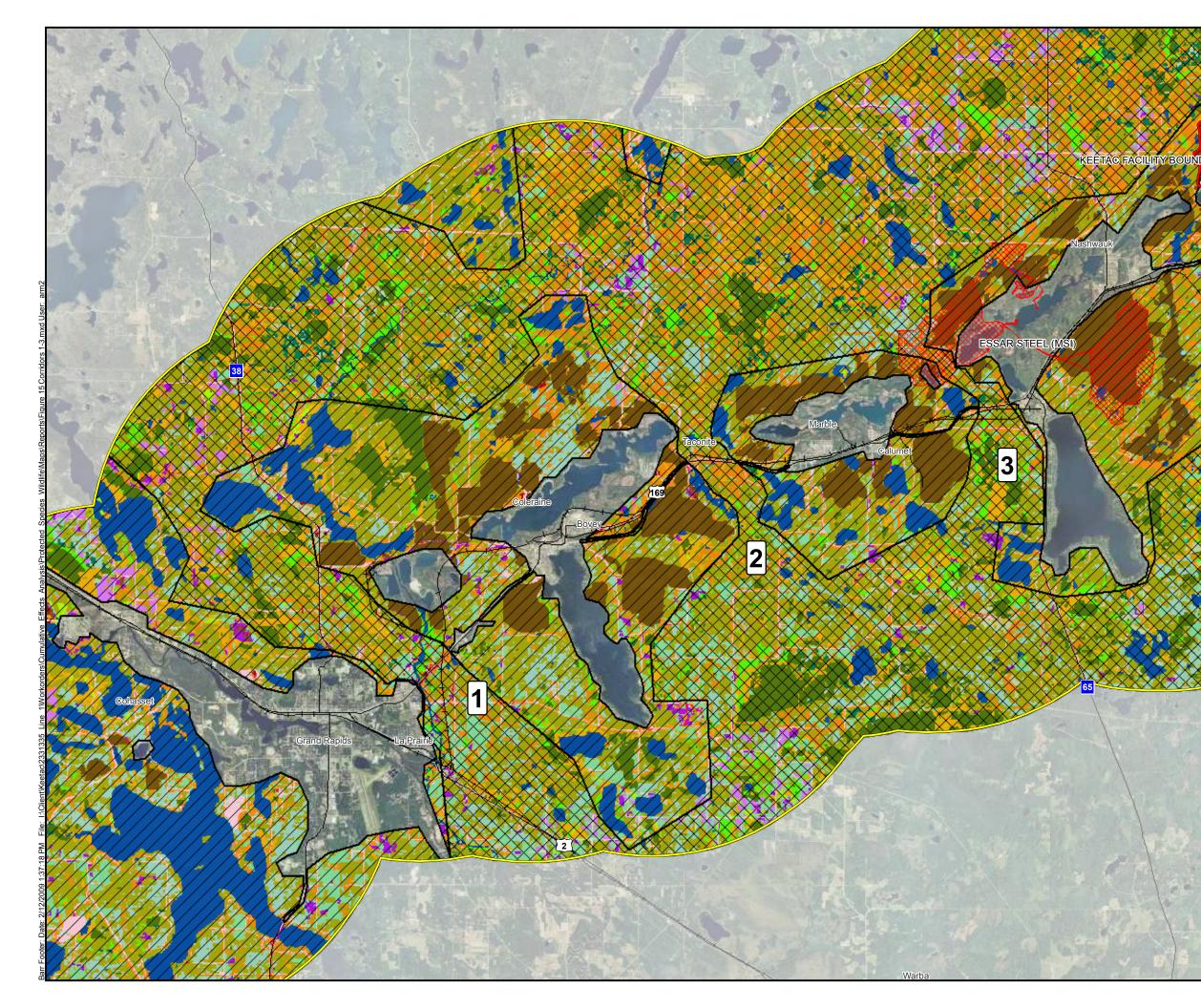






Keewatin, MN





Iron Range Study Area Future Mine Features Existing Wildlife Corridors High Quality Moderate Quality Existing Land Cover 2007 DNR Mine Feature Shapefile - High Impact 2007 DNR Mine Feature Shapefile - Moderate Impact 20' Buffer of MnDOT Railroads - Moderate Impact USGS NLCD 2001 - Barren Land (Rock/Sand/Clay) GAP-Barren Land USGS NLCD 2001 - Developed High Intensity USGS NLCD 2001 - Developed Medium Intensity USGS NLCD 2001 - Developed Low Intensity GAP- Mixed Development USGS NLCD 2001 - Developed Open Space GAP-Cropland USGS NLCD 2001 - Cultivated Crops Aquatic (Open Water) Grassland Lowland Conifer Forest Lowland Conifer-Deciduous mix Lowland Deciduous Forest Lowland Shrub Marsh Aspen/White Birch Pine Upland Conifer Forest Upland Conifer-Deciduous mix Upland Deciduous Forest Upland Shrub

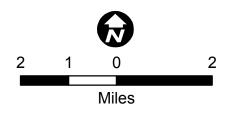


Figure 15 CORRIDORS 1 - 3 Cumulative Wildlife and T&E Effects Analysis Keetac Project U. S. Steel Corp. Keewatin, MN



Iron Range Study Area Future Mine Features Existing Wildlife Corridors High Quality Moderate Quality Existing Land Cover 2007 DNR Mine Feature Shapefile - High Impact 2007 DNR Mine Feature Shapefile - Moderate Impact 20' Buffer of MnDOT Railroads - Moderate Impact USGS NLCD 2001 - Barren Land (Rock/Sand/Clay) GAP-Barren Land USGS NLCD 2001 - Developed High Intensity USGS NLCD 2001 - Developed Medium Intensity USGS NLCD 2001 - Developed Low Intensity GAP- Mixed Development USGS NLCD 2001 - Developed Open Space GAP-Cropland USGS NLCD 2001 - Cultivated Crops Aquatic (Open Water) Grassland Lowland Conifer Forest Lowland Conifer-Deciduous mix Lowland Deciduous Forest Lowland Shrub Marsh Aspen/White Birch Pine Upland Conifer Forest Upland Conifer-Deciduous mix Upland Deciduous Forest Upland Shrub

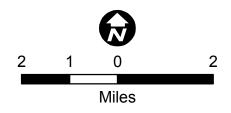
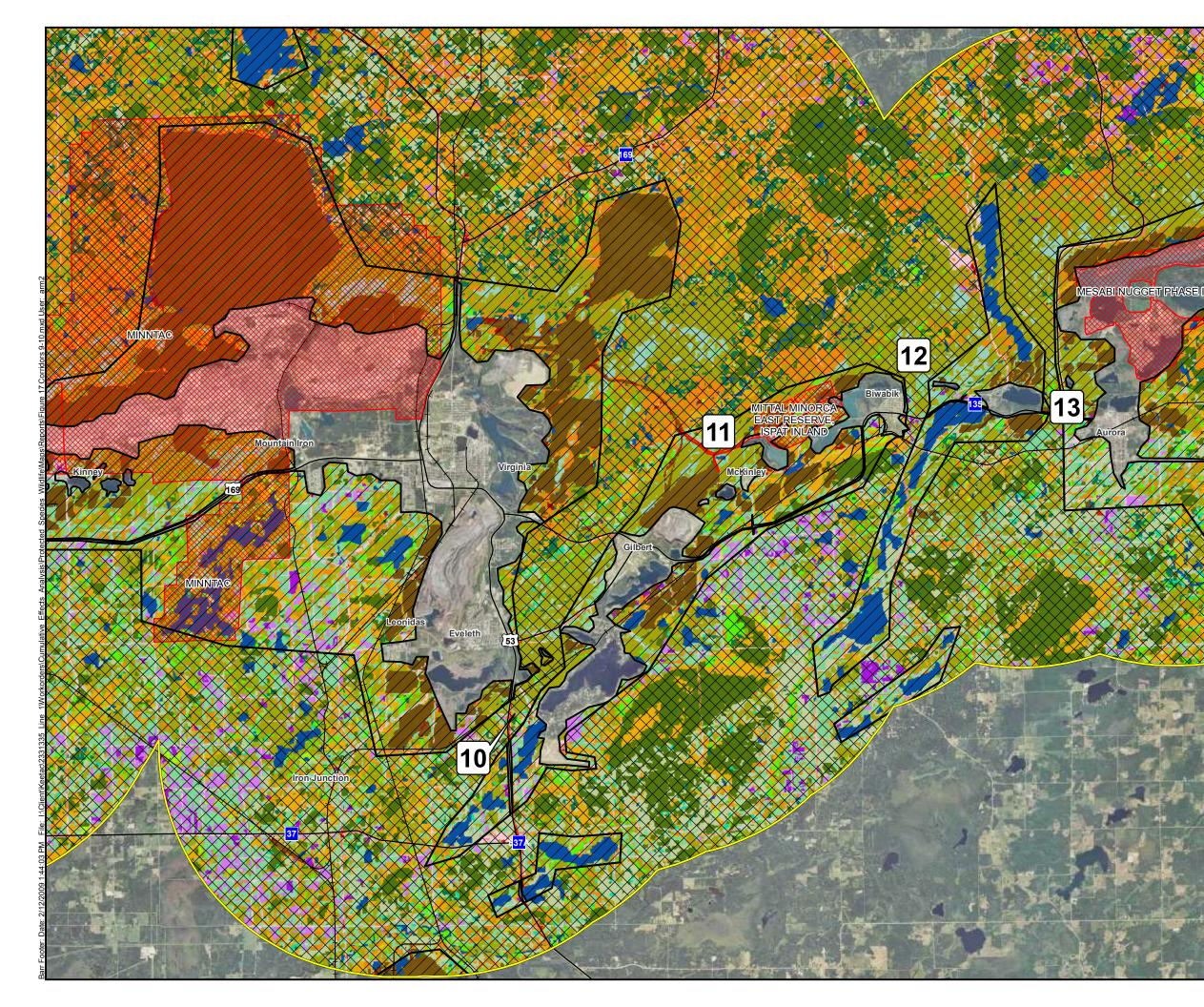


Figure 16 CORRIDORS 4 - 9 Cumulative Wildlife and T&E Effects Analysis Keetac Project U. S. Steel Corp. Keewatin, MN



Iron Range Study Area Future Mine Features Existing Wildlife Corridors High Quality Moderate Quality Existing Land Cover 2007 DNR Mine Feature Shapefile - High Impact 2007 DNR Mine Feature Shapefile - Moderate Impact 20' Buffer of MnDOT Railroads - Moderate Impact USGS NLCD 2001 - Barren Land (Rock/Sand/Clay) GAP-Barren Land USGS NLCD 2001 - Developed High Intensity USGS NLCD 2001 - Developed Medium Intensity USGS NLCD 2001 - Developed Low Intensity GAP- Mixed Development USGS NLCD 2001 - Developed Open Space GAP-Cropland USGS NLCD 2001 - Cultivated Crops Aquatic (Open Water) Grassland Lowland Conifer Forest Lowland Conifer-Deciduous mix Lowland Deciduous Forest Lowland Shrub Marsh Aspen/White Birch Pine Upland Conifer Forest Upland Conifer-Deciduous mix Upland Deciduous Forest Upland Shrub

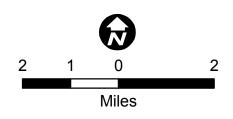
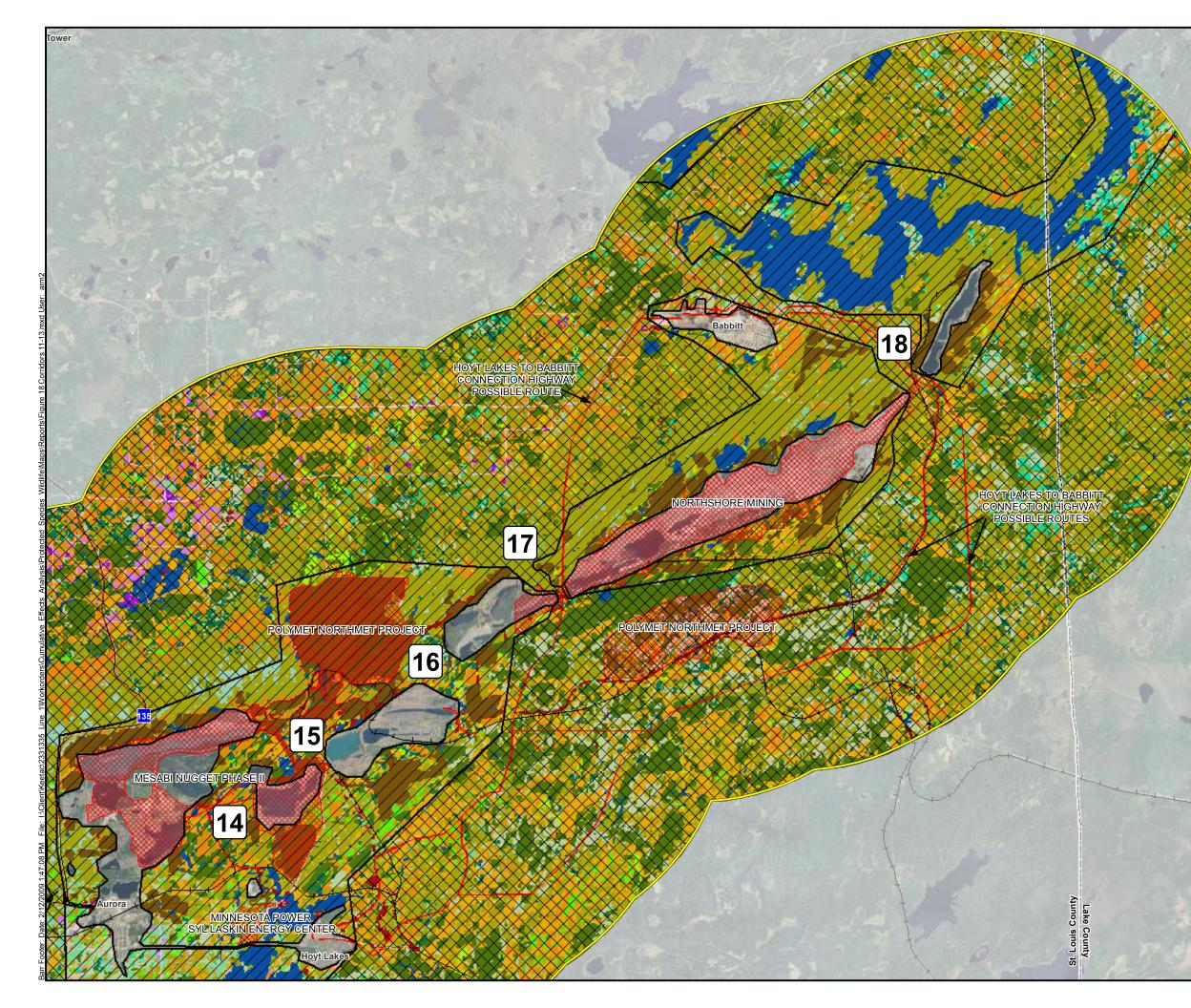


Figure 17 CORRIDORS 10 - 13 Cumulative Wildlife and T&E Effects Analysis Keetac Project U. S. Steel Corp. Keewatin, MN



Iron Range Study Area Future Project Boundaries Existing Wildlife Corridors High Quality Moderate Quality Existing Land Cover 2007 DNR Mine Feature Shapefile - High Impact 2007 DNR Mine Feature Shapefile - Moderate Impact 20' Buffer of MnDOT Railroads - Moderate Impact USGS NLCD 2001 - Barren Land (Rock/Sand/Clay) GAP-Barren Land USGS NLCD 2001 - Developed High Intensity USGS NLCD 2001 - Developed Medium Intensity USGS NLCD 2001 - Developed Low Intensity GAP- Mixed Development USGS NLCD 2001 - Developed Open Space GAP-Cropland USGS NLCD 2001 - Cultivated Crops Aquatic (Open Water) Grassland Lowland Conifer Forest Lowland Conifer-Deciduous mix Lowland Deciduous Forest Lowland Shrub Marsh Aspen/White Birch Pine Upland Conifer Forest Upland Conifer-Deciduous mix Upland Deciduous Forest Upland Shrub

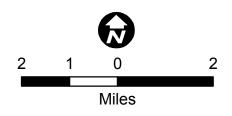


Figure 18 CORRIDORS 14 - 18 Cumulative Wildlife and T&E Effects Analysis Keetac Project U. S. Steel Corp. Keewatin, MN

